# NACIMIENTO PROJECT COMMISSION MEMBERS: CITY OF PASO ROBLES, TEMPLETON CSD, ATASCADERO MWC, CITY OF SAN LUIS OBISPO, SLO COUNTY FLOOD CONTROL & WATER CONSERVATION DISTRICT



# Notice of Regular Meeting NACIMIENTO PROJECT COMMISSION

SAN LUIS OBISPO COUNTY FLOOD CONTROL AND WATER CONSERVATION DISTRICT THURS., MAY 27, 2021 – 4:00 PM

Phone line: +1 (646) 749-3122 Access Code: 565-881-053

Webinar: <a href="https://global.gotomeeting.com/join/565881053">https://global.gotomeeting.com/join/565881053</a>
Public comments can be submitted to: <a href="https://www.wtb.submitted.com/youngeo.slo.ca.us">wtbomson@co.slo.ca.us</a>

For more information: <a href="https://www.slocounty.ca.gov/Departments/Public-Works/Forms-Documents/Committees-Programs/Nacimiento-Project-Commission.aspx">https://www.slocounty.ca.gov/Departments/Public-Works/Forms-Documents/Committees-Programs/Nacimiento-Project-Commission.aspx</a>

Chair: Grigger Jones; Vice-Chair: Andy Pease

#### **AGENDA**

- I. CALL TO ORDER (Roll Call, Quorum Count & Flag Salute)
- II. **PUBLIC COMMENT** \*Non-agenda items within Commission jurisdiction; subject to three-minute limit each.
- III. MEETING MINUTES (Recommend Approval)
  - A. Naci Commission, April 22, 2021

#### IV. **COMMISSION INFORMATIONAL ITEMS** (No Action Required): None

- A. Utilities Division Manager's Report
- B. Third Quarter Operations Budget Report FY 2020-21
- C. Report on Board Action Concerning Shandon-San Juan WD's Water Right Applications
- V. **PRESENTATIONS** (No Action Required): None
- VI. COMMISSION ACTION ITEMS (No Subsequent Action by BOS Required): None
- VII. COMMISSION ACTION ITEMS (Action Subsequently Required by BOS): None
- VIII. FUTURE AGENDA ITEMS DESIRED BY COMMISSION

Next Commission Meeting: Aug 26, 2021

#### **ATTACHMENTS**

- 1. Naci Commission Minutes April 22, 2021
- 2. Item IV.A Staff Report
- 3. Item IV.B Staff Report
- 4. Item IV.C Staff Report

**CONTACT:** All Americans with Disabilities Act (ADA) accommodations shall be promptly reviewed and resolved.

Persons who require accommodations for any audio, visual or other disability in order to review an agenda, or to participate in the meeting per the ADA, are encouraged to request such accommodation 48 hours in advance of the meeting from Wes Thomson at (805) 781-5252.





# NACIMIENTO PROJECT COMMISSION MEETING MINUTES

April 22, 2021

QUORUM: **YES** (5/5 Seats & Voting Share > 51%)

COMMISSIONERS PRESENT (Voting Share %)
Atascadero MWC (17%): Grigger Jones (Chair)
City of SLO (28%): Andy Pease (Vice Chair)

District (20%): John Peschong Paso Robles (33%): John Hamon Templeton CSD (2%): Wayne Petersen

CLERK (District): Mark Chiaramonte

-----

#### 1. CALL TO ORDER

The special quarterly meeting of the Nacimiento Project Commission was held on Thursday, April 22, 2021, at 4:00 P.M., with Grigger Jones in the Chair, and Mark Chiaramonte present as the Clerk. Present: Hamon, Petersen, Jones, Pease, and Peschong. Quorum established.

2. PUBLIC COMMENT: None.

#### 3. REVIEW OF PREVIOUS MEETING MINUTES

Minutes from February 2021 meeting were presented and approved without changes. *Motion for approval: J. Peschong; Seconded: W. Petersen; All approved.* 

- 4. COMMISSION INFORMATIONAL ITEMS: None.
- 5. PRESENTATIONS (NO ACTION REQUIRED): None.
- 6. COMMISSION ACTION ITEMS (NO SUBSEQUENT ACTION BY BOS REQUIRED): None.
- 7. COMMISSION ACTION ITEMS (ACTION SUBSEQUENTLY REQUIRED BY BOS):

FY 2021-22 Operating Fund Proposed Budget

L. O'Neil presented the proposed operating fund budget for FY 2021-22, and the Commission voted unanimously to endorse/approve the final proposed budget as presented.

Motion for approval: J. Hamon; Seconded: A. Pease; All approved.

#### 8. FUTURE AGENDA ITEMS DESIRED BY COMMISSION:

J. Hamon requested an informational report on the recent action by Shandon-San Juan Water District to file water right applications for Nacimiento and Salinas water. J, Peschong said he would report back on Board action planned for May 4, 2021.

The meeting was adjourned by Jones at 4:17 P.M. Wes Thomson, Secretary

#### **ATTACHMENT 2 - NACI COMMISSION**



SAN LUIS OBISPO COUNTY FLOOD CONTROL & WATER CONSERVATION DISTRICT NACIMIENTO WATER PROJECT

TO: Naci Technical Support Group

FROM: Nola Engelskirger, Chris Summers

Jon Uder, Wes Thomson

DATE: May 13, 2021

**SUBJECT:** NWP Projects - Monthly Update

#### **Capital Outlay (CIP) Project Updates**

#### **Isolation Valve Install**

- Power supply and control panel installation for the 36" butterfly valve & actuator at Wellsona completed; HMI integration of the valve/actuator controls is estimated to be done within the next 2-3 months to complete the overall project.

#### Non-Routine Maintenance (NRM) Project Updates

#### SCADA Server Upgrade

- The last of the "new server troubleshooting" and changes to HMI were made successfully; Pump Station HMI computer upgrades completed. Staff anticipates fully removing the old servers alongside the implementation of the Wellsona HMI integration.

#### **Upcoming Projects:**

#### Santa Margarita Creek Bridge Pipeline Relocation (No Change)

- Pipeline relocation onto vehicular bridge crossing Santa Margarita Creek as part of bridge widening and replacement project by the County. PS&E in progress.
- Due to federal grant funding shortfalls, construction of the El Camino Real bridge replacement project (vehicular bridge) is being delayed a year to 2023. Costs likely to bridge FY 22/23 to FY 23/24 budgets.

#### **Completed Projects**

#### North Salinas River Crossing Repair

- The slip line was pressure tested under full head conditions, held pressure for 3 days, and determined to be successful. East and west connections were backfilled, and all field construction activity completed as of April 29.

#### Air Vacs Repairs and Prevention

- Repairs to the air vacs identified as higher risk/critical completed as of May 7.

#### **O&M Updates - Workplan Focus Areas, April 2021**

- Exercised valves.
- Replaced actuator on T11 isolation valve.
- Rechecked soil to pipe potential on "hot spots."
- Completed air vac reinforcement project.

#### **Upcoming Budget Review -- NWP FY 2021-22 Operating Fund Budget**

- 4/22 Commission endorsed/approved the Proposed FY2021-22 budget.
- June 2021 Final review/approval at the County Board annual budget hearings.

#### **ATTACHMENT 3 - NACI COMMISSION**



SAN LUIS OBISPO COUNTY FLOOD CONTROL & WATER CONSERVATION DISTRICT NACIMIENTO WATER PROJECT

TO: Nacimiento Project Commission

FROM: Katie Franco, Finance Division

VIA: Mark Chiaramonte, Utilities Division Manager

DATE: May 27, 2021

SUBJECT: Agenda Item IV.B - FY 2020-21 Third Quarter Operations Budget Update

Figures summarizing the Fiscal Year 2020-21 Third Quarterly Operating Fund Budget are provided for your information. With 75% of the year elapsed, total expenditures and purchase order commitments are at 41.7% of budget. This includes Non-Routine projects and Capital Outlay projects that fluctuate during the fiscal year.

More notably, annual Routine Operations and Maintenance efforts are at 36.2% of the budget (highlighted.) Much of the savings variance in this category is because payments to the Monterey County Water Resources Agency associated with the master water contract (budgeted at \$414,809) are not made until later in the fiscal year.

FY20	20-21 Nacimiento Operating Fu	nd			
			Expenses &	Expenses and	
			Purchase	Purchase Orders	Balance
		<u>Budget</u>	<u>Orders</u>	as a % of Budget	<u>Available</u>
	Routine O&M	4,204,272	1,520,429	36.2%	2,683,843
	Non Routine O&M Projects	4,955,533	1,953,823	39.4%	3,001,710
	Capital Outlay Projects	790,897	677,076	85.6%	113,821
	Total	9,950,702	4,151,329	41.7%	5,799,373
[a]	Variable Energy	2,483,456	1,157,028	46.6%	1,326,428

[a] PG&E invoices for Variable Energy usage. Costs are billed to participants based upon actual usage and are not included in Participants' Installment Billings or Final Billings.

If you have any questions, please feel free to contact me at (805) 781-5250 or via e-mail at <a href="mailto:kfranco@co.slo.ca.us">kfranco@co.slo.ca.us</a>. Staff will be available to answer specific questions at the meeting.

# Nacimiento Water Operating Fund Budget Status Report FY 2020-21

	FY 2020-21										
Α	В	С	D	Е	F	G	1	J	K	L	M
carry			Budget	Quarter 1	Quarter 2	Quarter 3	Total	Purchase	Total Expenses	Exps & POs	Available
fwd		WBS Element	FY 2020-21	July-Sep	Oct-Dec	Jan-March	Expenses	Orders (POs)	and POs	% of Budget	Budget
1	Routine Operation and Maintenance										
2	MASTER WATER CONTRACT	300420.01.03	\$ 414,809	\$ -		¢ _	\$ -		_	0.0%	\$ 414,809
3	WATER CONTRACT WATER CONTRACT	300420.01.03		φ - -		φ - -	φ - -		-	0.0%	<b>Φ</b> 414,009
3	WATER CONSERVATION MANAGEMENT			-		-	-		-	0.0%	-
		300420.05 &									
		300420.06/.06.01.03/.06.02									
4	WATER QUALITY SUPPORT/ANALYSIS	/.06.03/.06.04	212,925	22,011	36,707	50,208	108,926	-	108,926	51.2%	103,999
5	REGULATORY AGENCY/DPH	300420.02	9,338	-	-	9,806	9,806		9,806	105.0%	(468)
		300420.06.01.01/.06.01.02 /									
6	INVASIVE SPECIES/QUAGGA MUSSEL	.09.02	109,189	10,717	9,948	14,698	35,363		35,363	32.4%	73,826
7	ENVIRONMENTAL MITIGATION	300420.09/09.01	67,680	1,378	11,826	4,714	17,918		17,918	26.5%	49.762
•		000 120.00/00.01	01,000	1,010	11,020	1,1 1 1	17,010		11,010	20.070	10,102
8	UTILITIES OPERATIONS AND OFFICE ENGINEERING	300420.07	190,714	47,730	98,008	78,290	224,028	2,239	226,267	118.6%	(35,553)
9	LAKESIDE CONTRACTS	300420.01.05	13,950	966	6,277	2,119	9,362	1	9,362	67.1%	4,588
10	WATER RIGHTS	300420.01.04	108,410	2,712	3,809	39,220	45,741	1	45,742	42.2%	62,668
	GENERAL-ACCOUNTING	300420.01	226,056	21,038	34,695	26,103	81,836	<del>                                     </del>	81,836	36.2%	144,220
11					·			1	,		
12	COUNTY WIDE OVERHEAD	300420.01.01	70,000	28,504	28,504	28,504	85,512	1	85,512	122.2%	(15,512)
13	CONTRIBUTION TO ISF/NEW EQUIP	300420.01.02	74,755	-	-	-	-	<u> </u>	-	0.0%	74,755
14	GENERAL UNITS	300420.10	235,720	18,788	62,476	10,731	91,995	9	92,005	39.0%	143,715
15	UNIT A	300420.10.A	226,938	88,680	43,516	42,063	174,259	1,507	175,766	77.5%	51,172
16	UNIT A1	300420.10.A1	51,087	3,387	19,047	7,600	30,034	73		58.9%	20,980
	VIII. 1.1	0001201101111	0.,001	5,551	.0,0	.,000	00,001		00,.01	00.070	=======================================
17	UNIT B	300420.10.B	171,521	40,470	112,763	37,285	190,518	1,193	191,711	111.8%	(20,190)
								1,193	,		· · · · · · · · · · · · · · · · · · ·
18	UNIT C	300420.10.C	30,267	262	959	3,339	4,560		4,560	15.1%	25,707
19	UNIT C1	300420.10.C1	33,209	6,664	7,214	9,669	23,547	-	23,547	70.9%	9,662
20	UNIT D	300420.10.D	19,697	3,322	1,903	4,172	9,397		9,397	47.7%	10,300
21	UNIT E	300420.10.E	18,774	2,490	1,876	3,818	8,184		8,184	43.6%	10,590
22	UNIT F	300420.10.F	18,843	675	13,707	1,613	15,995		15,995	84.9%	2,848
23	UNIT F1	300420.10.F1	17,480	1,767	6,157	3,621	11,545		11,545	66.0%	5,935
24	UNIT F2	300420.10.F2	137,360	36,698	23,738	17,232	77,668	900		57.2%	58,792
25	UNIT G	300420.10.G	25,713	5,560	4,672	5,682	15,914	300	15,914	61.9%	9,799
26	UNIT G1	300420.10.G1	26,684	779	2,543	5,381	8,703		8,703	32.6%	17,981
27	UNIT G2	300420.10.G2	17,845	1,012	633	4,390	6,035	140	-, -	34.6%	11,670
28	UNIT H	300420.10.H	3,110	-	378	868	1,246		1,246	40.1%	1,864
29	UNIT H1	300420.10.H1	26,771	21,222	2,495	10,811	34,528		34,528	129.0%	(7,757)
30	UNIT T-2	300420.10.T2	42,717	7,922	1,998	794	10,714		10,714	25.1%	32,003
31	UNIT T-4	300420.10.T4	12,181	1,817	1,207	1,255	4,279		4,279	35.1%	7,902
32	UNIT T-6	300420.10.T6	12,493	1,773	1,892	2,069	5,734		5,734	45.9%	6,759
33	UNIT T-9	300420.10.T9	9,391	1,168	119	478	1,765	<del> </del>	1,765	18.8%	7,626
34	UNIT T-11/11A	300420.10.T11/T11A	29,348	2,073	3,430	1,984	7,487		7,487	25.5%	21,861
3 <del>4</del> 35	UNIT T-11B	300420.10.111/111A			3,430			+		0.0%	21,001
	REIMBURSABLE BILLINGS		-	1 247	0.070	1 000	4 200	1	- 4 200		/4 000
36	REIMBURSABLE BILLINGS	300420.11	-	1,247	2,073	1,069	4,389		4,389	0.0%	(4,389)
37	REIMB BILLINGS: EMERGENCY WTR LINE BREAK MAY 2018	300420.11.20 / 40163744				1,149	1,149		1,149	0.0%	(1,149)
	NACI WATER SALE PROGRAM	300420.112	17,689		12,954	1,143	12,954	92 404	96,355	544.7%	(78,666)
( )						-		83,401			
39 (*)	SAN ANTONIO SPILLWAY REHAB	(*) 300420.13	100,000	2.215	1,084	61.66	1,084	-	1,084	1.1%	98,916
40 (*)	LEGAL	300420.10.A1.01 & .02	1,421,608	9,912	24,555	24,326	58,793	-	58,793	4.1%	1,362,815
41	SUBTOTAL: ROUTINE OPERATIONS AND MAINTENANCE		\$ 4,204,272	\$ 392,744	\$ 583,163	\$ 455,060	\$ 1,430,967	\$ 89,463	\$ 1,520,429	36.2%	\$ 2,683,843
71	TOURS TOURS OF ENAMED IN A STATE OF THE STAT		¥ 7,207,212	¥ 532,174	<del>+</del> 000,100	+ +55,000	7,700,907	₩ 03,403	7 1,020,723	30.2 /0	¥ 2,000,040
40	N 2 (1 00)										
42	Non-Routine O&M										
	MISC. FIBER OPTIC REPAIR (rebudget annually) (\$6500 MISC FIBER)										
43	and (\$100K MISC PROJECTS)	(*) 300420.08.TBD	\$ 106,500		\$ 299		\$ 299	<u></u>	299	0.3%	\$ 106,201
44	INTERLAKE TUNNEL PLANG (place holder)	(*) 300420.08.02	-				-		-	0.0%	-
45 (*)	NORTH SALINAS RIVER CROSSING REPAIR (MAINT: TYPE 3)	300641	3,315,631	103,554	340,338	841,891	1,285,783	594,730	1,880,513	56.7%	1,435,118
45 (*)	5 YR INTAKE INSPECTION (EVERY 5 YRS. 2022/23)	(*) 300420.08.03	-	130,001	2 /0,000	2 / 1,00 1	-	13.,.00	-	0.0%	- 1,100,110
46 (*)	5 YR PIPELINE CLOSE INTERVAL SURVEY (EVERY 5 YRS) (CLSD)	(*) 300420.08.04						+	_	0.0%	-
- ( )	SANTA MARG CRK BRIDGE PIPE RELOCATION		074.040		47.004		17.004	7045			
47 (*)	DANTA MIAKU CKN DRIDGE PIPE KELUCATION	(*) 300420.08.05	874,812		17,964		17,964	7,045	25,009	2.9%	849,804

c	carry			Budget	Quarter 1	Quarter 2	Quarter 3	Total	Purchase	Total Expenses	Exps & POs	Available
1	fwd		WBS Element	FY 2020-21	July-Sep	Oct-Dec	Jan-March	Expenses	Orders (POs)	and POs	% of Budget	Budget
48	(*)	INTAKE PUMP SYSTEM IMPROVEMENTS (5 SYSTEMS)	(*) 300420.08.12	37,968				-		-	0.0%	37,968
49	(*)	SYPS RANCH ROAD & GATE REPAIR	(*) 300420.08.13	-		6,525		6,525		6,525	0.0%	(6,525)
49	(*)	INTAKE PS: SLOPE REPAIR AND DRAINAGE WORK (S/B CLSD Q1 20/21)	(*) 300420.08.14	43,534	1,752	4,426	465	6,643		6,643	15.3%	36,891
50	(*)	POWER MONITORING AT INTAKE	(*) 300420.08.15	30,000	478	5,484		5,962		5,962	19.9%	24,038
51	(*)	SCADA EFFORTS AT BOOSTER STN PROJECT	(*) 300420.08.16	324,163	4,592	4,146	3,421	12,159		12,159	3.8%	312,004
52	(*)	SCADA EFFORTS AT BOOSTER STN O&M (REBUDGETED ANNUALLY)	(*) 300420.08.16	102,401				-		-	0.0%	102,401
52	(*)	SYPS EFFICIENCY ALTERNATIVES (CXL)	(*) 300420.08.19	-				-		-	0.0%	-
53	(*)	GENERATOR PAD AT BOOSTER STN INSTALL (33%)	(*) 300420.08.22	- 1				-		-	0.0%	-
54	(*)	AIR VACS REPAIRS AND PREVENTION	(*) 300420.08.23	88,025			759	759		759	0.9%	87,266
55	(*)	RAISE VALVES ON ROCKY CANYON RD	(*) 300420.08.26	25,000			15,955	15,955		15,955	63.8%	9,045
56	(*)	MATERIALS STORAGE CORRAL	(*) 300420.08.TBD	7,500				-		-	0.0%	7,500
	İ											
57		SUBTOTAL: NON ROUTINE OPERATION & MAINTENANCE - (NON-CAPITAL ACC	OUNTS)	\$ 4,955,533	\$ 110,376	\$ 379,182	\$ 862,491	\$ 1,352,049	\$ 601,774	\$ 1,953,823	39.4%	\$ 3,001,710
58		Capital Outlay										
59		ISOLATION VALVES INSTALL (AUC: TYPE 1)	300580	\$ 731,510	\$ 29,853		\$ 42,226	\$ 183,828	456,748	640,576	87.6%	\$ 90,934
60	` '	SHED AT SYPS (AUC: TYPE 1)	300581	42,460	1,615	34,537	348	36,500	-	36,500	86.0%	5,960
61	(*)	NACI RVR XING ULTIMATE CAPACITY (AUC: TYPE 1)	300561	16,927				-		-	0.0%	16,927
	ľ											
62		SUBTOTAL: CAPITAL OUTLAY (CAPITAL ACCOUNTS)		\$ 790,897	\$ 31,468	\$ 146,286	\$ 42,574	\$ 220,328	\$ 456,748	\$ 677,076	85.6%	\$ 113,821
	•					•	•					
	r			_								
63		TOTAL BUDGET / INSTALLMENT BILLINGS		\$ 9,950,702	\$ 534,588	\$ 1,108,631	\$ 1,360,125	\$ 3,003,344	\$ 1,147,985	\$ 4,151,329	41.7%	\$ 5,799,373
								·				
64	Γ	VARIABLE ENERGY COSTS (NON-CAPITAL ACCOUNT)	300420.03	\$ 2,483,456	643,921	460,279	52,828	1,157,028		1,157,028	46.6%	\$ 1,326,428
65	j	BUDGET FOR UNANCITIPATED CAPITAL PROJECT - (CAPITAL ACCT)	n/a	3,750	,		·	-		-	0.0%	3,750
	L	,		, , ,			<u> </u>	L	1 1			
	ſ											
66	L	TOTAL		\$12,437,908	\$ 1,178,509	\$ 1,568,910	\$ 1,412,953	\$ 4,160,372	\$ 1,147,985	\$ 5,308,357	42.7%	\$ 7,129,551



# COUNTY OF SAN LUIS OBISPO BOARD OF SUPERVISORS AGENDA ITEM TRANSMITTAL

Public Works  5/4/2021  John Diodati Interim Director of Public Works (805) 788-2832  (4) SUBJECT  Request to authorize the Chair of the Board of Supervisors to sign and send a letter to the State Wat Resources Control Board opposing two applications to appropriate water that were submitted by to Shandon-San Juan Water District. Districts 1, 2, 3 and 5.  (5) RECOMMENDED ACTION  It is recommended that the Board, serving as the Paso Basin - County of San Luis Obispo Groundwat Sustainability Agency, authorize the Chair to sign and send a letter to the State Water Resources Control Board that opposes two applications to appropriate water that were submitted to the State Water Resource Control Board by the Shandon-San Juan Water District.  (6) FUNDING SOURCE(S)  N/A  (7) CURRENT YEAR FINANCIAL  IMPACT  N/A  (9) BUDGETED?  N/A  (10) AGENDA PLACEMENT  {} Hearing (Time Est)  {} Board Business (Time Est)
(4) SUBJECT Request to authorize the Chair of the Board of Supervisors to sign and send a letter to the State Water Resources Control Board opposing two applications to appropriate water that were submitted by the Shandon-San Juan Water District. Districts 1, 2, 3 and 5.  (5) RECOMMENDED ACTION It is recommended that the Board, serving as the Paso Basin - County of San Luis Obispo Groundward Sustainability Agency, authorize the Chair to sign and send a letter to the State Water Resources Control Board that opposes two applications to appropriate water that were submitted to the State Water Resource Control Board by the Shandon-San Juan Water District.  (6) FUNDING SOURCE(S) N/A  (10) AGENDA PLACEMENT  (8) ANNUAL FINANCIAL IMPACT N/A  (10) AGENDA PLACEMENT
Request to authorize the Chair of the Board of Supervisors to sign and send a letter to the State Water Resources Control Board opposing two applications to appropriate water that were submitted by the Shandon-San Juan Water District. Districts 1, 2, 3 and 5.  (5) RECOMMENDED ACTION It is recommended that the Board, serving as the Paso Basin - County of San Luis Obispo Groundward Sustainability Agency, authorize the Chair to sign and send a letter to the State Water Resources Control Board that opposes two applications to appropriate water that were submitted to the State Water Resource Control Board by the Shandon-San Juan Water District.  (6) FUNDING SOURCE(S) N/A  (7) CURRENT YEAR FINANCIAL N/A  (8) ANNUAL FINANCIAL N/A  (9) BUDGETED? N/A  (10) AGENDA PLACEMENT
Request to authorize the Chair of the Board of Supervisors to sign and send a letter to the State Water Resources Control Board opposing two applications to appropriate water that were submitted by the Shandon-San Juan Water District. Districts 1, 2, 3 and 5.  (5) RECOMMENDED ACTION It is recommended that the Board, serving as the Paso Basin - County of San Luis Obispo Groundward Sustainability Agency, authorize the Chair to sign and send a letter to the State Water Resources Control Board that opposes two applications to appropriate water that were submitted to the State Water Resource Control Board by the Shandon-San Juan Water District.  (6) FUNDING SOURCE(S)  N/A  (7) CURRENT YEAR FINANCIAL  IMPACT  N/A  (9) BUDGETED?  N/A  (10) AGENDA PLACEMENT
Request to authorize the Chair of the Board of Supervisors to sign and send a letter to the State Water Resources Control Board opposing two applications to appropriate water that were submitted by the Shandon-San Juan Water District. Districts 1, 2, 3 and 5.  (5) RECOMMENDED ACTION It is recommended that the Board, serving as the Paso Basin - County of San Luis Obispo Groundward Sustainability Agency, authorize the Chair to sign and send a letter to the State Water Resources Control Board that opposes two applications to appropriate water that were submitted to the State Water Resource Control Board by the Shandon-San Juan Water District.  (6) FUNDING SOURCE(S)  N/A  (7) CURRENT YEAR FINANCIAL  IMPACT  N/A  (9) BUDGETED?  N/A  (10) AGENDA PLACEMENT
Resources Control Board opposing two applications to appropriate water that were submitted by the Shandon-San Juan Water District. Districts 1, 2, 3 and 5.  (5) RECOMMENDED ACTION It is recommended that the Board, serving as the Paso Basin - County of San Luis Obispo Groundward Sustainability Agency, authorize the Chair to sign and send a letter to the State Water Resources Control Board that opposes two applications to appropriate water that were submitted to the State Water Resource Control Board by the Shandon-San Juan Water District.  (6) FUNDING SOURCE(S)  N/A  (7) CURRENT YEAR FINANCIAL  IMPACT  N/A  N/A  (10) AGENDA PLACEMENT
Shandon-San Juan Water District. Districts 1, 2, 3 and 5.  (5) RECOMMENDED ACTION  It is recommended that the Board, serving as the Paso Basin - County of San Luis Obispo Groundward Sustainability Agency, authorize the Chair to sign and send a letter to the State Water Resources Control Board that opposes two applications to appropriate water that were submitted to the State Water Resource Control Board by the Shandon-San Juan Water District.  (6) FUNDING SOURCE(S)  N/A  (7) CURRENT YEAR FINANCIAL  IMPACT  N/A  IMPACT  N/A  (9) BUDGETED?  N/A  (10) AGENDA PLACEMENT
It is recommended that the Board, serving as the Paso Basin - County of San Luis Obispo Groundward Sustainability Agency, authorize the Chair to sign and send a letter to the State Water Resources Control Board that opposes two applications to appropriate water that were submitted to the State Water Resource Control Board by the Shandon-San Juan Water District.  (6) FUNDING SOURCE(S) (7) CURRENT YEAR FINANCIAL (8) ANNUAL FINANCIAL (9) BUDGETED?  N/A IMPACT N/A N/A  (10) AGENDA PLACEMENT
Sustainability Agency, authorize the Chair to sign and send a letter to the State Water Resources Control Board that opposes two applications to appropriate water that were submitted to the State Water Resource Control Board by the Shandon-San Juan Water District.  (6) FUNDING SOURCE(S) (7) CURRENT YEAR FINANCIAL IMPACT IMPACT IMPACT N/A  (10) AGENDA PLACEMENT
Board that opposes two applications to appropriate water that were submitted to the State Water Resource Control Board by the Shandon-San Juan Water District.  (6) FUNDING SOURCE(S) (7) CURRENT YEAR FINANCIAL (8) ANNUAL FINANCIAL (9) BUDGETED?  N/A IMPACT IMPACT N/A  (10) AGENDA PLACEMENT
Control Board by the Shandon-San Juan Water District.  (6) FUNDING SOURCE(S)  N/A  IMPACT  N/A  (10) AGENDA PLACEMENT  (7) CURRENT YEAR FINANCIAL  IMPACT  N/A  (8) ANNUAL FINANCIAL  IMPACT  N/A  (9) BUDGETED?  N/A
(6) FUNDING SOURCE(S) N/A  (7) CURRENT YEAR FINANCIAL IMPACT N/A  (8) ANNUAL FINANCIAL IMPACT N/A  (10) AGENDA PLACEMENT
N/A IMPACT IMPACT N/A N/A N/A N/A N/A N/A N/A
N/A N/A N/A N/A (10) AGENDA PLACEMENT
(10) AGENDA PLACEMENT
{X} Consent { } Presentation { } Hearing (Time Est) { } Board Business (Time Est)
(11) EXECUTED DOCUMENTS
{ } Resolutions { } Contracts { } Ordinances {X} N/A
(12) OUTLINE AGREEMENT REQUISITION NUMBER (OAR) (13) BUDGET ADJUSTMENT REQUIRED?
BAR ID Number: N/A
N/A { } 4/5th's Vote Required {X} N/A
(14) LOCATION MAP (15) BUSINESS IMPACT STATEMENT? (16) AGENDA ITEM HISTORY
N/A No <b>{X}</b> N/A Date
(17) ADMINISTRATIVE OFFICE REVIEW
Kristin Eriksson
Kristin Eriksson (18) SUPERVISOR DISTRICT(S)
(18) SUPERVISOR DISTRICT(S)
(18) SUPERVISOR DISTRICT(S) District 1

Reference: 21.065



#### **COUNTY OF SAN LUIS OBISPO**

TO: Board of Supervisors

FROM: Public Works

John Diodati, Interim Director of Public Works

DATE: 5/4/2021

SUBJECT: Request to authorize the Chair of the Board of Supervisors to sign and send a letter to the

State Water Resources Control Board opposing two applications to appropriate water that

were submitted by the Shandon-San Juan Water District. Districts 1, 2, 3 and 5.

#### **RECOMMENDATION**

It is recommended that the Board, serving as the Paso Basin - County of San Luis Obispo Groundwater Sustainability Agency, authorize the Chair to sign and send a letter to the State Water Resources Control Board that opposes two applications to appropriate water that were submitted to the State Water Resources Control Board by the Shandon-San Juan Water District.

#### **DISCUSSION**

On April 20, 2021, the Board directed staff to provide a letter for the Board's consideration on May 4, 2021 that indicates opposition to the two applications to appropriate water submitted to the State Water Resources Control Board by the Shandon-San Juan Water District. The draft letter is attached, and the two applications are included as attachments to the letter.

#### OTHER AGENCY INVOLVEMENT/IMPACT

The Shandon-San Juan Water District submitted two applications for the appropriation of water to the State Water Resources Control Board, the agency under the California Environmental Protection Agency that handles water rights applications.

#### **FINANCIAL CONSIDERATIONS**

There are no financial considerations for this item.

#### **RESULTS**

Considering whether to authorize the Chair to sign and send the letter opposing the applications to appropriate water will inform all involved thereby contributing to a well-governed community.

#### **ATTACHMENTS**

- 1 Letter Opposing Applications to Appropriate Water
- 2 Shandon-San Juan Water District Appropriation Applications

File: CF 320.520.06

Reference: 21.065

 $L: \verb|\| Loss |  

#### Attachment 1- Letter Opposing Applications to Appropriate Water



#### **COUNTY OF SAN LUIS OBISPO BOARD OF SUPERVISORS**

John Peschong District One Supervisor
Bruce Gibson Vice-Chairperson, District Two Supervisor
Dawn Ortiz-Legg District Three Supervisor
Lynn Compton Chairperson, District Four Supervisor
Debbie Arnold District Five Supervisor

May 4, 2021

Attn: Mr. Erik Ekdahl, Deputy Director State Water Resources Control Board Division of Water Rights P.O Box 2000 Sacramento, CA 95812-2000

Subject: Opposition to Two Applications to Appropriate Water Submitted by the Shandon-San Juan Water District

Dear Mr. Ekdahl,

On behalf of the County of San Luis Obispo, serving as the Paso Basin – County of San Luis Obispo Groundwater Sustainability Agency, I am submitting this letter of opposition to the two applications to appropriate water (enclosed) that were submitted to your agency by the Shandon-San Juan Water District.

Sincerely,

Supervisor Lynn Compton, Chair, District 4 County of San Luis Obispo

**Enclosure** 

TYPE OR PRINT iN BLACK INK (For instructions, see booklet: "How to File an Application to Appropriate Water in California")

# California Environmental Protection Agency

State Water Resources Control Board Division of Water Rights P.O. Box 2000, Sacramento, CA 95812-2000 Tel: (916) 341-5300 Fax: (916) 341-5400 www.waterboards.ca.gov/waterrights

711 1 E107111011110	<b>APPI</b>	LICATI	ON NO	•
---------------------	-------------	--------	-------	---

# **APPLICATION TO APPROPRIATE WATER**

#### 1. APPLICANT/AGENT

	APPLICANT	ASSIGNED AGENT (if any)
Name	Shandon-San Juan Water District	Michael Preszler
Mailing Address	P.O. Box 150	169 Parkshore Drive, Suite 110
City, State & Zip	Shandon, CA 93461	Folsom, CA 95630
Telephone	(805) 451-0841	(916) 542-7895
Fax		
E-mail	wcunha@ssjwd.org	michael@zanjero-water.com

2.	Sole Owner Limited Liability Company (LLC) General Partnership*
	Limited Partnership*Business Trust Husband/Wife Co-Ownership
	_ CorporationJoint Venturex Other _California Water District
	*Please identify the names, addresses and phone numbers of all partners.
3.	PROJECT DESCRIPTION (Provide a detailed description of your project, including, but not limited
	to, type of construction activity, area to be graded or excavated, and how the water will be used.) Add
	additional pages if needed and check box below and label as an attachment.
	This project is being undertaken by the Shandon-San Juan Water District. The purpose of the
	project is to augment groundwater supplies in the Paso Robles Area Subbasin (the "Subbasin")_
	by transporting unappropriated water in Lake Nacimiento through the existing Nacimiento Water
	Project Pipeline (the "Pipeline") to the Subbasin. Water would be delivered to the Subbasin by
	direct recharge in groundwater recharge facilities that will be constructed, owned and operated by
	Applicant. Water would be later recovered for agricultural use in the Subbasin by Applicant,
	its landowners, or their designees. The need for groundwater recharge facilities is dependent on
	Applicant acquiring supplemental water supplies, and such facilities have therefore not yet been
	designed or constructed. The project proposal involves delivery of water starting no sooner than
	Mid-September, when Pipeline capacity is available and after the Lake's recreation season
	has concluded. Consequently, the project would provide the incidental benefits of enhancing
	recreational and aesthetic values and recreational safety during the Lake's recreation season.
	x For continuation, see Attachment No. 1

APP 06/2009

#### 4. PURPOSE OF USE, DIVERSION/STORAGE AMOUNT AND SEASON

a. PURPOSE		DIRECT	DIVERSION	STORAGE			
(irrigation,			UNT SEASON OF DIVERSION		AMOUNT	SEASON OF COLLECTION	
domestic, etc.)	Rate (cfs or gpd)*	Acre-feet per annum	Beginning date (month & day)	Ending date (month & day)	Acre-feet per annum	Beginning date (month & day)	Ending date (month & day)
Agricultural Irrigation	32.8 cfs	1915	Jan 1	Apr 30	12,000	Oct 1	Jun 30
Stockwatering	32.8 cfs	85	Jan 1	Apr 30			
	Total afa	2,000		Total afa	12,000		

x See Attachment No. 2 \* If rate is less than 0.025 cubic feet per second (cfs), use gallons per day (gpd).

- c. Reservoir storage is: <u>x</u> onstream <u>offstream</u> <u>x</u> underground (If underground storage, attach Underground Storage Form.)
- d. County in which diversion is located: San Luis Obispo
- e. County in which water will be used: San Luis Obispo

#### 5. SOURCES AND POINTS OF DIVERSION/REDIVERSION

Sources and Points of Diversion (POD)/Points of Rediversion (PORD	):
x POD / PORD #_1 Lake Nacimiento Dam, Nacimiento River	tributary to
the Salinas River thence to the Pacific Ocea	n
x POD / PORD # 2 Nacimiento Water Project Pipeline	tributary to
thence	
_ POD / _ PORD #	tributary to
thence	
POD / PORD #	tributary to
thence	

If needed, attach additional pages, check box below and label attachment  $\underline{x}$  See Attachment No. 3

b. State Planar and Public Land Survey Coordinate Description:

POD/ PORD #	CALIFORNIA COORDINATES (NAD 83)	ZONE	POINT IS WITHIN (40-acre subdivision)	SECTION	TOWN- SHIP	RANGE	BASE AND MERIDIAN
1	North 2,475,554 feet East 5,705,620 feet	5	NE ¼ of NW ¼	15	25\$	10E	MD
2	North 2,475,279 feet East 5,704759 feet	5	NE ¼ of NW ¼	15	255	10E	MD
			1/4 of 1/4				
			1/4 of 1/4				

If needed, attach additional pages, check box below and label attachment See Attachment No.

c. Name of the post office most often used by those living near the proposed point(s) of diversion: San Miguel Post Office

b. Total combined amount taken by direct diversion and storage during any one year will be 14,000 acre-feet.

6	WA	TFR	<b>AVAIL</b>	ΔRII	ITY

• •	TO ENTRY MEMBERS
a.	Have you attached a water availability analysis for this project? _ YES x NO
	If NO, provide sufficient information to demonstrate that there is reasonable likelihood that
	unappropriated water is available for the proposed appropriation: If needed, attach additional
	pages, check box below and label attachment.
	Water availability analysis is under development. Findings of a preliminary investigation are
	attached.

x See Attachment No. 4

- b. Is your project located on a stream system declared to be fully appropriated by the State Water Resources Control Board (State Water Board) during your proposed season of diversion? YES x NO
- c. In an average year, does the stream dry up at any point downstream of your project? <u>x</u> YES \_ NO If YES, during which months? <u>x</u> Jan \_ Feb \_ Mar \_ Apr \_ May \_ Jun \_ Jul \_ Aug \_ Sep <u>x</u> Oct <u>x</u> Nov <u>x</u> Dec
- d. What alternate sources of water are available if a portion of your requested diversion season must be excluded because water is not available for appropriation? (e.g., percolating groundwater, purchased water, etc.) If needed, attach additional pages, check box below and label attachment Groundwater

\_ See Attachment No. \_\_\_\_

#### 7. PLACE OF USE

a. See attached maps

USE IS WITH		SECTION*	TOWNSHIP	RANGE	BASE &	IF	IRRIGATED
(40-acre subdiv	ision)				MERIDIAN	Acres	Presently cultivated?
1/4 of	1/4						_YES _NO
⅓ of	1/4						_YES _NO
1/4 of	1/4						_YES _NO
1/4 of	1/4						_YES _NO
1⁄4 of	1/4			***************************************		***	YESNO
1⁄4 of	1/4						_YES _NO
1/4 of	1/4					Machine and	_YES _NO
1⁄4 of	1/4						_YES _NO
					Total Acres:		

Please indicate if section is projected with a "(P)" following the section number.

X	See Attachment No.	<u>_5</u> _	Please	provide 1	the A	Assessor'	's Parcel	Number(s)	for the	∍ place (	of us	e
	Place of use is the	Shandon-S	San Jua	ın Water	Dist	rict						

^	P	•	-	_	0	~ ~	~		_	~		 _
×		_	. 1	_	•	•	•	-	_	. 1	и	 _

Project is: x proposed, _ partially complete or _ complete (Year completed)
Extentof completion: Project is in its planning phase.
Estimated amount of time in years it will take for construction to be completed: Seven years from issuance of permit.
Estimated amount of time in years it will take for water to be put to full beneficial use: Seven years from issuance of permit.

## 9. JUSTIFICATION OF AMOUNTS REQUESTED

CROP	ACRES	METHO	D OF	WATER USE	SEASON OF	WATER USE
		IRRIGA (sprinklers, flo		(Acre- feet/Yr.)	Beginning date	Ending dat (month &
		<u> </u>			(month & day)	
See Attachment	achment Drip and		ler	13,915	March 1	Nov 30
***************************************					***************************************	
See Attachmer	ot No. 6					
DOMESTI	C: Number of res	sidences to be s	served:	Sepa	arately owned?	
_YES _NO	Number of peo					
Incidental do	_gallons per day mestic uses:	Area of domes	tic lawns an	d gardens:	TAGE AND THE TOTAL OF THE TOTAL	_square feet
		(dust cont	rol area, number	and kind of domestic	animals, etc.)	
. x STOCKWA	TERING: Kind o	of stock: Cattle a	and Horses	Maximum num	ber: 5,000	
	e of operation: <u>R</u>		Ranch			
DECDEV.	TIONAL: Type o	f regrestion:	•	ot, dairy, range, etc.)	oating Othor	<b>,</b>
		riecieation.	risiningo	warming _ b	Dating _ Other	
MUNICIPA	AL: LATION	MAXIMUM	MONTH		ANNUAL USE	
List for 5-year	periods until use	IVIAAIIVIOIVI	WONTH		ANNUAL USE	
Period	Population	Average daily use (galions per capita)	Rate of diversion (cfs)	Average daily use (gallons per capita)	Acre-foot (per capita)	Total (acre-feet)
			- remains remains			
		VANOR 1	****			
Coo Attachman	t No.			1		
See Attachment						
	kimum use during imum use during					
	ITROL: Area to b				es	
Type of crops	protected:					
	n water is applied on season will be	to use:	<del></del>	and end	g	pm per acre
		(month and	day)	and end	(month a	ind day)
FROST PF Type of crops	ROTECTION: Are protected:	ea to be frost pr	otected:		et acres	
Rate at which	water is applied	to use:	gp	m per acre		
The frost prot	tection season wi	ll begin	nth & day)	and end	onth & day)	
	AL: Type of indu	· ·	• •	(11)	w wwy)	

ame of the omine: of of of Section otal head to through the ed by the wo icity (hp x 0.7	, T	milli	ing	Mineral(	(s)	to or	After	be use, the	O Unpaten mined: _ processi water will
of Section_  Total head to through the ed by the wo city (hp x 0.7	, T o be utilize penstoc			, R			_ After (w	use, the	water will
Total head to through the ed by the wo city (hp x 0.7	be utiliz	zed:		.,			5	B & M	ie)
water will be ¼ of Se	'46 x effici	fall + 8.8): iency):_		cfs Maxim	watts a	at:	% e	efficiency	
/ILDLIFE PR									
scribe use: mination of a	amount o	of water	 r needed	d:					
ND DISTRI									
be by gravit				to the Lak	e and	subse	quently	into the	Pipeline
سمسيس سام ما					, pipe t	hrough	n dam, s	siphon, we	eir, gate, etc
be by pump	ing from:	: <u>See /</u>	Attachme	ent No. 2 (sump, c	 offset w	ell. ch	annel. r	eservoir.	etc)
ge rate: cy:		_ cfs or							
diversion po									1 0 4 0 4 0 17
MATERIAL (type of pipe			oipe diam		LENG (fee			TAL R FALL	CAPACIT (cfs, gpd
channel linir indicate if pi is buried or no	ng; ipe	or c	ditch dep nd bottor nches or	th and m width)				+ or -	gpm)
No									
voirs: (For u	undergro	und sto	orage, co	omplete an	d attac	ch und	dergrou	nd stora	ge form)
		DAM					R	ESERVOI	R
	Constru		Length (feet)		ght Iway		when	Capacity (acre-feet	
rti		ownstream mater		ownstream material (feet) of slope to	of slope to above spill	of slope to above spillway	of slope to above spillway full (ad		of slope to above spillway full (acres)

RESERVOIR	Sample of the sa		OUTLE	TPIPE	
NAME OR NUMBER	Diameter in inches	Length in feet	Fall: Vertical distance between entrance and exit of outlet pipe in feet	Head: Vertical distance from spillway to entrance of outlet pipe in feet	Dead Storage: Storage below entrance of outlet pipe in acre-feet
		and the second s			
				1 - un - u	110
_ See Attachn	nent No	<u>.</u>			<del>// 1988-1-1</del>
to off-strea Pumpino	m storage v g _Gravity	vill be	cfs. Diversion to	t of diversion, the maximu offstream storage will be	
The Paso Roplace in the Agricultural C	ods will you obles Basin District wher Offset Ordina	use to cor Groundware the water ance. Typi	nserve water? Explain. ater Sustainability Plan an er will be put to consumpt cal irrigation methods use	nd other water conservation live use, including San Luis ed within the District include e content to ensure optimul	Obispo County's e drip irrigation and
					1102 - April Torre
Applicant wind Install, and withat is the su	ting water? ill rely on exi will require labject of this	Weir sting streat andowners Application	X Meter _ Periodic sam am measurement gauges and designees who recon on to install, meters on recon	thin the limits of your water pling <u>x</u> Other (describe) associated with the Pipelin over and beneficially use for covery wells. All users will es, regulations and policies	ne. Applicant will or irrigation the wat be required to
R. RIGHT OF A		33111 001 1	and applicable District fur	es, regulations and policies	<b>5</b> .
a. Does the a _YES <u>x</u>	pplicant ow NO			be diverted, transported a	
taken to ob Applicant w	tain access ill acquire fe	: ee title or e	easement rights for its gro	downers and state what st undwater recharge facilitie	s and related
The state of the s	d by Applica	nt and the		as are necessary for use owithin District boundaries.	of the Pipeline. Wa
_					
a. Do you clain _YES <u>x</u> N	n an existin O se specify:	g right for Riparia	·	he water sought by this apegistration Permit _	•
_ Percolatii				irst use, purpose, season	<del></del>

See Attachment No.

c. List any related applications, registrations, permits, or licenses located in the proposed place of use or that utilize the same point(s) of diversion. License No. 7543 and Permit No. 21089; Permit No. 19940
License No. 7343 and Fermit No. 21009, Fermit No. 19940
_ See Attachment No
14. OTHER SOURCES OF WATER
Are you presently using, or do you intend to use, purchased water or water supplied by contract in connection with this project? _ Yes <u>x</u> No If yes, please explain:
15. MAPREQUIREMENTS
The Division cannot process your application without accurate information showing the source of water and location of water use. You must include a map with this application form that clearly indicates the quarter/quarter, section, township, range, and meridian of (1) the proposed points of diversion and (2) the place of use. A copy of a U.S.G.S. quadrangle/topographic map of your project area is preferred, and can be obtained from sporting goods stores or through the Internet at http://topomaps.usgs.gov. A certified engineering map is required when (1) appropriating more than three cubic feet per second by direct diversion, (2) constructing a dam which will be under the jurisdiction of the Division of Safety of Dams, (3) creating a reservoir with a surface area in excess of ten acres or (4) appropriating more than 1,000 acre-feet per annum by underground storage. See the instruction booklet for more information.  X See Attachment No. 3 for Item 5
ENVIRONMENTAL INFORMATION
Note: Before a water right permit may be issued for your project, the State Water Board must consider the information contained in an environmental document prepared in compliance with the California Environmental Quality Act (CEQA). This form is not a CEQA document. If a CEQA document has not yet been prepared for your project, a determination must be made of who is responsible for its preparation. If the State Water Board is determined to be responsible for preparing the CEQA document, the applicant will be required to pay all costs associated with the environmental evaluation and preparation of the required documents. Please answer the following questions to the best of your ability and submit with this application any studies that have been conducted regarding the environmental evaluation of your project.
16. COUNTY PERMITS a. Contact your county planning or public works department and provide the following information:
Person contacted:Date of contact:Department: Planning and Community DevelopmentTelephone:County Zoning Designation:
Are any county permits required for your project? x YES _ NO If YES, check appropriate box below: _ Grading permit _ Use permit _ Watercourse _ Obstruction permit _ Change of zoning _ General plan change _ Other (explain):
Applicant is not yet aware of which permits will be necessary. Applicant will provide this information
as the project proceeds through its planning phase and such information becomes available.
b. Have you obtained any of the required permits described above? _ YES $\underline{x}$ NO If YES, provide a complete copy of each permit obtained.

\_ See Attachment No. \_\_\_\_

#### 17. STATE/FEDERAL PERMITS AND REQUIREMENTS

a.	Check any additional state or federal permits required for your project: Federal Energy Regulatory CommissionU.S. Forest ServiceU.S. Bureau of Land ManagementU.S. Corps of EngineersU.S. Natural Res. Conservation ServiceCalif.  Dept. of Fish and GameState Lands CommissionCalif. Dept. of Water Resources (Div. of Safety of Dams)Calif. Coastal CommissionState Reclamation BoardOther (specify)										
	_ US Fish & Wildlife Service _ State Historic Preservation Office _ Regional Water Quality Control Boal None that Applicant is aware of as of the date of this Application. Applicant will provide this information										
		WWW.W.	ts planning phase and suc		***************************************						
b			permit is required, provid	1							
-	AGENCY	PERMIT TYPE	PERSON(S) CONTACTED	CONTACT DATE	TELEPHONE NO.						
-	,										
L	April 1944		-		20-21-1-101-1-1-1-1-1-1-1-1-1-1-1-1-1-1-						
L		1									
	_ See Attachme	ent No	*		on contributions and contributions						
C.	Does your proposed project involve any construction or grading-related activity that has significantly altered or would significantly alter the bed, bank, or riparian habitat of any stream or lake? _YES x NO If YES, explain:										
b.		cted the Califorr	nia Department of Fish an elephone number and dat		ng your project?						
a.	_YES <u>x</u> NO If YES, submit a	nia public ageno	<b>F</b> by prepared an environme est environmental docume by the California public a	ent(s) prepared, ir	ncluding a copy of the						
C.			and explain below, if nec								
	_ i expect that	the State Water a California pub ocument.* Pub	bublic agency and will be Board will be preparing the lic agency other than the blic agency:	he environmental	document.**						
	determination payment of th	) or notice of exer	a copy of the final environm mption to the State Water Boouse filing fee. Processing I.	<del>oard,</del> Division of Wa	ater Rights and proof of						
			tate Water Board, as Lead are environmental document								

applicant's expense under the direction of the State Water Board, Division of Water Rights.

#### 19. WASTE/WASTEWATER

10.	•••	AOTEMATEN
		Will your project, during construction or operation, (1) generate waste or wastewater containing such things as sewage, industrial chemicals, metals, or agricultural chemicals, or (2) cause erosion, turbidity or sedimentation? XYES NO If YES, or you are unsure of your answer, explain below and contact your local Regional Water Quality Control Board for the following information (See instruction booklet for address and telephone no.): Potential for construction-related sediment might occur as a result of construction of recharge facilities.
	, anno	Mitigation will be incorporated into the construction methods to reduce impacts.
	7 <del>5 -</del> 3	See Attachment No.
	b.	Will a waste discharge permit be required for your project?YES x NO
		Person contacted: Date of contact:
	C.	What method of treatment and disposal will be used?
	_	Applicant is not aware of the methods and treatment of disposal, or what the extent of the nature of the waste will be. As the project progresses through the planning phase, Applicant will update this information. See Attachment No.
20.	ΑI	RCHEOLOGY
	a.	Have any archeological reports been prepared on this project? YES x NO
		Will you be preparing an archeological report to satisfy another public agency? YES $\underline{x}$ NO Do you know of any archeological or historic sites located within the general project area?
		YES x NO If YES, explain:
		Applicant is not aware at this time of any archaeological or historical sites located within the
		Project area. Applicant will prepare such reports as may be necessary if archaeological
		or historical sites are identified.
		_ See Attachment No
21.	Εľ	NVIRONMENTAL SETTING
		Attach two complete sets of color photographs, clearly dated and labeled, showing the vegetation that exists at the following three locations:  _ Along the stream channel immediately downstream from the proposed point(s) of diversion.  _ Along the stream channel immediately upstream from the proposed point(s) of diversion.  _ At the place(s) where the water is to be used.
		x See Attachment No. 9

# SUBMITTAL FEES

Calculate your application filing fee using the "Water Right Fee Schedule Summary" that was enclosed in the application packet. The "Water Right Fee Schedule Summary" can also be viewed at the Division of Water Rights' website (www.waterrights.ca.gov).

A check for the application filing fee, payable to the "Division of Water Rights" and an \$850 check for the Streamflow Protection Standards review fee [Pub. Resources Code § 10005(a)], payable to the "California Department of Fish and Game," must accompany this application. All applicable fees are required at the time of filing. If the application fees are not received, your application will not be accepted and will be returned to you. Please check the fee schedule for any fee changes prior to submitting the application.

#### **DECLARATION AND SIGNATURE**

I declare under penalty of perjury that all information provided is true and correct to the best of my knowledge and belief. I authorize my agent, if I have designated one above, to act on my behalf regarding this water right application.

Signature of Co-Applicant (if any)

President of Boost 55700 1-25-202

Title or Relationship

Date

Applications that are not completely filled out and/or do not have the appropriate fees will not be accepted. In the event that the Division has to return the application because it is incomplete, a portion of the application submittal fee will be charged for the initial

## "APPLICATION TO APPROPRIATE WATER" CHECKLIST

Before you submit your application, be sure to:

- D Answer each question completely.
- D Number, label and include all necessary attachments.
- Include a legible map that meets the requirements discussed in the instruction booklet.
- Include the Water Availability Analysis or sufficient information to demonstrate that there is reasonable likelihood that unappropriated water is available for the proposed appropriation.
- D Include two complete sets of color photographs of the project site.
- D Enclose a check for the required fee, payable to the Division of Water Rights.
- Enclose an \$850 check for the Streamflow Protection Standards review fee, payable to the Department of Fish and Game.
- D Sign and date the application.

Send the original and one copy of the entire application to:

State Water Resources Control Board Division of Water Rights P.O. Box 2000 Sacramento, CA 95812-2000

## Attachment No. 1 [for Item 3]

The project also includes the direct diversion of up to 2,000 acre feet annually of water available for appropriation that is periodically spilled from Lake Nacimiento during periods of high precipitation. (See Attachment No. 4.)

#### Attachment No. 2 [for Item 4]

Applicant acknowledges the State Board's instructions that "Season of Collection is the period when water actually is collected for storage in the reservoir. It is generally the period of surplus streamflow in the source, such as the winter and spring months. Indicate the collection season with a beginning and ending month and day in the appropriate columns. Note that the time when water is withdrawn from your reservoir for the irrigation of crops is not the collection season but is . . . the season of water use."

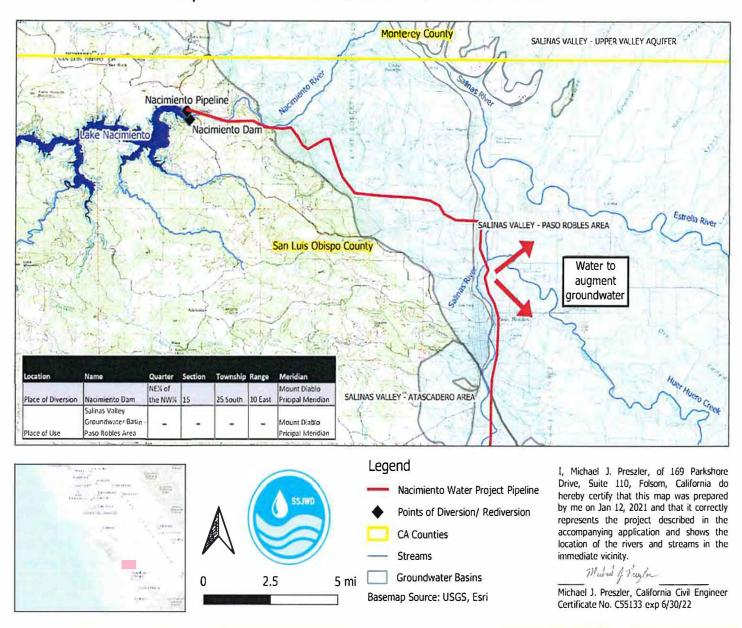
Applicant intends to store of up to 12,000 acre feet of available surplus water in the Lake for diversion at a time when such water is accruing in the Lake, and to subsequently convey the stored water through the Pipeline when capacity is available. Availability of Pipeline capacity typically coincides with the conclusion of the Lake's recreation season, about mid-September. Applicant proposes that, no sooner than September 15<sup>th</sup> of each year, it be authorized to convey the stored water through the Pipeline to the Pipeline's turnout in the Subbasin (subject to an agreement between Applicant and the Pipeline's operating entity), where Applicant would deliver the water to the Subbasin by way of direct recharge in the recharge facility. Water recharged to the Subbasin would be later recovered and put to beneficial use within Applicant's boundaries by Applicant or its landowners, or their designees.

The apparent overlap between portions of the Season of Collection (Item 2) and the Season of Use (Item 9) is the result of the fact that between those two Seasons is the necessary conveyance of the stored water through the Pipeline and delivery to the Subbasin by direct recharge in the recharge facilities. Consequently, by way of illustration only, water stored in the Lake during Season of Collection "A" could conceivably be used during the Season of Use "A", and Season of Use "A" could coincide with Season of Collection "B".

Applicant might determine it will be necessary to construct conveyance and pumping facilities to transport water from the Pipeline turnout to the recharge facilities. The specifics of this portion of the project, including the size of any conveyance facilities and the capacity of any pumping facilities, is not yet known. Applicant will provide this information as this project proceeds through its planning phase and as such information becomes available.

# Attachment No. 3 [for Item 5] POD Map

Map 1: Points of Diversion from Lake Nacimiento



#### Attachment No. 4 [for Item 6]

The Monterey County Water Resources Agency (MCWRA) owns and operates Lake Nacimiento located in San Luis Obispo County. The reservoir is operated to provide downstream groundwater recharge, irrigation diversions, and flood protection. The reservoir has a capacity of 377,900 AF and is located on the Nacimiento River, a tributary to the Salinas River. The Nacimiento River at Lake Nacimiento is not deemed fully appropriated seasonally or year-around. However, Dip Creek, a small tributary that flows directly into Lake Nacimiento, is deemed fully appropriated and water from Dip Creek is not the subject of this Application.

A portion of the inflow to Lake Nacimiento is captured and stored (up to 377,900 acre-feet per year under License No. 7543 and Permit No. 21089) for Municipal, Domestic, Industrial, Irrigation, and Recreational uses with a maximum withdrawal from the Lake of 180,000 AF each year. This Application requests the appropriation of additional available Nacimiento River water to be diverted to storage and by direct diversion at Lake Nacimiento, both to be taken and conveyed via the Nacimiento Water Project pipeline to the Paso Subbasin. Rights sought under this Application include both storage and direct diversion rights.

Diversion to Storage: A portion of water that runs off into Lake Nacimiento passes through the lake and does not fall under the MCWRA water right License, as demonstrated by MCWRA's water rights reporting. As this water released from Lake Nacimiento is not previously stored, it does not fall under MCWRA's storage right. MCWRA does not possess a direct diversion water right at Lake Nacimiento. This Application seeks to divert this water to storage in Lake Nacimiento, and then convey it through the Nacimiento Water Project Pipeline to the Paso Robles Subbasin.

Direct Diversion: The direct diversion right sought under this Application will allow diversion of water that would otherwise spill from Lake Nacimiento to be directly diverted into the Nacimiento Water Project Pipeline. When flood releases are being made from Lake Nacimiento, water will simultaneously be directly diverted through the Nacimiento Water Project Pipeline. This will occur during high flow events where flood releases are made from Lake Nacimiento to avoid spill or when the reservoir is spilling. This unappropriated water is currently released (spilled) down the Nacimiento River in high volumes, during high flow events during periods of strong precipitation. This operation will occur during the winter time when maximum Nacimiento Water Project Pipeline capacity is more likely to be available.

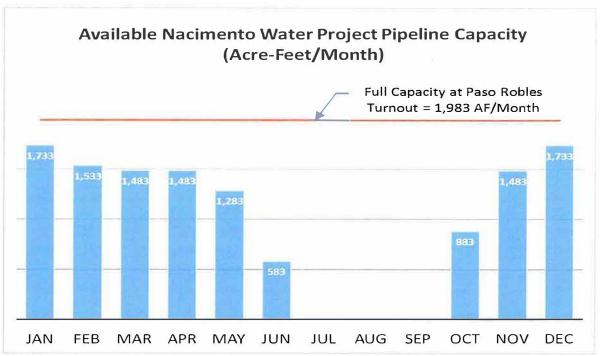
#### Water Availability Evaluation Approach

An analysis was carried out to identify and quantify the potential amount of water that could be available for appropriation under this Application. In order to accomplish this task, detailed review of the operation of Lake Nacimiento from 1994 through 2019 was conducted using computer modeling and review of historical data and information.

The general approach to the evaluation was as follows:

- ✓ Review detailed Lake Nacimiento operational strategies and information for the period 1994-2019.
- Quantify amount of water that passes through Lake Nacimiento that does not fall under MCWRA water right License to quantify the amount of storage available for appropriation under this Application.

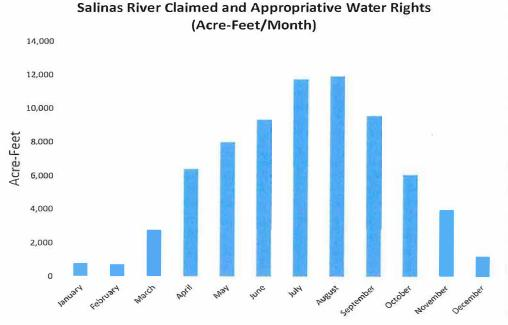
- ✓ Determine times and amounts of water that can be diverted from Lake Nacimiento (via the Nacimiento Water Project Pipeline) in high flow events when releases are being made from the reservoir during spill events or in anticipation of spill.
- ✓ Determine unused capacity in the Nacimiento Water Project Pipeline available to convey water sought under this Application. Available capacity is estimated as that available in the Pipeline when the Pipeline is running at full contract amount. The figure below shows the estimated available Nacimiento Water Project Pipeline capacity at full contract amount.



**Available Nacimiento Water Project Pipeline Capacity** 

#### Water Availability Analysis

Downstream senior water right holders were inventoried and summarized. There are about 270 claimed riparian and Pre-1914 right holders and about 13 Appropriative water right holders included on the SWRCB Electronic Water Rights Information Management System database. Water right reports were reviewed and summarized to obtain an estimate of downstream water right claims and appropriations. The figure below shows a summary of the amount of water from the Salina River under claimed and appropriative water rights.



Summary of Water Right Claims and Appropriations on the Salinas River

Preliminary findings outlined here confirm that water is available for appropriation. A detailed evaluation to affirm that no injury to senior water right holders will occur will be included in full Water Availability Analysis to be developed in support of this Application.

#### Storage Right:

An estimate of the quantity of water that is released from Lake Nacimiento that does not fall under MCWRA rights was determined for the period 1994 through 2019. If the inflow to Lake Nacimiento is greater than the lake outlet, then the outlet is considered passed through the reservoir and not storage under MCWRA rights. If the reservoir outlet is greater than the inflow, then the amount of release in excess of the value of inflow is considered to be a rediversion from storage and not available for appropriation (i.e., falls under MCWRA rights). This calculation was carried out on a daily basis for the study period 1994 through 2019 to estimate the quantity of water that is available for appropriation at Lake Nacimiento.

There are times when water is passing through Lake Nacimiento, and not under MCWRA's rights, during relatively low flow conditions especially during the months of June through November where downstream senior water right holders could be competing for water. To account for this condition, the evaluation assumes that water would be available from December 1 through May 31 of each year.

Estimated storage water available from Lake Nacimiento for the study period of 1994 through 2019 is shown in the table below. The annual amount of water available under the requested storage right ranges from 0 in 2014 (critically dry year) to 49,000 in 2017 (a wet year) with an average of 23,500 AF.

#### Amount of Unappropriated Storage Available from Lake Nacimiento

Water Year	Supplemental Water Available (AF)
1994	12,983
1995	26,380
1996	30,613
1997	23,096
1998	34,834
1999	44,556
2000	27,416
2001	25,426
2002	22,817
2003	45,273
2004	16,833
2005	29,645
2006	27,773
2007	11,590
2008	15,339
2009	10,801
2010	26,821
2011	29,188
2012	28,704
2013	13,568
2014	0
2015	6,225
2016	14,048
2017	49,002
2018	13,578
2019	25,489
Average	23,538

The available annual capacity of the Nacimiento Water Project Pipeline is about 12,000 AF. Therefore, even though water availability is greater, this Application for storage is limited to 12,000 AF per year.

#### Direct Diversion Right:

When considering the availability of water under high flow events, spill tends to occur during January through April from Lake Nacimiento. This tends not to be the time when downstream users are taking significant water, thereby minimizing the potential for a new appropriation to cause injury to a downstream user. Additionally, during reservoir spill conditions when direct diversion would be available, high flows along the Salinas River would likely meet demands of all downstream senior water right holders as demands would be minimized and supply would be enhanced.

A daily time-step operational simulation model was developed to identify and calculate the volume of water that could be diverted through the Nacimiento Water Project pipeline during times of spill and releases in anticipation of spill from Lake Nacimiento. In typical operation,

flood releases are initiated about 10 days prior to anticipated spill. For this analysis, water taken through the Nacimiento Water Project pipeline begins 10 days prior to modeled spill. During water years 1994 through 2019, Lake Nacimiento spilled during 8 of 26 years, or 31% of the years (see table below). Annual unappropriated water available under direction diversion during spill years ranges from 0 in many years to 4,300 AF in year 1998. The average available supplemental direct diversion water from Lake Nacimiento is 555 AF.

Water Year	Total Spill (AF)	Supplemental Water Available (AF)
1994	0	0
1995	48,884	1,486
1996	19,773	1,285
1997	133,101	2,052
1998	233,223	4,331
1999	0	0
2000	0	0
2001	0	0
2002	0	0
2003	0	0
2004	0	0
2005	7,155	942
2006	15,856	1,231
2007	0	0
2008	0	0
2009	0	0
2010	0	0
2011	14,278	1,016
2012	0	0
2013	0	0
2014	0	0
2015	0	0
2016	0	0
2017	56,073	2,092
2018	0	0
2019	0	0
Average	20,321	555

Direct Diversion Water Available from Lake Nacimiento to the Nacimiento Water Project Pipeline

Other than the single year, 1998, water available is about 2,000 AF annually or less. The direct diversion sought under this Application is 2,000 AF.

#### Water Available Summary

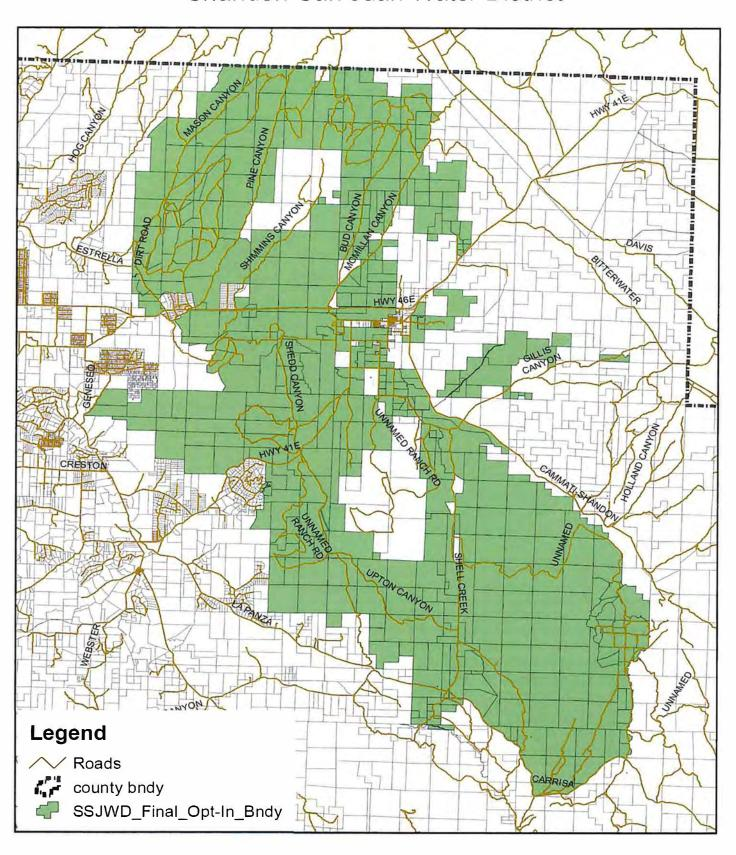
An estimate of the amount of water available for appropriation from Lake Nacimiento was evaluated. A summary of the estimated average annual water available is shown in the table below.

Source	Storage / Direct Diversion	Estimate of Water Availability (AF/Year)
laka	Storage	23,500
Lake Nacimiento	Direct Diversion	555

**Estimated Water Available from Lake Nacimiento** 

# Attachment No. 5 [For Item 7] POU MAP

# Shandon-San Juan Water District



# Attachment No. 6 [For Item 9]

Subbasin	CropDesig	Acres	Crop Duty	AF/Year	Method
San Juan	Alfalfa	465	4.5	2,094	Sprinkler
	Citrus	S	2.3	18	Drip
	Pasture	562	4.8	2,698	Sprinkler
	Vegetables	717	2.5	1,793	Sprinkler
	Winegrapes	3,597	1.5	5,396	Drip
San Juan To	otal	5,350	2.24	11,999	
Shandon	Alfalfa	139	4.5	628	Sprinkler
	Citrus	19	2.3	43	Drip
	Deciduous	2	3.5	6	Drip
	Nursery	44	2.5	110	Drip
	Pasture	144	4.8	690	Sprinkler
	Table Grapes	1,114	3.5	3,898	Drip
	Vegetables	796	2.5	1,991	Sprinkler
	Winegrapes	5,011	1.5	7,517	Drip
Shandon To	otal	7,269	1.96	14,255	
Shandon-San Juan Total		12,619	2.08	26,254	

Crop	Applied Water	Crop Detail
Alfalfa	4.5	Alfalfa
CBD Hemp	1.5	Field grown CBD Hemp
Citrus	2.3	Avocados, grapefruits, lemons, oranges, olives, kiwis, pomegranates (non-deciduous)
Deciduous	3.5	Apple, apricot, berry, peach, nectarin, plum, fig, pistachio, persimmon, pear, quince
Nursery	2.5	Christmas trees, misc. nursery plants, flowers
Pasture	4.8	Misc. grasses, mixed pastures, sod/turf, sudangrass
Strawberries	2.3	Strawberries
Table Grapes	3.5	Table Grapes
Vegetables	2.5	Artichokes, beans, misc. vegetables, mushrooms, onions, peas, peppers, tomatoes
Winegrapes	1.5	Winegrapes

## Attachment No. 7 [For Item 10]

# [UNDERGROUND STORAGE SUPPLEMENT FOLLOWS THIS PAGE]

# Linda S. Adams Acting Secretary for Environmental Protection

# **State Water Resources Control Board**

# **Division of Water Rights**





APPLICATION NO. (Leave blank)

UNDERGROUND STORAGE SUPPLEMENT TO APPLICATION TO APPROPRIATE WATER BY PERMIT
State amount of water to be diverted to underground storage from each point of diversion in item 3b of form APP.
a. Maximum Rate of diversions (1)see attached (2) (3) cfs b. Maximum Annual Amount (1) 14,000 (2) (3) acre-feet
<ol><li>Describe any works used to divert to offstream spreading grounds or injection wells not identified in item 7 of form APP.</li></ol>
The diversion from Lake Nacimiento to the Applicant's groundwater recharge facilities and, if necessary, related conveyance and pumping facilities (the "Facilities") will be by way of the Nacimiento Water Project Pipeline
(the "Pipeline"). The Applicant does not intend to use injection wells in connection with this project.
3. Describe spreading grounds and identify its location and number of acres or location of upstream and downstream limits if onstream.  The Facilities will be situated at or near the Pipeline turnout in Huer Huero watershed. Applicant has not yet designed its Facilities; however, studies of the area have been conducted that confirm its suitability for
groundwater recharge. See attached.
4. State depth of groundwater table in spreading grounds or immediate vicinity: feet below ground surface on measured at a point located within the¼ of¼ of Section, T, R, B&M (see attached)
5. Give any historic maximum and or minimum depths to the groundwater table in the area.
Location_#1_Maximumfeet below ground surface on (date) (see attached) Location_#2_Maximumfeet below ground surface on(date) (see attached)
6. Describe proposed spreading operation.

Describe location, capacity and features of proposed pretreatment facilities and/or injected wells.

Due to the quality of the water, its intended use for irrigation, and the nature of project, Applicant does not have plans or intentions to use pretreatment facilities or injection wells.

- 8. Reference any available engineering reports, studies, or data on the aquifer involved. The Paso Robles Subbasin Groundwater Sustainability Plan; Paso Robles Subbasin First Annual Report (2017-2019); Paso Robles Basin Stormwater Capture and Recharge Feasibility Study (Applicant and Estrella-El Pomar-Creston Water District); The Paso Robles Basin Recharge Siting Feasibility Study for the Huer Huero Creek (SLO County Flood Control and Water Conservation District); Department of Water Resources Bulletin 118.
- 9. Describe underground reservoir and attach a map or sketch of its location. The underground reservoir is described in the sources referenced in Item 8 above.

The underground reservoir is described in the sources referenced in item 6 abov

Also, see attached map.

10. State estimated storage capacity of underground reservoir.

See attached excerpt from DWR's Bulletin 118. There is ample storage capacity to accommodate the amount of water that is the subject of this application.

11. Describe existing use of the underground storage reservoir and any proposed change in its use.

The Subbasin is heavily relied upon by municipalities for domestic and M&I use, and by agricultural users for irrigation.

Because of the lack of imported water projects, in most instances groundwater is the sole source of water supplies for water users in the Subbasin. Applicant is seeking to alleviate the strain on the Subbasin, which is critically overdrafted.

12. Describe the proposed method and location of measurement of water placed into and withdrawn from underground storage.

Applicant intends to use existing gages associated with the Pipeline to determine the amount of water delivered to the Facilities, and will calculate the rate of recharge to the Subbasin using proven technological methods. Applicant will use, and require its landowners and each of their designees to use, metering devices as a condition of recovery and use of water for irrigated agriculture that is the subject of this Application.

Additional copies of this form and water right information can be obtained at www.waterrights.ca.gov.

#### <u>Underground Storage Supplement Responses to Select Items</u>


#### ITEM 1

1.a: The Applicant seeks to store 12,000 acre feet of available surplus water in Lake Nacimiento, and at the conclusion of the Lake's recreation season (generally mid-September), divert such water into the Nacimiento Water Project Pipeline for delivery to Applicant's recharge Facilities to be located in the Paso Robles Area Subbasin. The Applicant also seeks to divert a separate, additional 2,000 acre feet of surplus water by direct diversion to the Facilities between January and April. The rate of diversion for the 12,000 acre feet is 32.8 cfs, and for the 2,000 acre feet is 32.8 cfs.

#### ITEM 3

The area that Applicant has identified for the location of its recharge Facilities is within the Huer Huero Creek watershed. GSI Water Solutions, Inc., conducted a study (see excerpts below) for the Applicant and the Estrella-El Pomar-Creston Water District of the viability of Huer Huero as a location for recharge activity. Among the study's conclusions is the following:

The areas along the more upstream locations of Huer Huero Creek have the best physical recharge properties in the Paso Robles Subbasin but with limited stormwater flows, since most of the existing surface water percolates into permeable soils connected to the underlying Alluvial Aquifer. It is therefore better suited for recharge of imported water.



## FINAL

Shandon-San Juan Water District and Estrella-El Pomar-Creston Water District

# Paso Robles Subbasin Stormwater Capture and Recharge Feasibility Study

December 30, 2020

Prepared by:

GSI Water Solutions, Inc.

5855 Capistrano Avenue, Suite C, Atascadero, CA 93422

a larger portion of the basin because it is located upgradient of the areas that are affected by chronic lowering of groundwater levels and because more water would move into the Paso Robles Formation.

Target Area 5, Target Area 5, in the upstream reaches of the Huer Huero Creek, has the best physical conditions to recharge stormwater. Because of this recharge potential, the natural flows occurring in Huer Huero Creek are already being recharged, leaving negligible additional naturally available stormwater. Although Target Area 5 is ideal for artificial recharge, the water source must be imported due to lack of natural flows. Target Area 5 has on average, for water year 2001 through 2016, an estimated surface water flow of 1,030 AFY, diversion potential of 60 AFY, streambed percolation of 1,220 AFY, and a depth to water of 70 ft bgs in 2005 (wet conditions) and 90 ft bgs in 2014 (dry conditions) (see Figures 9 and 16). The target area consists of NRCS Hydrologic Soil Group A with an estimated recharge rate 2.41 inches per hour (see Table 4) or 4.8 acre-ft/day per acre. The estimated annual potential diversions from 2001 through 2016 are shown in Figure 17, where most of the divertible flow is available during very wet years and no divertible flows are available in dry years. The HSPF modeled annual average diversion potential are 0 AFY, 630 AFY, and 0 AFY for average (2001), wet (2005), and dry (2014) hydrologic years, respectively. Inside Target Area 5 there is one active confidential private well and one active non-confidential public well. Recharge in this part of the basin would benefit a larger portion of the basin because it is located upgradient of the areas that are affected by chronic lowering of groundwater levels and because more water would move into the Paso Robles Formation, However, there is an insufficient quantity of natural stormwater flow. This area would be ideal for recharge if an imported source of water were available.

#### Conclusions

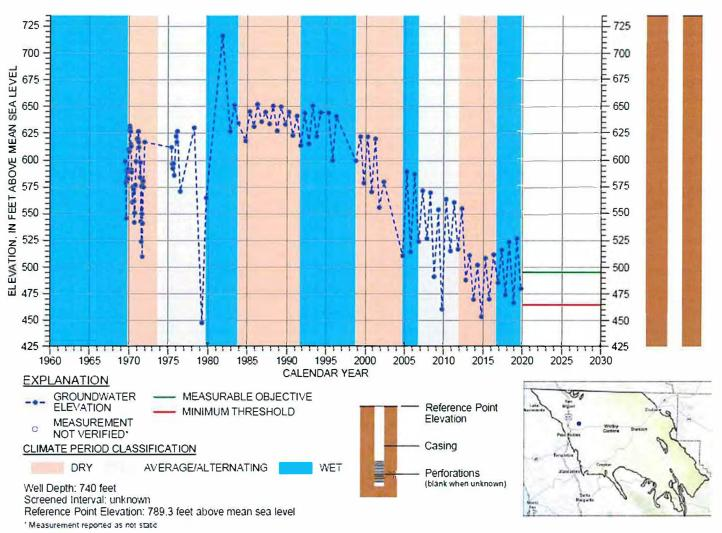
Based on comparative distribution modeling to determine the optimum recharge locations, considering land use, and quantifying the available stormwater in the Paso Robles Subbasin using the GSP model, the following conclusions can be drawn:

- The comparative distribution modeling of topographic slope, soil, and aquifer hydraulic conductivities, in general, delineates that the optimum recharge areas are located near river and creek drainages and toward the higher elevations in the eastern part of the basin, due to greater aquifer hydraulic conductivity.
- Based on the calibrated surface/groundwater GSP model results, capturable stormwater volumes increase in the downstream direction of the San Juan Creek and Estrella River, as the contributing watershed areas become larger. However, stormwater recharge at downgradient locations offer the least benefit to the rest of the basin.
- The areas along the more upstream locations of Huer Huero Creek have the best physical recharge
  properties in the Paso Robles Subbasin but with limited stormwater flows, since most of the existing
  surface water percolates into permeable soils connected to the underlying Alluvial Aquifer. It is therefore
  better suited for recharge of imported water.
- All of the five selected recharge target areas have soils classified as NRCS Hydrologic Soil Group A. NRCS
   A- soils are the most conducive soils for recharge with an estimated approximate infiltration rate of 2.41 inches/hour or 4.8 acre-ft/day per acre.
- Target Area 1 and 2 have the most available stormwater but lesser physical capacity to percolate water compared to the other target areas.
- Target Areas 3 and 4 have lesser available stormwater but have greater physical capacity to percolate water compared to Areas 1 and 2. The inverse is true compared to Target Area 5.

GSI Water Solutions, Inc. 12

## ITEM 4

The following information is from Appendix E of the *Paso Robles Subbasin First Annual Report (2017-2019)* for the Paso Basin GSP, and is derived from reports of a well located in the vicinity of the planned Facilities.

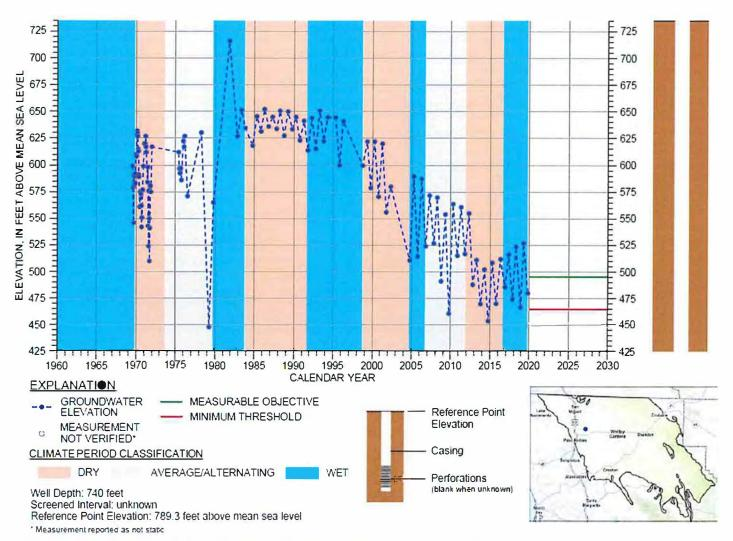


## HYDROGRAPH OF MEASURED GROUNDWATER ELEVATION FOR 26S/12E-14G01

PI.Portlandi824-Paso Robiesi001-GSP Annual ReportAnalysis Hydrographsi Grapher Annual Rpfi Hydr\_265\_12E-14G01.gdf

## ITEM 5 [Location #1]

The following information is from Appendix E of the *Paso Robles Subbasin First Annual Report (2017-2019)* for the Paso Basin GSP. The is the same attachment as the one used for Item 4, and represents groundwater elevations in the vicinity of the planned Facilities.

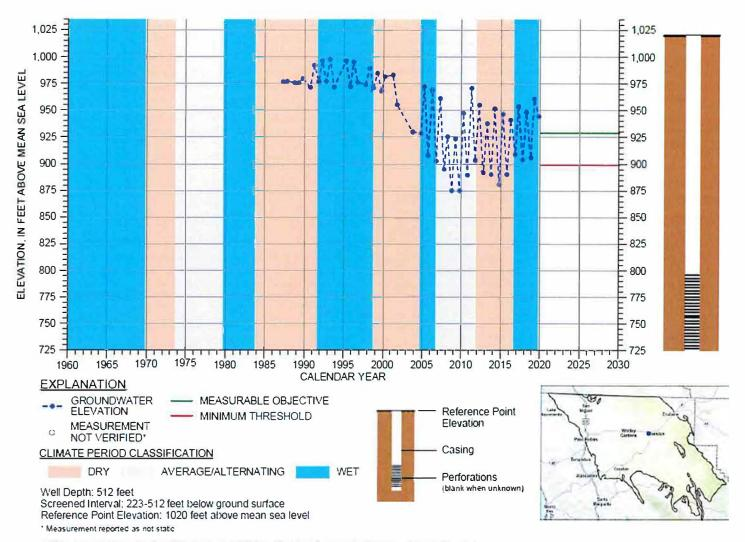


#### HYDROGRAPH OF MEASURED GROUNDWATER ELEVATION FOR 26S/12E-14G01

P.:Portland:624-Paso Robiesi001-GSP Annual ReportAnalysis:HydrographsiGrapherAnnual Rpt:Hydr\_265\_12E-14G01.gd

## ITEM 5 [Location #2]

The following information is from Appendix E of the *Paso Robles Subbasin First Annual Report (2017-2019)* for the Paso Basin GSP. It is derived from reports of a well located within the boundaries of the Shandon-San Juan Water District and is representative of groundwater elevations in a portion of the Place of Use identified in this application.



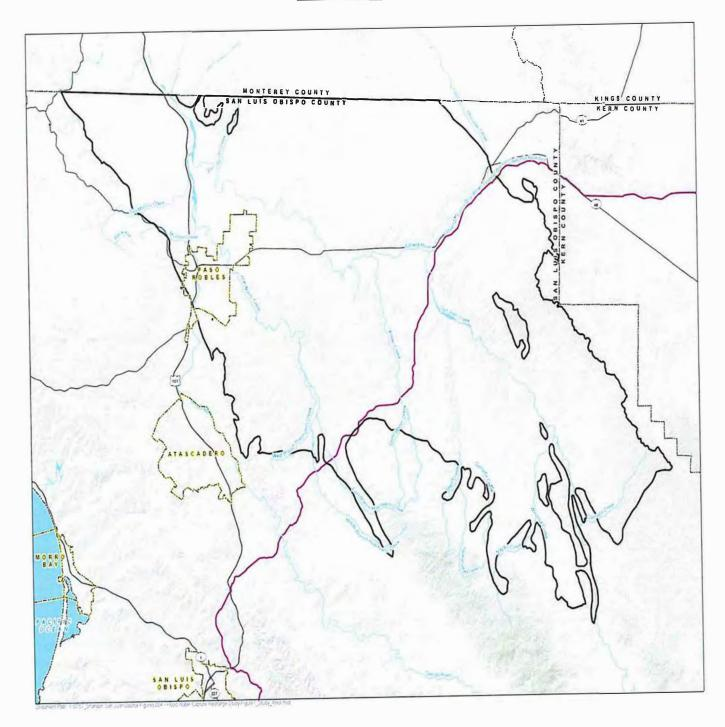
#### HYDROGRAPH OF MEASURED GROUNDWATER ELEVATION FOR 26S/15E-19E01

P. Portland 824-Paso Robies C01-GSP Annual Report Analysis Hydrographs: Grapher Annual Rpt Hydr\_26S\_1SE-19E01 grf

## Item 6

6. Applicant would deliver water stored in Lake Nacimiento to the Facility through the Pipeline, where Applicant would augment the Subbasin through direct recharge by percolation in the Facilities. Applicant, its landowners, or their designees, would later recover and use the recharged water within Applicant's boundaries on land overlying the Subbasin. Applicant intends to develop rules, regulations and policies for allocation and use of the imported water that is the subject of this application. Such policies would include (i) provisions for leave-behind to ensure that this project would not contribute to overdraft in the Subbasin, and (ii) provisions requiring the metering of recovery wells to monitor use of the water for irrigated agriculture.

<u>Item 9</u> (Basin Map)



## <u>Item 10</u>

## **Groundwater Storage**

Groundwater Storage Capacity. DWR (1958) estimated the storage capacity to be 3,000,000 af in the zone 100-feet below 1958 static levels. DWR (1975) estimated the total storage capacity at 6,800,000 af. A study by Fugro West (2001a) estimates the total capacity at more than 30,400,000 af. DWR (1975) estimated the usable capacity at 1,700,000 af.

## Attachment No. 8 [For Item 12]

Applicant intends to transport water through the Pipeline to its recharge facility, where water will be delivered to the Subbasin by direct recharge. The recharged water will be subsequently extracted and put to beneficial use within District boundaries.

Applicant will need to acquire fee title interest to, or easement rights on, the lands situated at the turnout for the Pipeline where Applicant expects to construct its recharge facility and, if necessary, related conveyance and pumping facilities, together with necessary access rights. Applicant would prefer to acquire these property interests through conventional purchases, but is prepared to exercise its condemnation rights under its enabling statute and California's Eminent Domain Law if necessary. In the case of property owned by another public agency or otherwise dedicated to a public use, Applicant will endeavor to negotiate common use agreements to accommodate the proposed recharge facilities and, if necessary, related conveyance and pumping facilities.

## Attachment No. 9 [For Item 21]




Photo along Nacimiento River immediately downstream from the proposed point of diversion, dated September 7, 2018.




Photo along Nacimiento River immediately upstream from the proposed point of diversion, dated September 7, 2018.



Photo of Lake Nacimiento, proposed diversion location, dated September 7, 2018.

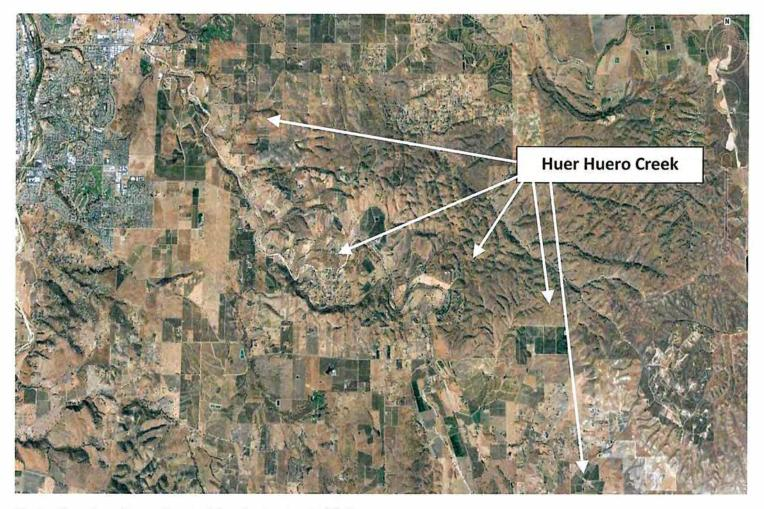


Photo along Huer Huero Creek, dated September 7, 2018.



Photo of District, proposed Place of Use.




Photo of District, proposed Place of Use.



Photo of District, proposed Place of Use.



Photo of District, proposed Place of Use.

## Attachment No. 9 [For Item 21]



Photo along Nacimiento River immediately downstream from the proposed point of diversion, dated September 7, 2018.



Photo along Nacimiento River immediately upstream from the proposed point of diversion, dated September 7, 2018.




Photo of Lake Nacimiento, proposed diversion location, dated September 7, 2018.

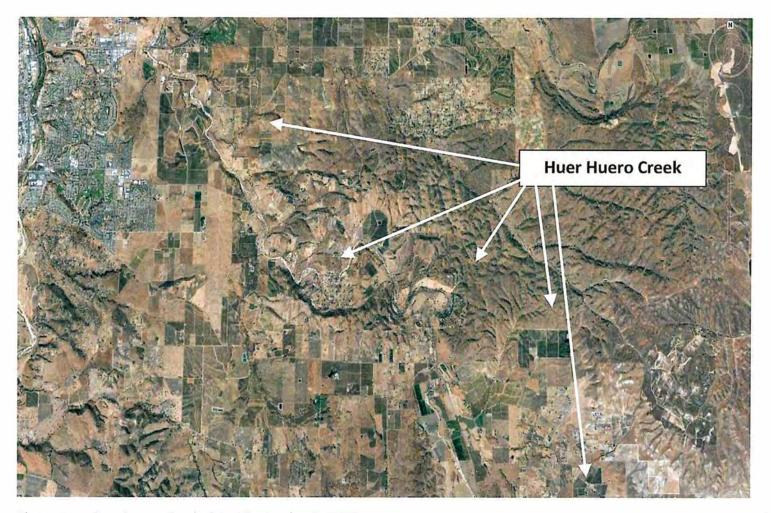


Photo along Huer Huero Creek, dated September 7, 2018.



Photo of District, proposed Place of Use.



Photo of District, proposed Place of Use.



Photo of District, proposed Place of Use.




Photo of District, proposed Place of Use.

#### TYPE OR PRINT IN BLACK INK (For instructions, see booklet: "How to File an Application to Appropriate Water in California")

## California Environmental Protection Agency

State Water Resources Control Board Division of Water Rights P.O. Box 2000, Sacramento, CA 95812-2000 Tel: (916) 341-5300 Fax: (916) 341-5400 www.waterboards.ca.gov/waterrights

APPL	ICATION	NO.	

## **APPLICATION TO APPROPRIATE WATER**

## 1. APPLICANT/AGENT

	APPLICANT	ASSIGNED AGENT (if any)
Name	Shandon-San Juan Water District	Michael Preszler
Mailing Address	P.O. Box 150	169 Parkshore Drive, Suite 110
City, State & Zip	Shandon, CA 93461	Folsom, CA 95630
Telephone	(805) 451-0841	(916) 542-7895
Fax	- Per p	
E-mail	wcunha@ssjwd.org	michael@zanjero-water.com

2.	OWNERSHIP INFORMATION (Please check type of ownership.)  Sole Owner Limited Liability Company (LLC) General Partnership* Limited Partnership* Business Trust Husband/Wife Co-Ownership Corporation Joint Venture X Other California Water District *Please identify the names, addresses and phone numbers of all partners.
3.	PROJECT DESCRIPTION (Provide a detailed description of your project, including, but not limited to, type of construction activity, area to be graded or excavated, and how the water will be used.) Add additional pages if needed and check box below and label as an attachment.
	This project is being undertaken by the Shandon-San Juan Water District. The purpose of the project is to augment groundwater supplies in the Paso Robles Area Subbasin (the "Subbasin")
	by transporting unappropriated water to the Subbasin that would normally pass through Santa
	Margarita Lake (the "Lake") during high flow events. The point of diversion would be situated
	in the Lake and the conveyance facility is likely to be a pipeline or canal (the "Conveyance") that
	Applicant plans to construct, own, operate and maintain. The water would be delivered to
	Groundwater recharge facilities (the "Facilities") situated within the Subbasin that
	Applicant will construct, own and operate. The water would be later recovered for agricultural use
	in the District by Applicant, its landowners and their designees. The need for the Facilities and
	the Conveyance is dependent on Applicant acquiring supplemental surface water supplies, and
	Such facilities have therefore not yet been designed or constructed.
	x For continuation, see Attachment No. 1

APP 06/2009

## 4. PURPOSE OF USE, DIVERSION/STORAGE AMOUNT AND SEASON

a. PURPOSE	DIRECT DIVERSION				STORAGE			
OF USE (irrigation,	AMOUNT		SEASON OF DIVERSION		AMOUNT	SEASON OF COLLECTION		
domestic, etc.)	Rate (cfs or gpd)*	Acre-feet per annum	Beginning date (month & day)	Ending date (month & day)	Acre-feet per annum	Beginning date (month & day)	Ending date (month & day)	
Agricultural Irrigation	98 cfs	14,000	Dec 1	July 1				
	Total afa	14,000		Total afa				

See Attachment No.	* If rate is less than 0.025 cubic feet per second (cfs),	use gallons per day (gpd).
		J p \Jp

- b. Total combined amount taken by direct diversion and storage during any one year will be 14,000 acre-feet.
- c. Reservoir storage is: \_\_\_ onstream \_\_ offstream \_x underground (If underground storage, attach Underground Storage Form.)
- d. County in which diversion is located: San Luis Obispo
- e. County in which water will be used: San Luis Obispo

## 5. SOURCES AND POINTS OF DIVERSION/REDIVERSION

n (POD)/Points of Rediversion (PORD):	
Margarita Lake, Salinas River	tributary to
thence to the Pacific Ocean	
	tributary to
thence	
	tributary to
thence	
	tributary to
thence	
	thence to the Pacific Ocean thence thence thence

If needed, attach additional pages, check box below and label attachment  $\underline{x}$  See Attachment No.  $\underline{2}$ 

b. State Planar and Public Land Survey Coordinate Description:

POD/ PORD #	CALIFORNIA COORDINATES (NAD 83)	ZONE	POINT IS WITHIN (40-acre subdivision)	SECTION	TOWN- SHIP	RANGE	BASE AND MERIDIAN
1	North 2,318,335 feet East 5,815,085 feet	5	NW ¼ of NW ¼	8	30S	14E	MD
			1/4 of 1/4				
			1/4 of 1/4				
			1/4 of 1/4				

If needed, attach additional pages, check box below and label attachment \_\_\_ See Attachment No.

c. Name of the post office most often used by those living near the proposed point(s) of diversion: Santa Margarita Post Office

#### 6. WATER AVAILABILITY

a.	Have you attached a water availability analysis for this project? _ YES x NO
	If NO, provide sufficient information to demonstrate that there is reasonable likelihood that
	unappropriated water is available for the proposed appropriation. If needed, attach additional
	pages, check box below and label attachment.

Water availability analysis is under development. Findings of a preliminary investigation are attached.

- x See Attachment No. 3
- b. Is your project located on a stream system declared to be fully appropriated by the State Water Resources Control Board (State Water Board) during your proposed season of diversion? \_YES x NO
- c. In an average year, does the stream dry up at any point downstream of your project? x YES \_ NO If YES, during which months? x Jan \_ Feb \_ Mar \_ Apr \_ May \_ Jun \_ Jul \_ Aug \_ Sep x Oct x Nov x Dec
- d. What alternate sources of water are available if a portion of your requested diversion season must be excluded because water is not available for appropriation? (e.g., percolating groundwater, purchased water, etc.) If needed, attach additional pages, check box below and label attachment Groundwater

See Attachment No.

## 7. PLACE OF USE

a. See attached maps

USE IS WITHIN	SECTION*	TOWNSHIP	RANGE	BASE & MERIDIAN	IF IRRIGATED	
(40-acre subdivision)					Acres	Presently cultivated?
1/4 of 1/4						_YES _NO
1/4 of 1/4						_YES _NO
1/4 of 1/4		NAT ORDER DESIGNATION			MATCO.	_YES _NO
1/4 of 1/4						_YES _NO
1/4 of 1/4			Walternam are all			_YES _NO
1/4 of 1/4						_YES _NO
1/4 of 1/4						_YES _NO
1/4 of 1/4		West West St.			Telle Park Standard & Adding dress	_YES _NO
				Total Acres:		

Please indicate if section is projected with a "(P)" following the section number.

^		IFAT	0011		
א	PRU.		SCH	<b>-:</b> ):	11 F

Project is: <u>x</u> proposed, _ partially complete or _ complete (Year completed	
Extent of completion: Project is in its planning phase.	
Estimated amount of time in years it will take for construction to be <u>completed: Seven year from</u> issuance of permit.	
Estimated amount of time in years it will take for water to be put to full beneficial use: Seven years is suance of permit	ars

<sup>&</sup>lt;u>X</u> See Attachment No. 4 Please provide the Assessor's Parcel Number(s) for the place of use: Place of use is the Shandon-San Juan Water District

## 9. JUSTIFICATION OF AMOUNTS REQUESTED

a.	<b><u>x</u></b> IRRIGATION:	Maximum are	ea to be	irrigated in	n any one y	year: <u>26,254</u>	acres.
----	-----------------------------	-------------	----------	--------------	-------------	---------------------	--------

CRO	ACRE	1		WATERUSE	SEASON OF WATER USE		
		IRRIGA (sprinklers, flo		(Acre- feet/Yr.)	Beginning date (month & day)	Ending da (month 8 day)	
See attachme	nt	Drip and Sprink	der	14,000	March 1	Nov 30	
					weeken the second		
See Attachm	ent No. <u>5</u>						
DOMES	TIC: Number of r	esidences to be s	erved:	Sepa	arately owned?		
_YES _N	O Number of pe	ople to be served y Area of domes					
Incidental of	domestic uses:	,					
-		(dust conti	rol area, number	and kind of domestic	animals, etc.)		
CTOCKV	MATERIALS Kind	of atack:		Marinarin	n mumah aw		
Describe ty	VATERING: Kind pe of operation:_	OI Stock			i number		
			(feedle	ot, dairy, range, etc.)			
_ RECRE	ATIONAL: Type	of recreation: _	FishingS	Swimming _ B	oating _ Other	-	
MUNICII							
POP List for 5-year is co	MAXIMUM	MONTH		ANNUAL USE			
	Population	Average daily use (gallons per capita)	Rate of diversion (cfs)	Average dail use (gallons per capita)	(per capita)	Total (acre-feet)	
	ron aranga sa						
	West of the second seco	endergy terminal processing (		The state of the s			
See Attachme	ent No.						
Month of m	aximum use durir	ng year:		_			
Month of m	inimum use durin	g year:	<del></del>				
	ONTROL: Area to ps protected:	be heat controlle		-	res		
Rate at whi	ch water is applie	d to use:		and end_	g	pm per ac	
TEAL PROJEC	tion season will b	(month and	day)	and end	(month a	nd day)	
	PROTECTION: A ps protected;	rea to be frost pro		r	net acres		
Rate at whi	ch water is applie	d to use:	gp	•			
The frost pr	otection season v	vill begin	nth & day)	and end	nonth & day)		
INDUST	RIAL: Type of ind	·	uay)	(11		<u> </u>	

55 of 102

i MININO Nature of	S: Name of the c the mine: Type of	laim:	milling	Mineral(s	) t	D Pa o After	atented [ be r use, the	O Unpatente mined: processin water will b
discharge  ¼ of	ed into	, T				(v	watercours B. & M.	e)
Maximum being ger Electrical	ER: Total head to flow through the nerated by the wo capacity (hp x 0.74 the water will be 4 of1/4 of Sec.	penstoc rks (cfs x fa 46 x effici	k: all + 8.8): ency):	_cfs Maximu kilow	atts at:	%	efficiency	
kFISH AI	ND WILDLIFE PR will be preserved	RESERVA	ATION AND/O	R ENHANCE	EMENT: L	_ist spec	cific speci	
Dasis for	Describe use:determination of a	amount c	of water neede	d:				
	N AND DISTRII							
a. Diversior	n will be by gravity		ins of: <u>Inflow ii</u> ipe in unobstrud			oh dam	siphon we	eir gate etc.)
b. Diversion	n will be by pump	ing from:	See Attachm	ent No. 1				
	scharge rate: ficiency:		cfs orgp	(sump, of od Horsep				etc)
c. Conduit 1	from diversion poi	int to first	lateral or to o	ffstream stor	age rese	rvoir:		T 0.5.4.0175
(pipe or	MATERIAL (type of pipe channel linir	or	CROSS-SECTION LE (pipe diameter, or ditch depth and		(feet)	LIFT	OR FALL	(cfs, gpd o
channel)	channel linir indicate if pi is buried or no	pe	or ditch dep top and botto (inches or	m width)		feet	+ or -	gpm)
	*		187					
_ See Attach	nment No							· · · · · · · · · · · · · · · · · · ·
d. Storage	reservoirs: (For u	ındergro	und storage, c	omplete and	attach ur	ndergrou	und storag	ge form)
RESERVOIR	DAM		300 COVANIA		RESERVOIR		R	
NAME OR	Vertical height from downstream toe of slope to spillway level (feet)  Construction material		•			rface when acres)	Capacity (acre-feet	Maximum water depth (feet)
NUMBER	(feet)			· · · · · · · · · · · · · · · · · · ·	Control of the second	***************************************		-

RESERVOIR	OUTLET PIPE							
NAME OR NUMBER	Diameter in inches	Length in feet	Fall: Vertical distance between entrance and exit of outlet pipe in feet	Head: Vertical distance from spillway to entrance of outlet pipe in feet	Dead Storage: Storage below entrance of outlet pipe in acre-feet			
				- Term on the description of the second				
_ See Attachm	ent No	Sister State of the Control of the C		7: 1000m/mine mizaliniza				
to off-strear Pumping	m storage v jGravity TION AND	vill be	cfs. Diversion to	t of diversion, the maximu offstream storage will be				
				d other water conservation				
				ive use, including San Luis	and the same of th			
	Offset Ordinance. Typical irrigation methods used within the District include drip irrigation and							
water users v	vithin the Di	strict routi	nely monitor soil moisture	e content to ensure optimul	m crop conditions.			
are not wast Applicant will require lando subject of this	ing water? use meterion wners and s Application	_ Weir ng devices designees n to install	X Meter Periodic sames to measure water in the who recover and benefice	thin the limits of your water pling _ Other (describe) Conveyance. Applicant we cially use for irrigation the version of the policies.	ill install, and will vater that is the			
Paso basin C	oor and ap	piicabie D	istrict rules, regulations at	na policies.				
12. RIGHT OF A	CCESS							
_YES <u>x</u> i	NO			be diverted, transported a				
				ritten authorization allowin	~			
taken to obt	tain access	:		downers and state what st roposed Conveyance and i				
		er will be ι	ised by Applicant and App	plicant's landowners within	District boundaries			
x See Attachme	ent No7							
a. Do you claim _ YES <u>x</u> No If YES, pleas	n an existing O se specify:	g right for _ Riparia	ın _ Pre-1914 _ Re	he water sought by this apegistration Permit	•			
b. For each exi	sting right o	claimed, s within qu		irst use, purpose, season Include number of registra				

See Attachment No.

<ul> <li>c. List any related applications, registrations, permits, or licenses located in the proposed place of use or that utilize the same point(s) of diversion.</li> <li>Permit No. 005882</li> </ul>	
_ See Attachment No	
14. OTHER SOURCES OF WATER  Are you presently using, or do you intend to use, purchased water or water supplied by contract in connection with this project? _ Yes x No If yes, please explain:	
15. MAP REQUIREMENTS	
The Division cannot process your application without accurate information showing the source of water and location of water use. You must include a map with this application form that clearly indicates the quarter/quarter, section, township, range, and meridian of (1) the proposed points of diversion and (2) the place of use. A copy of a U.S.G.S. quadrangle/topographic map of your project area is preferred, and can be obtained from sporting goods stores or through the Internet at http://topomaps.usgs.gov. A certified engineering map is required when (1) appropriating more than three cubic feet per second by direct diversion, (2) constructing a dam which will be under the jurisdiction of the Division of Safety of Dams, (3) creating a reservoir with a surface area in excess of ten acres or (4) appropriating more than 1,000 acre-feet per annum by underground storage. See the instruction booklet for more information.  **See Attachment No. No. 2 for Item 5**	
ENVIRONMENTAL INFORMATION	
Note: Before a water right permit may be issued for your project, the State Water Board must consider the information contained in an environmental document prepared in compliance with the California Environmental Quality Act (CEQA). This form is not a CEQA document. If a CEQA document has not yet been prepared for your project, a determination must be made of who is responsible for its preparation. If the State Water Board is determined to be responsible for preparing the CEQA document, the applicant will be required to pay all costs associated with the environmental evaluation and preparation of the required documents. Please answer the following questions to the best of your ability and submit with this application any studies that have been conducted regarding the environmental evaluation of your project.	ļ
16. COUNTY PERMITS	
a. Contact your county planning or public works department and provide the following information:      Date of contact:	
Person contacted:Date of contact:Department: Planning and Community DevelopmentTelephone: County Zoning Designation:	-
Are any county permits required for your project? <u>x</u> YES _ NO If YES, check appropriate box below: _ Grading permit _ Use permit _ Watercourse _ Obstruction permit _ Change of zoning _ General plan change <u>x</u> Other (explain): Applicant will need to secure entitlements for the Conveyance alignment, and possibly others, which _ District will be able to identify with particularity when the necessary permits are discerned. Applicant w provide such information as it becomes available.	ill
<ul> <li>b. Have you obtained any of the required permits described above? _ YES x NO</li> <li>If YES, provide a complete copy of each permit obtained.</li> <li>_ See Attachment No</li> </ul>	

17	STATE/EEDERAL	DEDMITS AN	ND REQUIREMENTS
11.	SIAIC/CCUCKAL	FERIVILIA AL	ALL REGULREIME IA LO

	a.	a. Check any additional state or federal permits required for your project:  _Federal Energy Regulatory Commission _ U.S. Forest Service _ U.S. Bureau of Land Management x U.S. Corps of Engineers _ U.S. Natural Res. Conservation Service _ Calif. Dept. of Fish and Game _ State Lands Commission _ Calif. Dept. of Water Resources (Div. o Safety of Dams) _ Calif. Coastal Commission _ State Reclamation Board _ Other (specify)  _US Fish & Wildlife Service _ State Historic Preservation Office _ Regional Water Quality Control E See Attachment 8. Otherwise, none that the District has identified as of the date of filing this Applica Applicant will provide this information as the project proceeds through its planning phase.							
	b.	For each agency from which a permit is required, provide the following information:							
		AGENCY	PERMIT TYPE	PERSON(S) CONTACTED	CONTACT DATE	TELEPHONE NO.			
	L	x See Attachme	ent No. <u>8</u>		L				
	<ul> <li>c. Does your proposed project involve any construction or grading-related activity that has significantly altered or would significantly alter the bed, bank, or riparian habitat of any stream of take? X YES _ NO If YES, explain:</li></ul>								
		See Attachme			10	·			
	b.	-		nia Department of Fish an elephone number and dat		ng your project?			
18.	a.	_YES x NO	nia public agend	y prepared an environme					
	b.			est environmental docume by the California public a					
	C.	<ul> <li>X The applicant</li> <li>I expect that</li> <li>I expect that</li> <li>environmental d</li> <li>See Attachme</li> <li>Note: When of determination</li> </ul>	is a California pathe State Water a California publicoument.* Publicant No.  completed, submit of or notice of exercises.	and explain below, if necoublic agency and will be Board will be preparing the lic agency other than the polic agency:  a copy of the final environment of the State Water Board on the State Water	preparing the envine environmental State Water Boar ental document (in pard, Division of Water Board, Division of Water B	document.** rd will be preparing the cluding notice of ater Rights and proof of			
			ents are submitted		2				

\*\* <u>Note:</u> CEQA requires that the State Water Board, as Lead Agency, prepare the environmental document. The information contained in the environmental document must be developed by the applicant and at the applicant's expense under the direction of the State Water Board, Division of Water Rights.

59 of 102

ıy.	VV	ASTERVASTER
		Will your project, during construction or operation, (1) generate waste or wastewater containing such things as sewage, industrial chemicals, metals, or agricultural chemicals, or (2) cause erosion, turbidity or sedimentation? XYES NO If YES, or you are unsure of your answer, explain below and contact your local Regional Water Quality Control Board for the following information (See instruction booklet for address and telephone no.):  Potential for construction-related sediment might occur as a result of construction of the proposed Conveyance and recharge Facilities. Mitigation will be incorporated into the construction methods to reduce impacts.
	_	See Attachment No.
	b.	Will a waste discharge permit be required for your project? _ YES <u>x</u> NO  Person <u>contacted:</u>
		What method of treatment and disposal will be used?  Applicant is not aware of the methods and treatment of disposal, or what the extent of the nature of the waste will be. As the project progresses through the planning phase, Applicant will update this information See Attachment No.
20.	ΑI	RCHEOLOGY
		Have any archeological reports been prepared on this project?YES _x NO Will you be preparing an archeological report to satisfy another public agency?YES _x NO Do you know of any archeological or historic sites located within the general project area?YES _x NO If YES, explain:Applicant is not aware at this time of any archaeological or historical sites located within the Project area. Applicant will prepare such reports as may be necessary if archaeological or historical sites are identified.
		_ See Attachment No
21.	E	Attach two_complete sets of color photographs, clearly dated and labeled, showing the vegetation that exists at the following three locations:  Along the stream channel immediately downstream from the proposed point(s) of diversion.

## 21

- \_ Along the stream channel immediately upstream from the proposed point(s) of diversion.
- At the place(s) where the water is to be used. <u>x</u> See Attachment No. <u>9</u>

## SUBMITTAL FEES

Calculate your application filing fee using the "Water Right Fee Schedule Summary" that was enclosed in the application packet. The "Water Right Fee Schedule Summary" can also be viewed at the Division of Water Rights' website (www.waterrights.ca.gov).

A check for the application filing fee, payable to the "Division of Water Rights" and an \$850 check for the Streamflow Protection Standards review fee [Pub. Resources Code § 10005(a)], payable to the "California Department of Fish and Game," must accompany this application. All applicable fees are required at the time of filing. If the application fees are not received, your application will not be accepted and will be returned to you. Please check the fee schedule for any fee changes prior to submitting the application.

## **DECLARATION AND SIGNATURE**

I declare under penalty of perjury that all information provided is true and correct to the best of my knowledge and belief. I authorize my agent, if I have designated one above, to act on my behalf regarding this water right application.

| Resident | Stock | S

Signature of Co-Applicant (if any)

Title or Relationship

Date

Applications that are not completely filled out and/or do not have the appropriate fees will not be accepted. In the event that the Division has to return the application because it is incomplete, a portion of the application submittal fee will be charged for the initial

## "APPLICATION TO APPROPRIATE WATER" CHECKLIST

Before you submit your application, be sure to:

- D Answer each question completely.
- D Number, label and include all necessary attachments.
- D Include a legible map that meets the requirements discussed in the instruction booklet.
- D Include the Water Availability Analysis or sufficient information to demonstrate that there is reasonable likelihood that unappropriated water is available for the proposed appropriation.
- D Include two complete sets of color photographs of the project site.
- D Enclose a check for the required fee, payable to the Division of Water Rights.
- D Enclose an \$850 check for the Streamflow Protection Standards review fee, payable to the Department of Fish and Game.
- D Sign and date the application.

Send the original and one copy of the entire application to:

State Water Resources Control Board Division of Water Rights P.O. Box 2000 Sacramento, CA 95812-2000

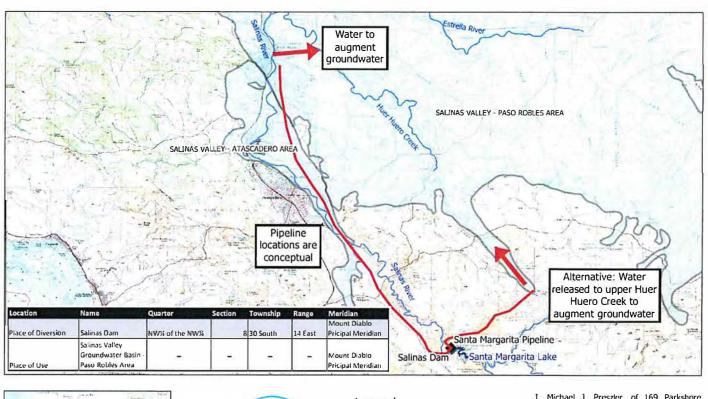
#### Attachment No. 1 [for Item 3]

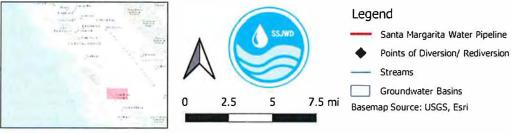
It will likely be necessary for Applicant to construct pumping facilities in connection with the Conveyance to provide for the transport of water from the Conveyance to the recharge facilities. The specifics of this portion of the project, in particular the capacity of any pumping facilities that might be necessary, is not yet known. Applicant will provide this information as this project proceeds through its planning phase and as such information becomes available.

#### Attachment No. 2 [for Item 5]

#### POD Map

Map 2: Points of Diversion from Santa Margarita Lake





I, Michael J. Preszler, of 169 Parkshore Drive, Suite 110, Folsom, California do hereby certify that this map was prepared by me on Jan 12, 2021 and that it correctly represents the project described in the accompanying application and shows the location of the rivers and streams in the immediate vicinity.

Michael J. Preszler, California Civil Engineer Certificate No. C55133 exp 6/30/22

#### Attachment No. 3 [for Item 6]

The San Luis Obispo County Flood Control and Water Conservation District (SLOFCWCD) operates Santa Margarita Lake, also called Salinas Reservoir, under a lease from the U.S. Army Corps of Engineers. The reservoir is operated to supply water to the City of San Luis Obispo (City). Santa Margarita Lake has a capacity of 23,843 AF and is located on the upper reach of the Salinas River. The Salinas River at Santa Margarita Lake is not deemed fully appropriated seasonally or year around.

The City has a water right permit for 45,000 AF of storage at Santa Margarita Lake. The City's water right permit also includes 12.4 Cubic-Feet per Second (CFS) of direction diversion year around. This Application requests the appropriation of additional available Salinas River water to be diverted by direct diversion at Santa Margarita Lake to be taken and conveyed to the Paso Subbasin.

Direct Diversion: The direct diversion right sought under this Application will allow diversion of water that would otherwise spill from Santa Margarita Lake to be directly diverted and conveyed to the Paso Subbasin. This will occur during high flow events where flood releases are made from Santa Margarita Lake to avoid spill or when the reservoir is spilling. This unappropriated water is currently released (spilled) down the Salinas River in high volumes, during high flow events during periods of strong precipitation.

#### **Water Availability Evaluation Approach**

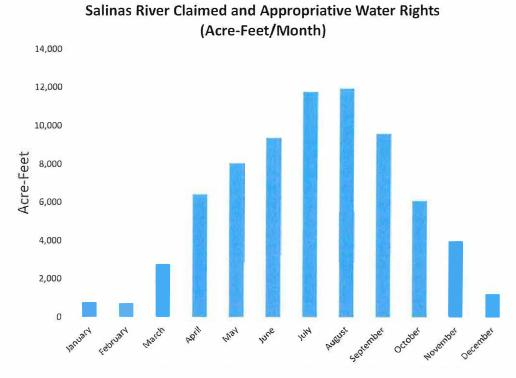
An analysis was carried out to identify and quantify the potential amount of water that could be available for appropriation under this Application. In order to accomplish this task, detailed review of the operation of Santa Margarita Lake from 1994 through 2019 was conducted.

The general approach to the evaluation was as follows:

- ✓ Review detailed Santa Margarita Lake operational strategies and information for the period 1994-2019.
- ✓ Determine times and amounts of water that can be diverted from Santa Margarita Lake during high flow events when releases are being made from the reservoir during spill events or in anticipation of spill.
- ✓ New conveyance facilities will be required to convey water from Santa Margarita Lake to the Paso Subbasin. The design and performance of this new conveyance is not finalized at this time. This analysis considers a diversion capacity of 100 cfs.

#### Water Availability Analysis

Downstream senior water right holders were inventoried and summarized. There are about 270 claimed riparian and Pre-1914 right holders and about 13 Appropriative water right holders included on the SWRCB Electronic Water Rights Information Management System database. Water right reports were reviewed and summarized to obtain an estimate of downstream water right claims and appropriations. The figure below shows a summary of the amount of water from the Salinas River under claimed and appropriative water rights.



Summary of Water Right Claims and Appropriations on the Salinas River

Preliminary findings outlined here confirm that water is available for appropriation. A detailed evaluation to affirm that no injury to senior water right holders will occur will be included in full Water Availability Analysis to be developed in support of this Application.

#### Direct Diversion Right:

When considering the availability of water under high flow events, spill tends to occur during January through May from Santa Margarita Lake. This tends not to be the time when downstream users are taking significant water, thereby minimizing the potential for a new appropriation to cause injury to a downstream user. Additionally, during reservoir spill conditions when direct diversion would be available, high flows along the Salinas River would likely meet demands of all downstream senior water right holders as demands would be minimized and supply would be enhanced.

Daily operational information was reviewed to identify and calculate the volume of water that could be diverted from Santa Margarita Lake during times of spill and releases in anticipation of spill. During water years 1994 through 2019, Santa Margarita Lake spilled during 12 of 26 years, or 46% of the years (see table below). Annual unappropriated water available under direction diversion during spill years were evaluated. A diversion capacity of 100 cfs was selected as both feasible and able to capture much water available during times of spill. At a diversion rate of 100 cfs, water availability ranges from 0 in many years to over 20,000 in year 1998. The average annual direct diversion water available using a 100 cfs diversion capacity from Santa Margarita Lake is about 4,000 AF for the 1994 – 2019 study period.

#### Direct Diversion Water Available from Santa Margarita Lake

Water Year	Total Spill (AF)	Supplemental Water Available (AF)	
1994	0	0	
1995	66,450	14,000*	
1996	12,365	6,129	
1997	54,122	10,437	
1998	105,594	14,000*	
1999	0	0	
2000	967	967	
2001	9,425	2,452	
2002	0	0	
2003	0	0	
2004	0	0	
2005	29,150	9,459	
2006	35,271	7,456	
2007	0	0	
2008	0	0	
2009	0	0	
2010	7,742	4,334	
2011	51,578	14,000*	
2012	0	0	
2013	0	0	
2014	0	0	
2015	0	0	
2016	0	0	
2017	28,963	7,776	
2018	0	0	
2019	49,479	11,523	
Average	17,350	3,944	

<sup>\*</sup> Limited to 14,000 AF annually

The maximum single year water availability, annual range of annual availability, direct diversion rate, conveyance size and potential costs were considered in determining the amount of water sought under this Application. The direct diversion sought under this Application is 14,000 AF.

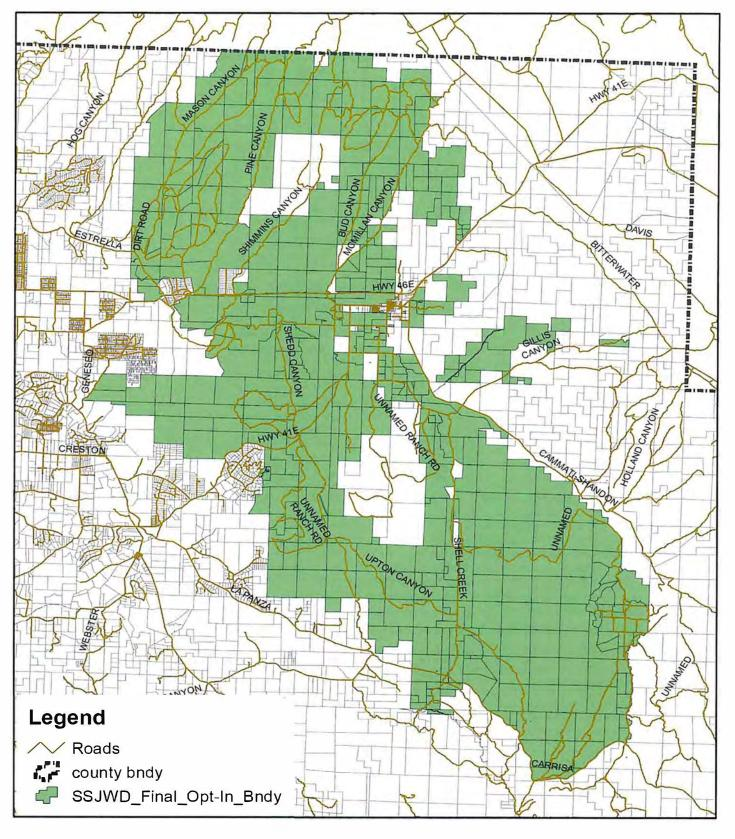
#### **Water Available Summary**

An estimate of the amount of water available for appropriation from Santa Margarita Lake was evaluated. A summary of water availability and water sought under this Application is shown in the table below.

#### Estimated Water Available from Santa Margarita Lake

Source	Direct Diversion	Estimate of Water Availability (AF/Year)
Santa Margarita Lake	Estimated Average Annual	3,944
	Maximum Year	14,000

# Attachment No. 4 [For Item 7] POU MAP Shandon-San Juan Water District



#### Attachment No. 5 [For Item 9]

Subbasin	CropDesig	Acres	Crop Duty	AF/Year	Method
San Juan	Alfalfa	465	4.5	2,094	Sprinkler
	Citrus	8	2.3	18	Drip
	Pasture	562	4.8	2,698	Sprinkler
	Vegetables	717	2.5	1,793	Sprinkler
	Winegrapes	3,597	1.5	5,396	Drip
San Juan To	otal	5,350	2.24	11,999	
Shandon	Alfalfa	139	4.5	628	Sprinkler
	Citrus	19	2.3	43	Drip
	Deciduous	2	3.5	6	Drip
	Nursery	44	2.5	110	Drip
	Pasture	144	4.8	690 Sprink	Sprinkler
	Table Grapes	1,114	3.5	3,898	Drip
	Vegetables	796	2.5	1,991	Sprinkler
	Winegrapes	5,011	1.5	7,517	Drip
Shandon To	otal	7,269	1.96	14,255	
Shandon-Sa	an Juan Total	12,619	2.08	26,254	

Crop	Applied Water	Crop Detail
Alfalfa	4.5	Alfalfa
CBD Hemp	1.5	Field grown C3D Hemp
Citrus	2.3	Avocados, grapefruits, lemons, oranges, olives, kiwis, pomegranates (non-deciduous)
Deciduous	3.5	Apple, apricot, berry, peach, nectarin, plum, fig, pistachio, persimmon, pear, quince
Nursery	2.5	Christmas trees, misc. nursery plants, flowers
Pasture	4.8	Misc. grasses, mixed pastures, sod/turf, sudangrass
Strawberries	2.3	Strawberries
Table Grapes	3.5	Table Grapes
Vegetables	2.5	Artichokes, beans, misc. vegetables, mushrooms, onions, peas, peppers, tomatoes
Winegrapes	1.5	Winegrapes

# Attachment No. 6 [For Item 10] [UNDERGROUND STORAGE SUPPLEMENT FOLLOWS THIS PAGE]

# Linda S. Adams Acting Secretary for Environmental Protection

### **State Water Resources Control Board**

Division of Water Rights
1001 | Street • Sacramento, California 95814• (916) 341-5300 Mailing Address: P.O. Box 2000 • Sacramento, California • 95812-2000 FAX (916) 341-5400 • http://www.waterboards.ca.gov/waterrights



APPLICATION NO.	
	(Leave blank)

#### **UNDERGROUND STORAGE SUPPLEMENT** TO APPLICATION TO APPROPRIATE WATER BY PERMIT

State amount of water to be diverted to underground storage from each point of diversion in item 3b of form APP.
a. Maximum Rate of diversions (1)see attached (2) (3) cfs b. Maximum Annual Amount (1) 14,000 (2) (3) acre-feet
<ol><li>Describe any works used to divert to offstream spreading grounds or injection wells not identified in item 7 of form APP.</li></ol>
The diversion from Santa Margarita Lake to the Applicant's groundwater recharge facilities and, if necessary,
related pumping facilities (the "Facilities") will be by way of a pipeline or canal that Applicant will construct, own
and operate. Applicant does not intend to use injection wells in connection with this project.
<ol> <li>Describe spreading grounds and identify its location and number of acres or location of upstream and downstream limits if onstream.</li> <li>The Facilities will be situated in the Huer Huero watershed, within the Subbasin. Applicant has not yet designed</li> </ol>
its Facilities; however, studies of the area have been conducted that confirm its suitability for
groundwater recharge. See attached.
4. State depth of groundwater table in spreading grounds or immediate vicinity: feet below ground surface on measured at a point located within the¼ of¼ of Section, T, R, B&M (see attached)
5. Give any historic maximum and or minimum depths to the groundwater table in the area.
Location #1 Maximum feet below ground surface on (date) (see attached)  Location #2 Maximum feet below ground surface on (date) (see attached)
6. Describe proposed spreading operation. See attached

Describe location, capacity and features of proposed pretreatment facilities and/or injected wells.

Due to the quality of the water, its intended use for irrigation, and the nature of project, Applicant does not have plans or intentions to use pretreatment facilities or injection wells.

- 8. Reference any available engineering reports, studies, or data on the aquifer involved. The Paso Robles Subbasin Groundwater Sustainability Plan; Paso Robles Subbasin First Annual Report (2017-2019); Paso Robles Basin Stormwater Capture and Recharge Feasibility Study (Applicant and Estrella-El Pomar-Creston Water District); The Paso Robles Basin Recharge Siting Feasibility Study for the Huer Huero Creek (SLO County Flood Control and Water Conservation District); Department of Water Resources Bulletin 118.
- 9. Describe underground reservoir and attach a map or sketch of its location. The underground reservoir is described in the sources referenced in Item 8 above.

Also, see attached Map.

10. State estimated storage capacity of underground reservoir.

See attached excerpt from DWR's Bulletin 118. There is ample storage capacity to accommodate the amount of water that is the subject of this application.

11. Describe existing use of the underground storage reservoir and any proposed change in its use.

The Basin is heavily relied upon by municipalities for domestic and M&I use, and by agricultural users for irrigation.

Because of the lack of imported water projects, in most instances groundwater is the sole source of water supplies for water users in the Subbasin. Applicant is seeking to alleviate the strain on the Subbasin, which is critically overdrafted.

12. Describe the proposed method and location of measurement of water placed into and withdrawn from underground storage.

Applicant intends to meter the water delivered to the Facilities through the proposed conveyance, and will calculate the rate of recharge to the Subbasin using proven technological methods. Applicant will use, and will require its landowners and each of their designees to use, metering devices as a condition of recovery and use of water for irrigated agriculture that is the subject of this Application.

Additional copies of this form and water right information can be obtained at www.waterrights.ca.gov.

#### <u>Underground Storage Supplement Responses to Select Items</u>


#### ITEM 1

1.a: The Applicant seeks to divert up to 14,000 acre feet of available surplus water in Santa Margarita Lake through a pipeline or canal that Applicant will construct, own and operate, for delivery to Applicant's recharge Facilities to be located within the Subbasin. The rate of diversion for the 14,000 acre feet will be 98 cfs.

#### ITEM 3

The area that Applicant has identified for the location of its recharge Facilities is within the Huer Huero Creek watershed. GSI Water Solutions, Inc., conducted a study (see excerpts below) for the Applicant and the Estrella-EI Pomar-Creston Water District of the viability of Huer Huero as a location for recharge activity. Among the study's conclusions is the following:

The areas along the more upstream locations of Huer Huero Creek have the best physical recharge properties in the Paso Robles Subbasin but with limited stormwater flows, since most of the existing surface water percolates into permeable soils connected to the underlying Alluvial Aquifer. It is therefore better suited for recharge of imported water.



#### FINAL

Shandon-San Juan Water District and Estrella-El Pomar-Creston Water District

# Paso Robles Subbasin Stormwater Capture and Recharge Feasibility Study

December 30, 2020

Prepared by:

GSI Water Solutions, Inc.

5855 Capistrano Avenue, Suite C. Atascadero, CA 93422

a larger portion of the basin because it is located upgradient of the areas that are affected by chronic lowering of groundwater levels and because more water would move into the Paso Robles Formation.

Target Area 5, Target Area 5, in the upstream reaches of the Huer Huero Creek, has the best physical conditions to recharge stormwater. Because of this recharge potential, the natural flows occurring in Huer Huero Creek are already being recharged, leaving negligible additional naturally available stormwater. Although Target Area 5 is ideal for artificial recharge, the water source must be imported due to lack of natural flows. Target Area 5 has on average, for water year 2001 through 2016, an estimated surface water flow of 1,030 AFY, diversion potential of 60 AFY, streambed percolation of 1,220 AFY, and a depth to water of 70 ft bgs in 2005 (wet conditions) and 90 ft bgs in 2014 (dry conditions) (see Figures 9 and 16). The target area consists of NRCS Hydrologic Soil Group A with an estimated recharge rate 2.41 inches per hour (see Table 4). or 4.8 acre-ft/day per acre. The estimated annual potential diversions from 2001 through 2016 are shown in Figure 17, where most of the divertible flow is available during very wet years and no divertible flows are available in dry years. The HSPF modeled annual average diversion potential are 0 AFY, 630 AFY, and 0 AFY for average (2001), wet (2005), and dry (2014) hydrologic years, respectively. Inside Target Area 5 there is one active confidential private well and one active non-confidential public well. Recharge in this part of the basin would benefit a larger portion of the basin because it is located upgradient of the areas that are affected by chronic lowering of groundwater levels and because more water would move into the Paso Robles Formation, However, there is an insufficient quantity of natural stormwater flow. This area would be ideal for recharge if an imported source of water were available.

#### Conclusions

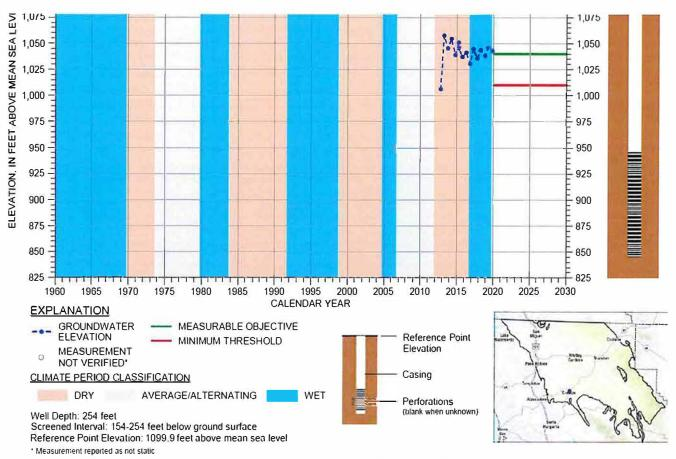
Based on comparative distribution modeling to determine the optimum recharge locations, considering land use, and quantifying the available stormwater in the Paso Robles Subbasin using the GSP model, the following conclusions can be drawn:

- The comparative distribution modeling of topographic slope, soil, and aquifer hydraulic conductivities, in
  general, delineates that the optimum recharge areas are located near river and creek drainages and
  toward the higher elevations in the eastern part of the basin, due to greater aquifer hydraulic conductivity.
- Based on the calibrated surface/groundwater GSP model results, capturable stormwater volumes
  increase in the downstream direction of the San Juan Creek and Estrella River, as the contributing
  watershed areas become larger, However, stormwater recharge at downgradient locations offer the least
  benefit to the rest of the basin.
- The areas along the more upstream locations of Huer Huero Creek have the best physical recharge
  properties in the Paso Robles Subbasin but with limited stormwater flows, since most of the existing
  surface water percolates into permeable soils connected to the underlying Alluvial Aquifer. It is therefore
  better suited for recharge of imported water.
- All of the five selected recharge target areas have soils classified as NRCS Hydrologic Soil Group A. NRCS
   A- soils are the most conducive soils for recharge with an estimated approximate infiltration rate of 2.41 inches/hour or 4.8 acre-ft/day per acre.
- Target Area 1 and 2 have the most available stormwater but lesser physical capacity to percolate water compared to the other target areas.
- Target Areas 3 and 4 have lesser available stormwater but have greater physical capacity to percolate water compared to Areas 1 and 2. The inverse is true compared to Target Area 5.

GSI Water Solutions, Inc. 12

### ITEM 4 [Alternative #1]

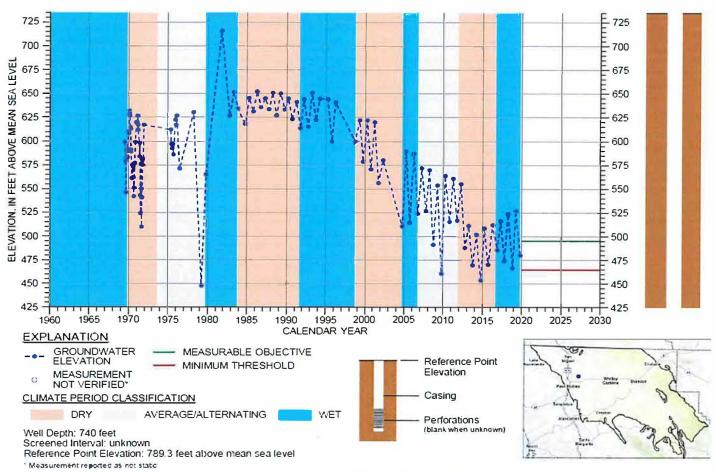
The following information are from Appendix E of the *Paso Robles Subbasin First Annual Report (2017-2019)* for the Paso Basin GSP, and are derived from reports of wells located in the vicinity of the alternative locations for the planned Facilities.



#### HYDROGRAPH OF MEASURED GROUNDWATER ELEVATION FOR 28S/13E-01B01

 $PiPortland i 224-Pase Robles i 001-GSP\ Annual\ Report Analysis i Hydrographs i Grapher Annual\ Rpt Hydr\_285\_13E-01B01.gdt$ 

ITEM 4 [Alternative #2]

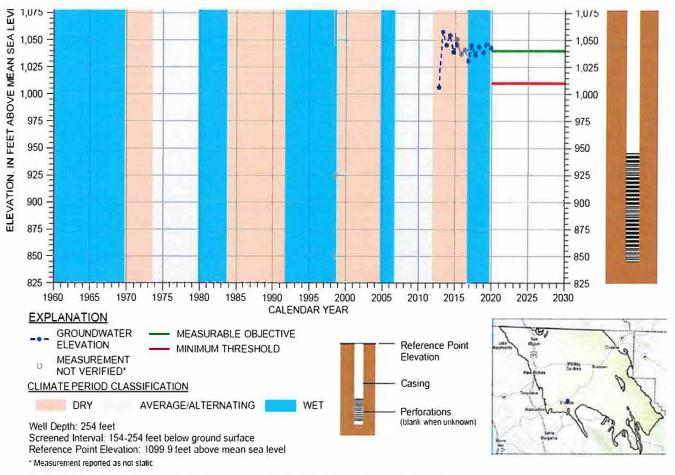


#### HYDROGRAPH OF MEASURED GROUNDWATER ELEVATION FOR 26S/12E-14G01

P:/Portland/824-Paso Robles/001-GSP Annual ReportAnalysis/Hydrographs/GrapherAnnual Rpt/Hydr\_265\_12E-14G01.gdf

#### [Location #1(a)]

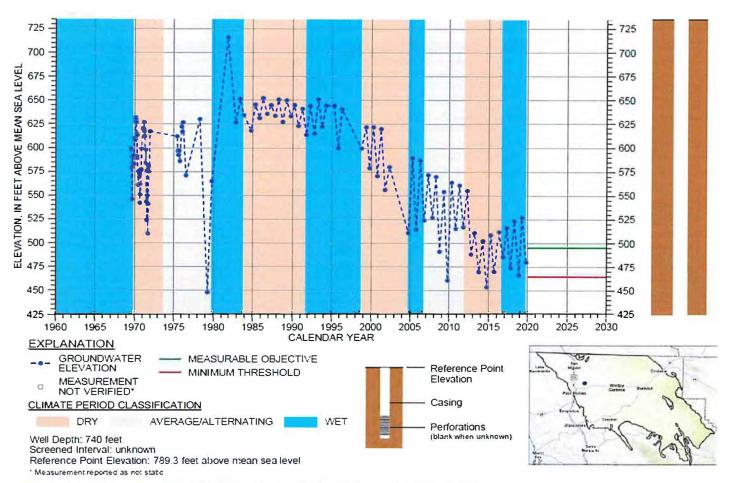
The following information is from Appendix E of the *Paso Robles Subbasin First Annual Report (2017-2019)* for the Paso Basin GSP. These are the same attachments as the ones used for Item 4, and represent groundwater elevations in the vicinity of the alternative locations of the planned Facilities.



#### HYDROGRAPH OF MEASURED GROUNDWATER ELEVATION FOR 28S/13E-01B01

P :Pontand:824-Paso Robles:001-GSP Annual Report:Analysis:Hydrographs/Grapher/Annual Rpt/Hydr\_295\_13E-01801.grf

ITEM 5
[Location #1(b)]

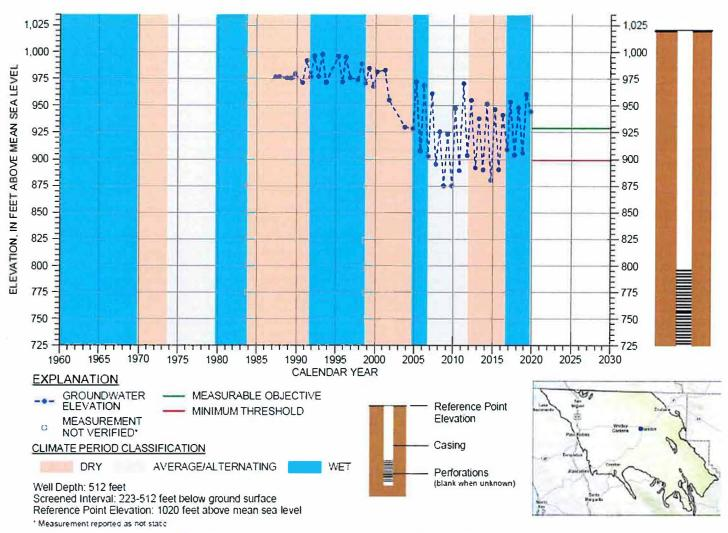


#### HYDROGRAPH OF MEASURED GROUNDWATER ELEVATION FOR 26S/12E-14G01

P : Portland: 824-Paso Robies: 001-GSP Annual Report Analysis: Hydrographs: Grapher Annual Rpt Hydr\_265\_12E-14G01 grf

# ITEM 5 [Location #2]

The following information is from Appendix E of the *Paso Robles Subbasin First Annual Report (2017-2019)* for the Paso Basin GSP. It is derived from reports of a well located within the boundaries of the Shandon-San Juan Water District and is representative of groundwater elevations in a portion of the Place of Use identified in this application.



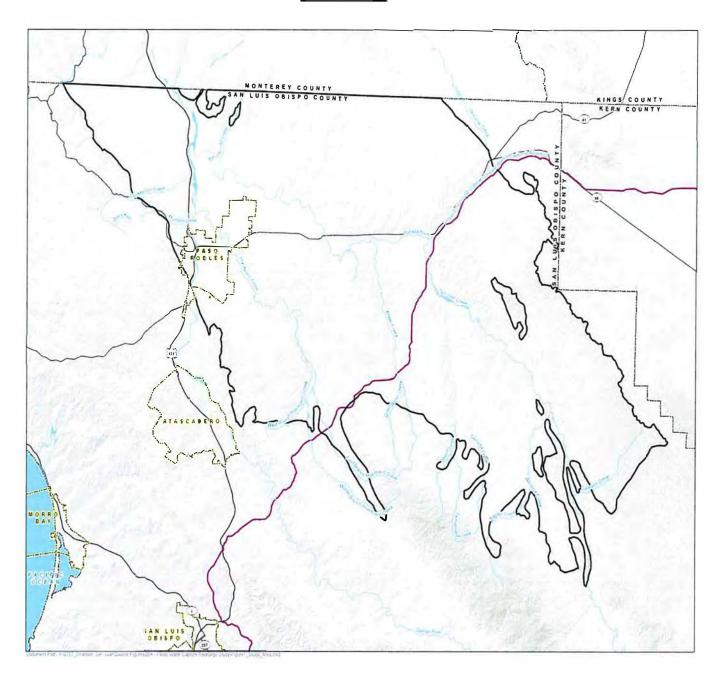
#### HYDROGRAPH OF MEASURED GROUNDWATER ELEVATION FOR 26S/15E-19E01

P:/Portland/824-Paso Robles/001-GSP Annual Report/Analysis/Hydrographs/Grapher/Annual Rpt/Hydr\_26S\_15E-19E01.gd

#### Item 6

6. Applicant would deliver water from Santa Margarita Lake to the recharge Facilities through Applicant's proposed conveyance system, where Applicant would augment the Subbasin through direct recharge by percolation in the recharge Facilities. Applicant, its landowners, or their designees, would later recover and use the recharged water within Applicant's boundaries on land overlying the Subbasin. Applicant intends to develop policies for allocation of the imported water that is the subject of this application. Such policies would include (i) provisions for leave-behind to ensure that this project would not contribute to overdraft in the Subbasin, and (ii) provisions requiring the metering of recovery wells to monitor use of the water for irrigated agriculture.

<u>Item 9</u> (Basin Map)



#### Item 10

#### **Groundwater Storage**

Groundwater Storage Capacity. DWR (1958) estimated the storage capacity to be 3,000,000 af in the zone 100-feet below 1958 static levels. DWR (1975) estimated the total storage capacity at 6,800,000 af. A study by Fugro West (2001a) estimates the total capacity at more than 30,400,000 af. DWR (1975) estimated the usable capacity at 1,700,000 af.

#### Attachment No. 7 [For Item 12]

Applicant intends to transport water through the proposed Conveyance to its recharge Facilities, where water will be recharged to the Subbasin. The recharged water will be subsequently extracted and put to beneficial use within District boundaries.

Applicant will need to acquire fee title interest to, or easement or license rights on, the proposed Conveyance alignment and the property where Applicant expects to construct its recharge Facilities, together with necessary access rights. Applicant would prefer to acquire these property interests through conventional purchases, but is prepared to exercise its condemnation rights under its enabling statute and California's Eminent Domain Law if necessary. In the case of property owned by another public agency or otherwise dedicated to a public use, Applicant will endeavor to negotiate common use agreements to accommodate the proposed Conveyance and recharge Facilities.

#### Attachment No. 8 [For Item 17]

Applicant anticipates that it will need to coordinate with the U.S. Army Corps of Engineers, as the Lake is under lease by the County of San Luis Obispo from the Corps.

#### Attachment No. 9 [For Item 21]




Photo along Salinas River immediately downstream from the proposed point of diversion, dated June 7, 2019.

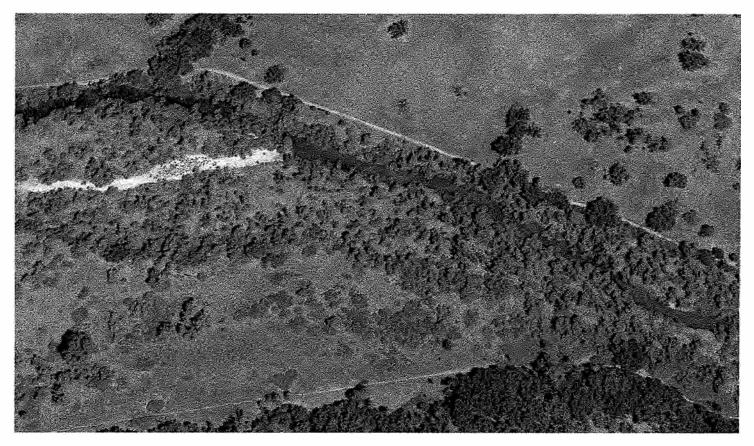


Photo along Salinas River immediately upstream from the proposed point of diversion, dated June 7, 2019.



Photo of Santa Margarita Lake, proposed diversion location, dated June 7, 2019.

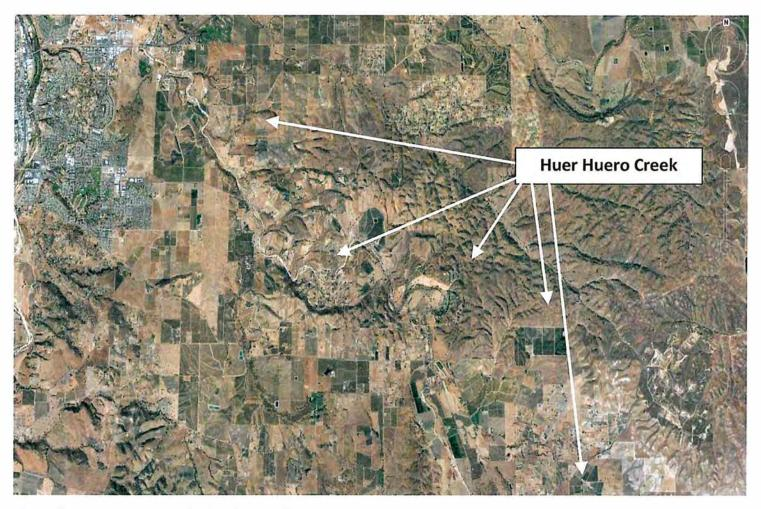


Photo along Huer Huero Creek, dated September 7, 2018.




Photo along Upper Reach of Huer Huero Creek, dated June 7, 2019.



Photo of District, proposed Place of Use.



Photo of District, proposed Place of Use.



Photo of District, proposed Place of Use.

#### Attachment No. 9 [For Item 21]




Photo along Salinas River immediately downstream from the proposed point of diversion, dated June 7, 2019.




Photo along Salinas River immediately upstream from the proposed point of diversion, dated June 7, 2019.



Photo of Santa Margarita Lake, proposed diversion location, dated June 7, 2019.

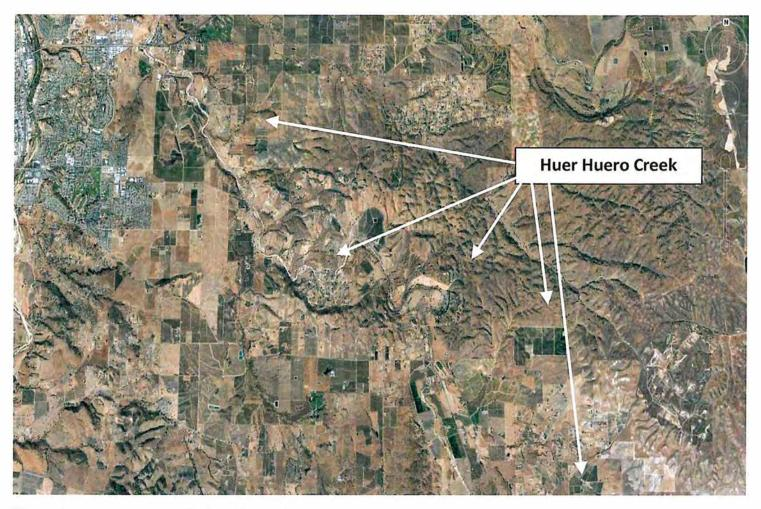


Photo along Huer Huero Creek, dated September 7, 2018.




Photo along Upper Reach of Huer Huero Creek, dated June 7, 2019.



Photo of District, proposed Place of Use.




Photo of District, proposed Place of Use.



Photo of District, proposed Place of Use.