

Master Water Report Update... Update

June 7, 2023

Master Water Report (MWR) Update

- Background of Project
 - Goals
 - Project Components
- Summary of Data & Information Audit
- Development Steps
- Proof of Concept
- Next Steps



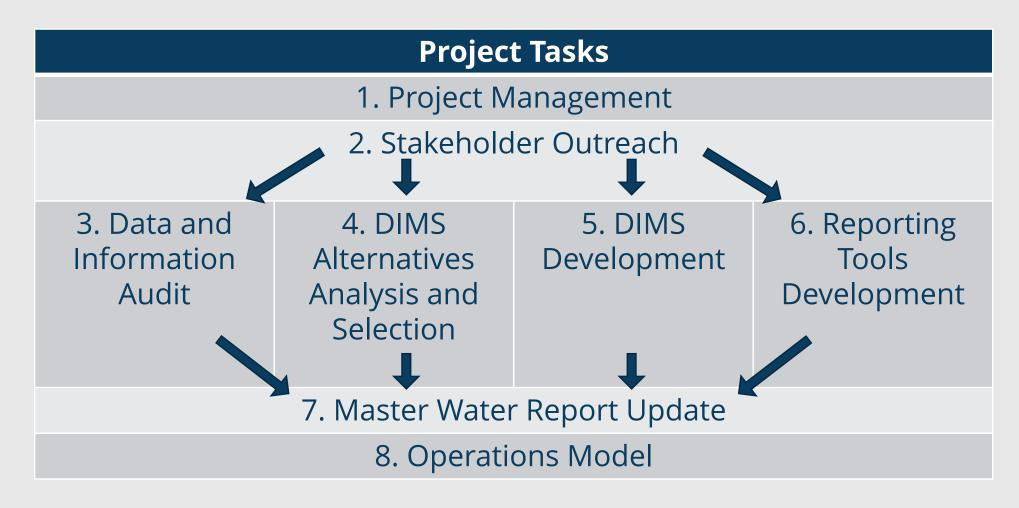
Master Water Report - Background

- 2012 Report out of date!
- Automated system
- Water supply & demand
- Inform decisionmakers and the public



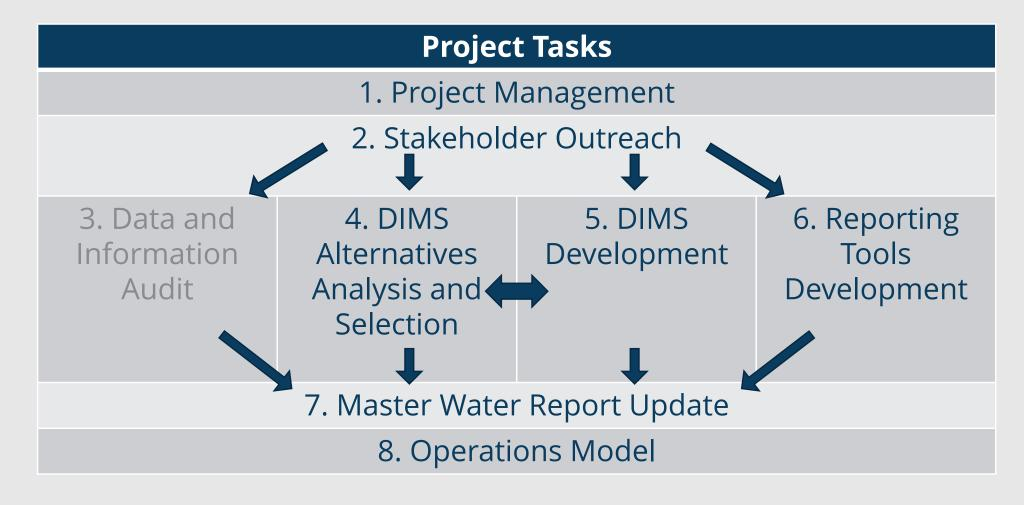


Master Water Report - Project Components





Master Water Report - Project Components









Master Water Report



Resource Summary Reports



Community Plans



GW Basin Reports



Municipal Service Review



Regional Housing and Infrastructure

Data Type	Data	Data Source
GIS - Mapping	Current and Future Land Use	General Plans/Planning Department
	Address Points	SLO County
	Current Population	Census
	Community Boundaries	SLO LAFCO
	Watershed Boundaries	SLO County
	WPA Boundaries	SLO County
	Water Purveyor Boundaries	DWR UWMP Database / DDW / SLO County
	DAC Boundaries	DWR DAC GIS / SLO County
	Crop Acres	DWR Statewide Crop Mapping
Tabular	Historical Population	DWR UWMP Database / SWB Electronic Annual Report
	Projected Population	DWR UWMP Database / SLOCOG Regional Growth Forecast
	Environmental Water Demands	Stillwater 2014 Report
	UWMP Data Tables	DWR UWMP Database
Time Series	Rainfall	SLO County PWD/USGS/NWS
	Streamflow	SLO County PWD/USGS/NWS
	Reservoirs	SLO County PWD
	Groundwater	GAMA Groundwater Information System



Geographic Scale

County

WPAs

Watersheds

Communities

Time Increment

Existing

Projections: 5-years to 2045

Buildout

Key Results

Supply and Demand

Risk Scores

Demands by Type

Sources by Type

Updates

Changes in demands – land use, development, conservation, etc

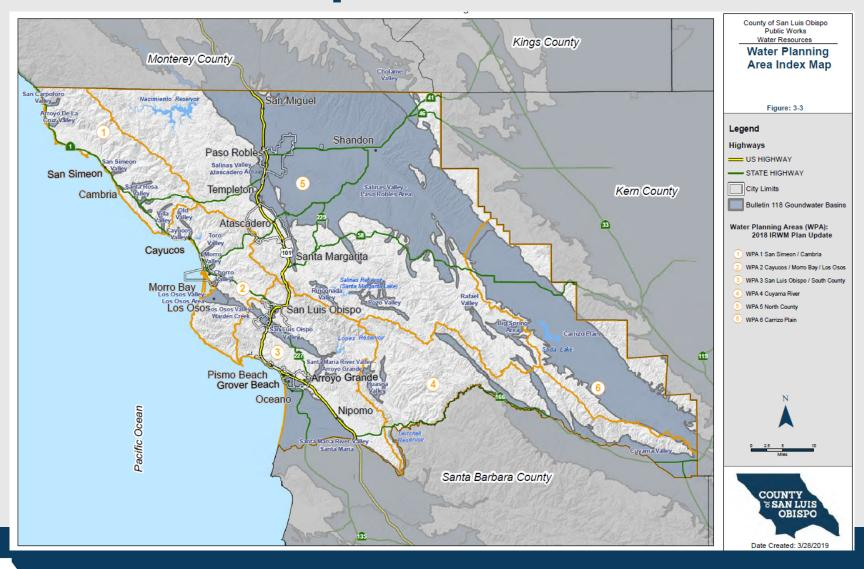
Projects

Future supply conditions

Assumptions for growth

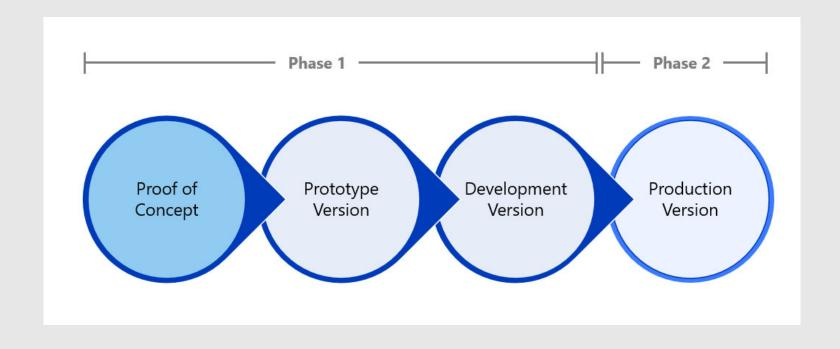
Restrictions on use







Master Water Report - Development Steps









Data and Information Management System

Username







0

Mapping - GIS Map Portal %

GIS Metadata

Current and Future Land Use

Address Points

Population

Community Boundaries

Watershed Boundaries


WPA Boundaries

Water Purveyor Boundaries

DAC Boundaries

Time Series Data - Links





Data Library

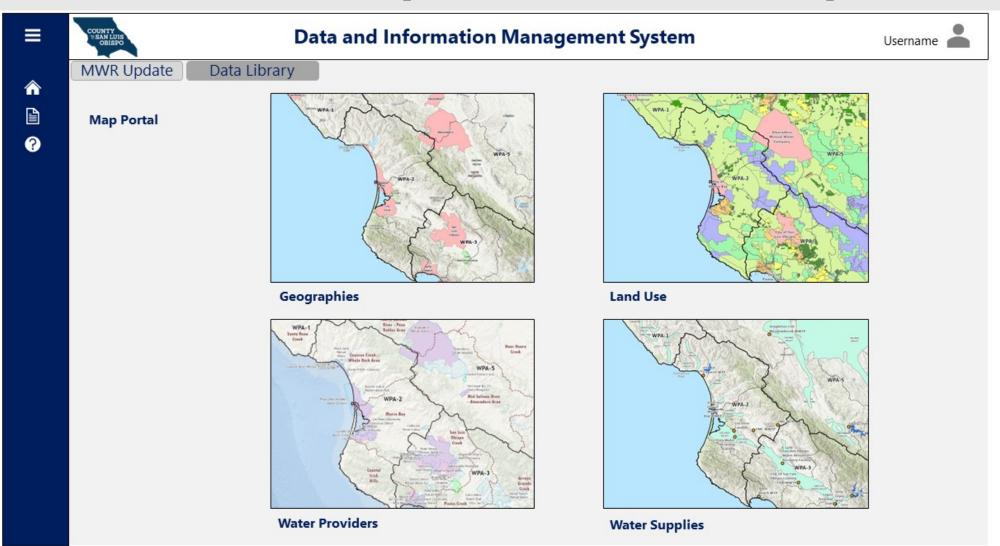




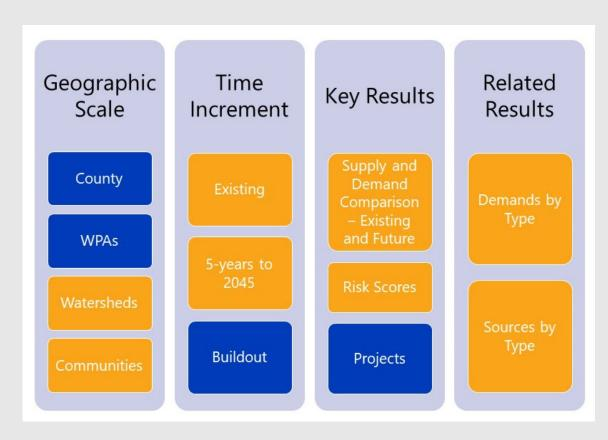
Tabular Information

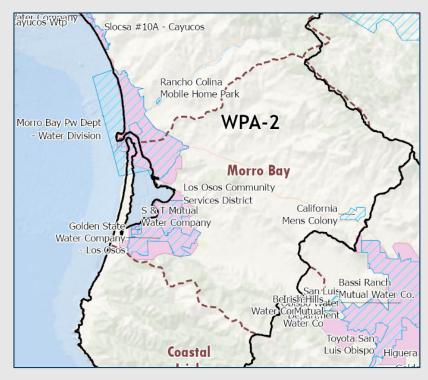
Historical Population Projected Population Environmental Water Demands by Water Body **UWMP Data Tables**

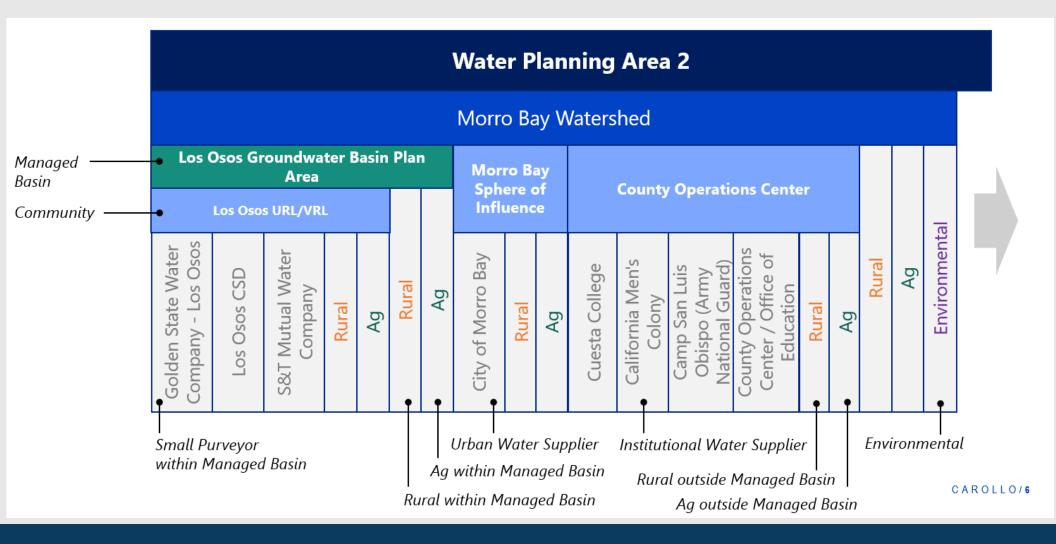




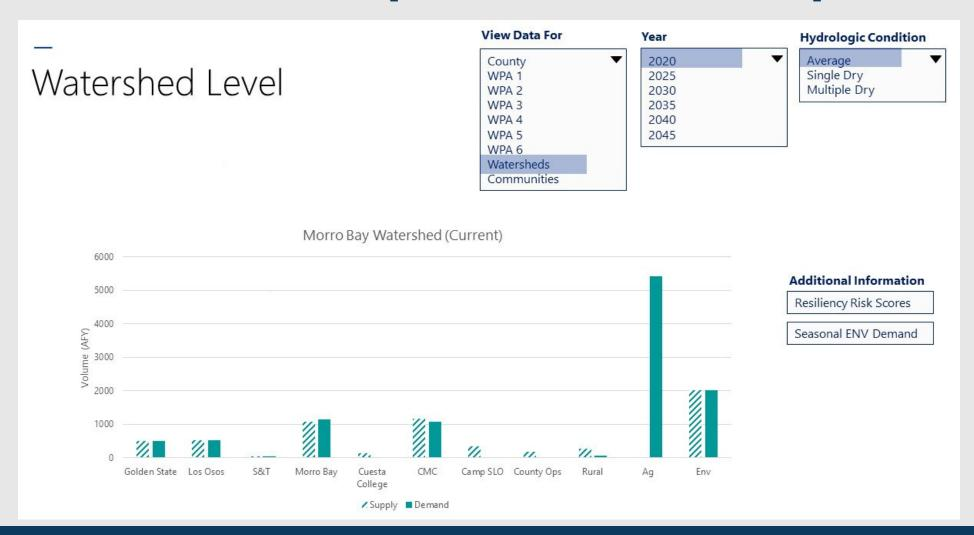






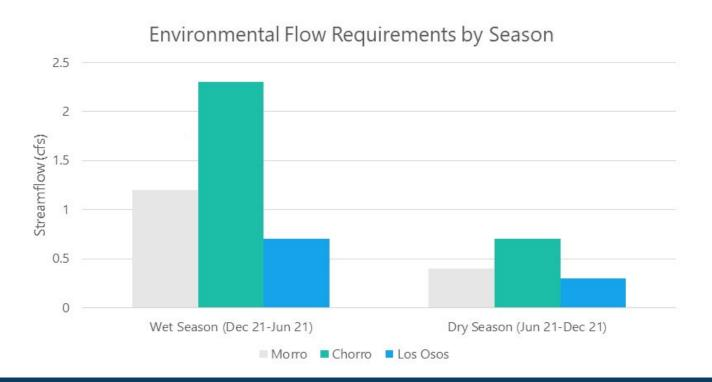








Seasonal Environmental Demands



County WPA 1 WPA 2 WPA 3 WPA 4 WPA 5 WPA 6

Watersheds Communities

Master Water Report - Next Steps

Items being discussed by Project Team:

- Climate Change Incorporation
- SB 552
- Projects
- Unmanaged Basin Supply and Demand
- DWR ET (annual) vs. CIMIS ET (averaged)
- Population forecast (SLOCOG?)
- Environmental Flow
- Other reports for MWR Phase



Master Water Report - Next Steps

- Prototype Version Fall 2023
- Development Version Spring 2024
 - Grant Deliverable

