

Background

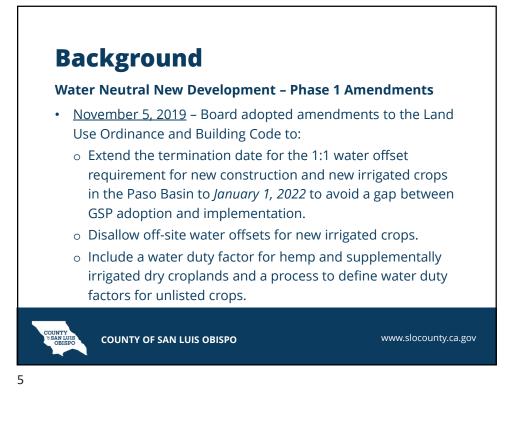
Water Neutral New Development

- <u>August 27, 2013</u> Board adopted an Urgency Ordinance requiring a 1:1 water offset for new development dependent on a well and new or expanded irrigated crop production and installation of well meters to be issued a permit.
- October 27, 2015 Board adopted amendments to the Land Use Ordinance & Building Code to continue requiring a 1:1 water offset for new construction and new irrigated crop production and installation of well meters in the Paso Basin, set to terminate upon the adoption of the GSP.

www.slocounty.ca.gov

COUNTY OF SAN LUIS OBISPO

<section-header><section-header><section-header><list-item><list-item><list-item><list-item><list-item><list-item>





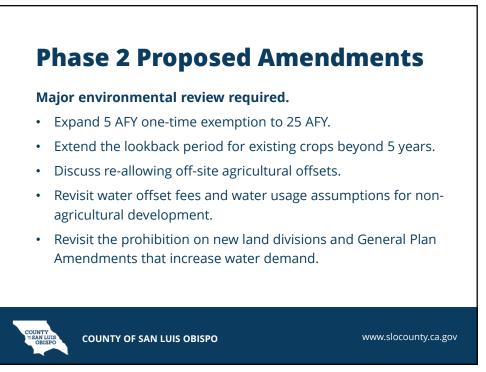
Water Neutral New Development - Phase 1.5 & 2 Amendments


- <u>November 5, 2019</u> Board directed staff to bring additional amendments to Land Use Ordinance and Building Code.
 - Phase 1.5 amendments require minor environmental review.
 - o Phase 2 amendments require major environmental review.
- <u>February 27, 2020</u> County Planning Commission considered Phase 1.5 proposed amendments, directed staff to conduct additional outreach, and continued the item to the April 24, 2020 Planning Commission hearing date. A Board hearing date is not yet scheduled.

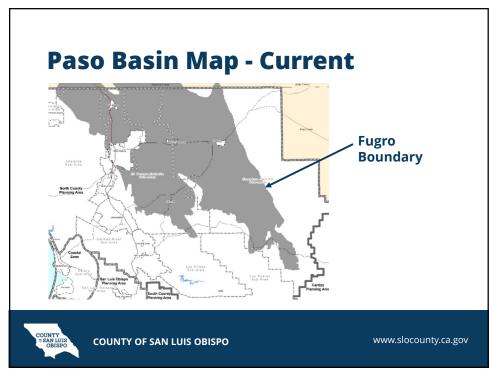
COUNTY OF SAN LUIS OBISPO

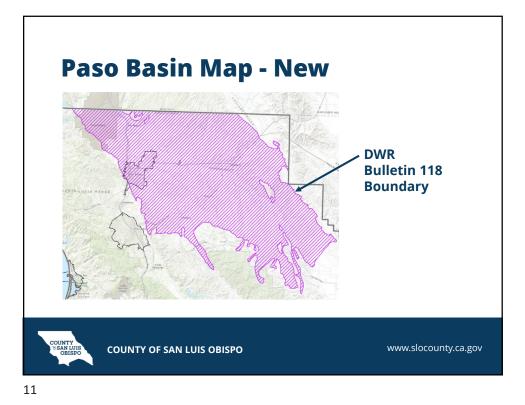
www.slocounty.ca.gov

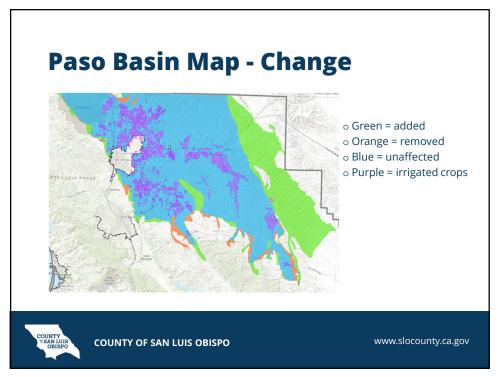












Paso Basin Map - Change

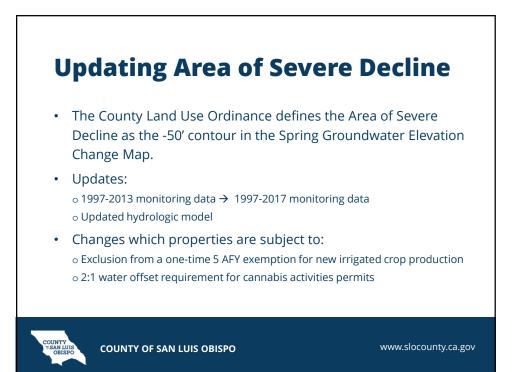
Change	Area (acres)	Properties	Property Owners
Added	103,287	945	524
Removed	12,112	301	244
Net Change	91,175	644	280
% Change	27%	8%	5%

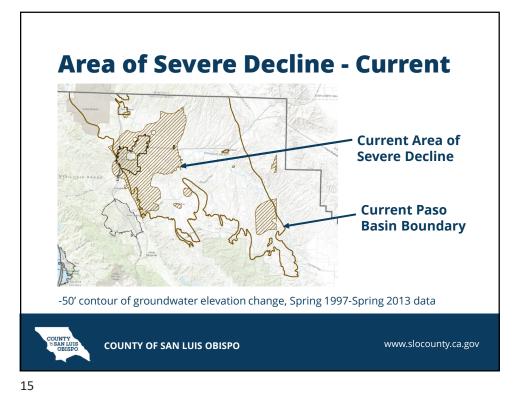
- Most existing irrigated lands are unaffected by the change.
- Most of added area is native vegetation and rural residences.

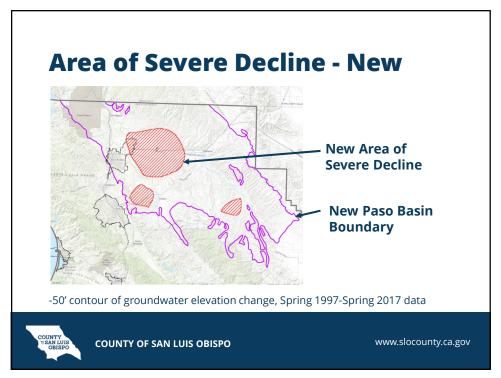
www.slocounty.ca.gov

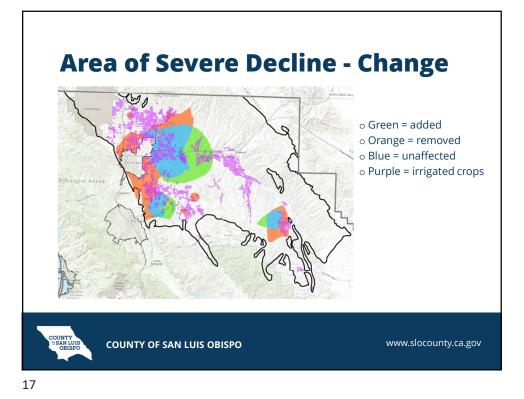
Interactive map: <u>www.slocountywwcp.org/prgwb</u>

COUNTY OF SAN LUIS OBISPO









Area of Severe Decline - Change

Change	Area (acres)	Properties	Property Owners
Added	26,443	455	300
Removed	36,936	1,767	1,437
Net Change	-10,493	-1,312	-1,137
% Change	-14%	-32%	-34%

- Added areas are in Estrella/Whitley Gardens vicinity, along Navarro Creek Road north of Hwy 58, and west of Creston.
- Interactive map: <u>www.slocountywwcp.org/prgwb</u>

COUNTY OF SAN LUIS OBISPO

www.slocounty.ca.gov

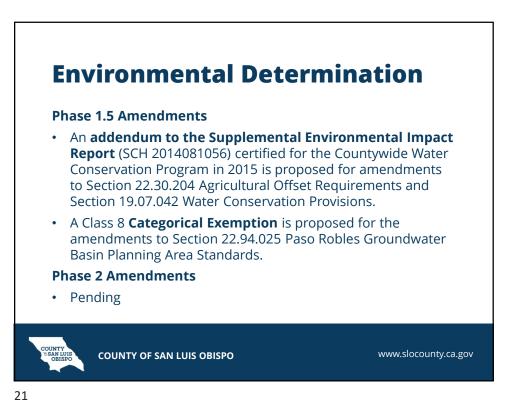
Fallowing

- Property owners in the unincorporated areas of the Paso Basin may apply for an On-Site Agricultural Offset Clearance to quantify their existing water demand and receive approval to plant new irrigated crops that use the same amount of water or less <u>before January 1, 2022</u>.
- Applicants must submit evidence of existing irrigated crop production within the last five years.
- The proposed amendment clarifies that a proposed planting plan is not required to be submitted with the initial application.

www.slocounty.ca.gov

COUNTY OF SAN LUIS OBISPO







Questions?

Proposed Amendments & Interactive Map available at: www.slocountywwcp.org/prgwb

For more information, contact: Kylie Hensley Department of Planning & Building <u>khensley@co.slo.ca.us</u> 805-781-4979



COUNTY OF SAN LUIS OBISPO

www.slocounty.ca.gov