Welcome to the 21st Annual Community Advisory Council Orientation



CAC Member Orientation:

Board of Supervisors

Overview of Community
Advisory Councils

County Counsel

Discussion of Community Advisory Councils' Legal Requirements

Planning Commissioners

Overview of Community Advisory Councils' Project Reviews

County Staff

Discussion of Land Use Planning Process and Referrals



Planning and Zoning Law

Derived by the police power established in the State Constitution:

"A county or city may make and enforce within its limits all local, police, sanitary, and other ordinances and regulations not in conflict with general laws." Cal. Const. at. XI, section 7.

"The police power is not confined to elimination of filth, stench and unhealthy places. It is ample to lay out zones where family values, youth values, and the blessings of quiet seclusion and clean air make the area a sanctuary for people."

Village of Belle Terre v. Boraas, (1974) 416 U.S.



...not in conflict with general laws?

A conflict exists between a local ordinance and state law if the ordinance "duplicates, contradicts or enters an area fully occupied by general law, either expressly or by legislative implication." *Viacom Outdoor Inc. v. City of Arcata*, (2006)140 Cal. App. 4th 230, 236.

Examples?



skip to content home accessibility **FAQ** <u>feedback</u> <u>sitemap</u>

<u>login</u>

D Quick Search:

Bill Number - AB1 or ab 1 or ABX

Bill Information

California Law

Other Resources Publications

My Subscriptions

My Favorites

California Law >> Code Search >> GOV

Code: Select Code >

Section: 1 or 2 or 1001

Search

Code Search

Text Search

Expand all

Government Code - GOV

GENERAL PROVISIONS

TITLE 1. GENERAL [100 - 7931.000]

TITLE 2. GOVERNMENT OF THE STATE OF CALIFORNIA [8000 - 22980]

TITLE 3. GOVERNMENT OF COUNTIES [23000 - 33205]

TITLE 4. GOVERNMENT OF CITIES [34000 - 45345]

TITLE 5. LOCAL AGENCIES [50001 - 57607]

TITLE 6. DISTRICTS [58000 - 62312]

TITLE 6.7. INFRASTRUCTURE FINANCE [63000 - 64132]

TITLE 6.8. San Francisco Bay Area Regional Housing Finance [64500 - 64652]

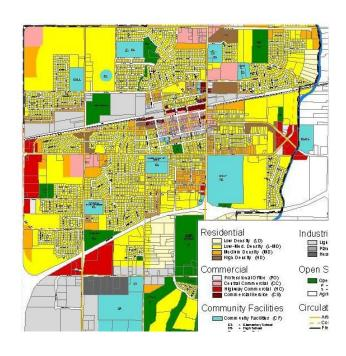
TITLE 6.9. Los Angeles County Affordable Housing Solutions Agency [64700 - 64832]

TITLE 7. PLANNING AND LAND USE [65000 - 66499.58]



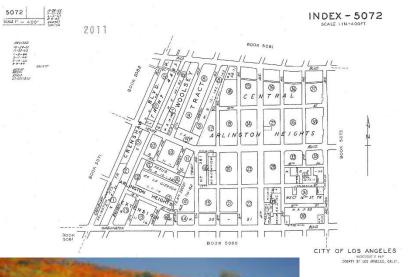
Planning and Zoning Law (Gov. Code 65000-66035)

- Creates the State Office of Planning and Research
- Establishes rules regarding planning by local agencies
- Requires the establishment of the General Plan with 7 mandatory elements
- Establishes rules regarding Specific Plans
- Establishes rules government zoning regulations and the requirement to have a planning commission.





Other Laws:







- Subdivision Map Act (Gov Code 66410-66499.58)
- California Environmental Quality Act (Pub. Res. Code 21000-21189.3) and CEQA Guidelines (14 CCR 15000-15387)
- Ralph M. Brown Act, Government Code sections 54950 – 54963



Quasi-Legislative v. Quasi-Judicial Decision Making

Are we making law (legislative)?; or

• Judicial review of quasilegislative acts is usually limited to determining whether the act was arbitrary or capricious; the act was entirely lacking in evidentiary support; or the agency failed to follow the procedures required by law.

Are we applying facts (a development project) to a set of laws?

 "Abuse of discretion" is established when: the agency has not proceeded in the manner required by law; the order or decision is not supported by the findings; or the findings are not supported by the evidence.



Vested Rights





Community Advisory Council Map





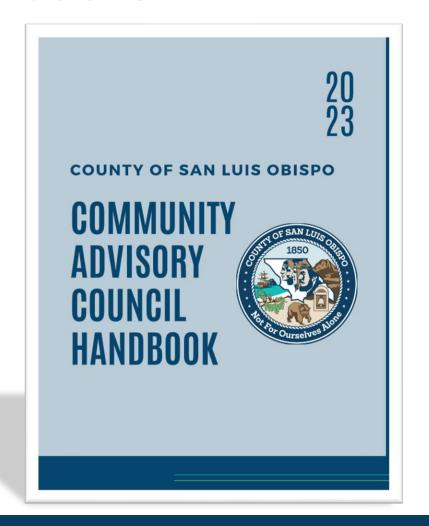
CAC Liaisons

- Avila Valley Advisory Council
 Nicole Ellis
- Cayucos Citizens Advisory Council
 Andy Knighton
- Creston Advisory Body
 Lane Sutherland
- Los Osos Community Advisory Council
 Claire Momberger
- North Coast Advisory Council
 Kip Morais / Jeremy Freund
- San Miguel Advisory Council
 Jessica Macrae

- Santa Margarita Area Advisory Council
 Mason Denning
- Shandon Advisory Council
 Blake Maule
- South County Advisory Council
 Shawn Monk
 - Templeton Area Advisory Group
 Eric Tolle
- Vitality Advisory Council of Oceano
 Dane Mueller



CAC Handbook:





CAC By-Laws Guidelines:



Mission Statement



Membership



Meetings



Voting & Decision-Making



Overview of Roles

ADVISORY COUNCIL

SLO COUNTY

Receive referral package from Planning and Building Department and complete recommendation form, if applicable. Add project discussion to the next advisory council meeting agenda.



Receive agenda and recommendation form from advisory council. Add advisory council as interested party and attach comments to project packet.

Expected to make a recommendation within the required **60-day timeframe**, upon receipt of the first iteration of a project. If re-referred, council has 45-days to review and submit additional comments.



If the project is substantially modified after the advisory council's review, the Planning and Building Department may re-refer a project to the council for additional comments.

Overview of Roles (cont'd.)

Send advisory council meeting agenda and any project questions to the Planning Liaison one week prior to the meeting. For projects requiring other County departments, council will coordinate with District Legislative Assistant.*

Planning Liaison will attend the meeting with prepared responses and additional staff as needed.

Planning Liaison will attend one meeting per month, if requested by the advisory council.

It is recommended that planning items be placed toward the beginning of the agenda. Staff presence at advisory council meetings is always subject to staff availability.



When possible, the Planning
Liaison will provide updates from
the department on other items
relevant to their community (i.e.
ordinance updates, general plan
updates, etc.).

The General Plan

"Blueprint"

A policy-level visioning plan that guides decision making from a long-range perspective

Mandatory Elements

- Land Use
- Circulation
- Housing
- Safety
- Noise
- Conservation & Open-Space

Optional Elements

- Parks & Recreation
- Agriculture
- Offshore Energy
- Economic



Consistency

- All elements must be consistent with one another
- All Elements of the General Plan have equal legal status





General Plan Amendments

Authorization

BOS authorizes staff to begin processing amendment

Referrals

Send to Community Advisory Groups, Departments and Agencies

Planning Commission

Recommendation to Board of Supervisors

Board of Supervisors

Takes Final Action

Amendment
Becomes
Effective



Land Use and Circulation Elements (Inland)



✓ Framework for Planning (Part 1)



✓ The Area Plans (Part 2)



✓ The Community/Village Plans (Part 3)



✓ Official Maps (Part 4)

Framework for Planning

- 1. Lists countywide planning goals
- 2. Provides an overview of land use and circulation process
- 3. Describes the purpose and character of the 13 land use categories



Land Use and Circulation Elements (Inland)

| | n w/ Sub-Areas art 2 ភ្នំកុំភ្នំកុំភ្នំ | Community / Village Plans Part 3 |
|---------------------------|---|--|
| I. Carrizo Area | N/A | California Valley |
| II. North County Area | Adelaida El Pomar-Estrella Las Pilitas Los Padres (North) Nacimiento Salinas River | San Miguel Santa Margarita Shandon Templeton North County Villages |
| III. San Luis Obispo Area | San Luis Obispo (North) San Luis Bay Inland (North) | Los Ranchos/Edna |
| IV. South County Area | Huasna-Lopez Los Padres (South) San Luis Obispo (South) San Luis Bay Inland (South) Shando-Carrizo (South) South County | Nipomo Oceano South County Villages |



Regional Planning Areas Map





Coastal Zone Area Plan



Urban and Rural Combined

- 1. Estero
- 2. North Coast
- 3. San Luis Bay (Coastal)
- 4. South County (Coastal)



Land Use Ordinance

Inland (Title 22) and Coastal Zone (Title 23)

 Examples: Noises, Air quality, and vibration

Operational Standards



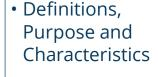
 Requirements for the approval of proposed development and new land uses

Allowable Uses



 Examples: Height, Setbacks, and Parking

Design Standards



Definitions






Your Role in the Planning Process

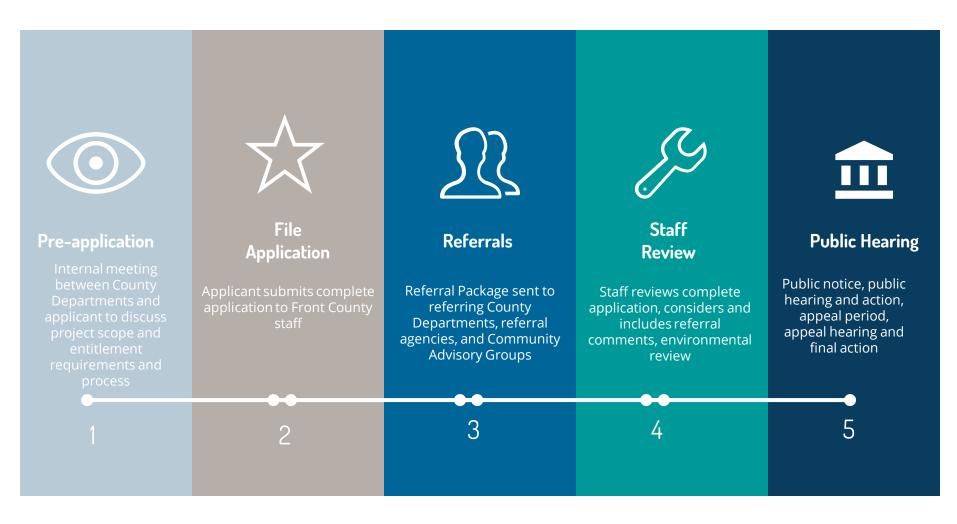
Current Planning Process

- Planning Process Overview
- 2 Project Referrals
- Ministerial vs. Discretionary
- Providing Input and Recommendations





Planning Process Overview



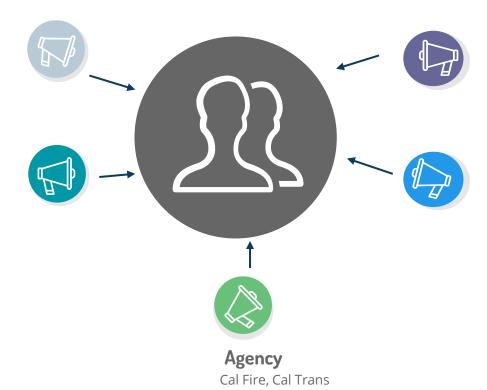


2 Project Referrals

Engaging and Incorporating information

Advisory Councils 11 advisory bodies throughout the County

Inter-Department Public Works, Building, Environmental Health, Ag Commissioners



State and Federal

CA Department of Fish and Wildlife, US Department of Fish and Wildlife, Army Corps

Coastal

California Coastal Commission



3 Ministerial vs. Discretionary

| | Ministerial | Discretionary |
|--|--|---|
| Review for compliance with land use and building regulations | YES | YES |
| CEQA Environmental review | N/A | YES |
| Referred to Community Advisory Group | N/A | YES |
| Decision made by Public Hearing Body | N/A | YES |
| Typical Project Types | Building Permit, Site Plan, Zoning Clearance, Business License | Land Use Permits, Conditional Use Permit, Minor Use Permit, General Plan Amendment, Land Divisions |



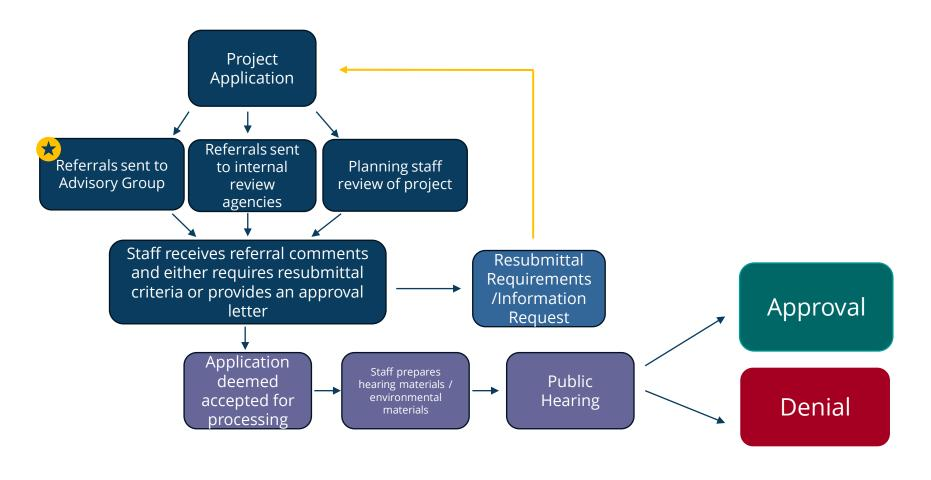
Ministerial Flow Chart



Advisory Council Review - N/A
Public Hearing - N/A
CEQA - N/A



3 Discretionary Flow Chart







Providing Input & Recommendations

- Input should be provided within 60 days of initial referral packet and
 45 days for re-referrals when a project has been significantly altered.
- Planning and Building has created a standard comment form for Advisory Groups to utilize.
- It is the responsibility of the Advisory Council to communicate with project applicants and staff to provide advanced notice before they review a project so that they may attend respective meetings.
- The Advisory Council should request to be notified of future public hearings on projects as an interested party.



California Environmental Quality Act

- 1. Purpose of CEQA
- 2. County CEQA Guidelines
- 3. County Environmental Review Process
- 4. Environmental Issues



Basic Purpose of CEQA

- Disclose Information
- Identify ways to avoid the impacts
- Consider Mitigation and Alternatives
- Enhance Public Participation
- Poster Interagency Cooperation



County CEQA Guidelines

Definitions, procedures, criteria and objectives for implementing CEQA

Purpose and Authority

Facilitate County compliance with CEQA, standardize procedures for the evaluation of projects, and preparation of environmental documents when the County is the Lead, Responsible, or Reviewing agency under CEQA.



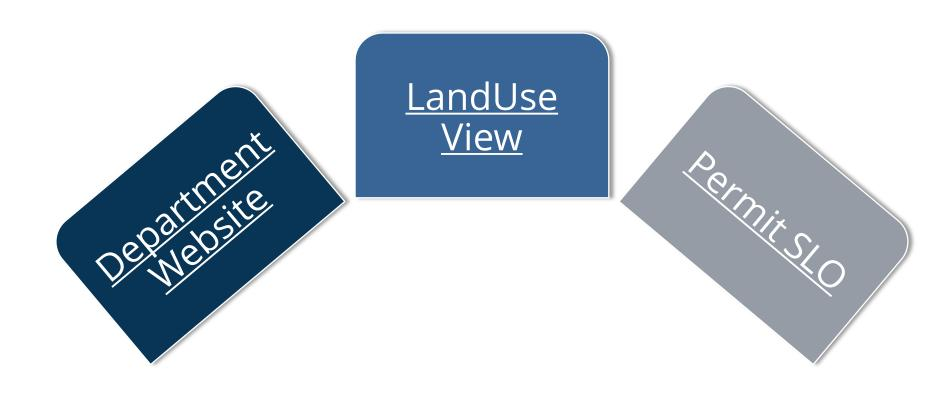


County Environmental Review Process





Resources at your Fingertips



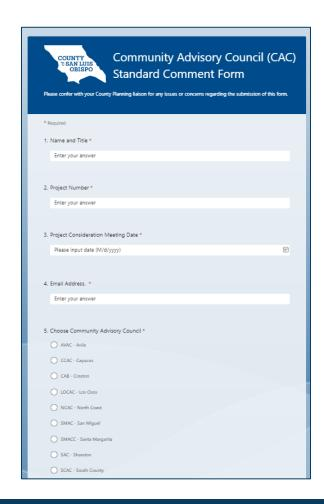
Group Project Scenario Activity

Examples of Project Component Considerations:

| ☐ Noise | |
|-------------------------|---------------------------|
| ☐ Traffic | ☐ Fire Safety |
| □ Parking | ☐ Visual/Aesthetics |
| ☐ Bio/Cultural Resource | s 🔲 Historic Relevance |
| ☐ Water Usage | Recommended Reports |
| ☐ Drainage | and/or Studies |
| ☐ Site Disturbance | Additional Info Requested |
| ☐ Trash | Neighborhood |
| ☐ Access | Compatibility |



CAC Standard Comment Form



| 7. | Please describe the impacts along with any recommendations to |
|-----|---|
| | address the impacts in your response. |
| | * |
| | |
| | Enter your answer |
| | |
| | |
| | |
| 8 | If your community has an established "vision" in the Community Area Plan, is the |
| | proposed project consistent with that vision? |
| | * |
| | If not, please describe: |
| | |
| | Enter your answer |
| | |
| | |
| | |
| 0 | What strengths or weaknesses were identified by community members about |
| - | the project or policy? * |
| | the project or policy: |
| | Enter your answer |
| | Enter your answer |
| | |
| | |
| | |
| 10. | Is the project compatible with surrounding neighborhoods or land uses? |
| | * |
| | If not, are there changes in the project that would make it fit in better? |
| | |
| | Enter your answer |
| | |
| | |
| | |
| 11. | Are there any access, traffic, or circulation impacts or issues that should be |
| | addressed? * |
| | If so, please describe the impacts or issues along with any recommendations. |
| | |
| | Enter your answer |
| | |
| | |
| | |
| 12 | If the proposal is a General Plan Amendment, does the community feel the |
| | proposed change would encourage other surrounding properties to intensify or |
| | establish intense uses that would not otherwise occur? * |
| | |
| | Enter your answer |
| | |
| | |
| | |
| 13 | Other |
| | Please feel free to include information or questions other than those listed above. You may also choose to respond |
| | Please feel free to include information or questions other than those listed above. You may also choose to respond that you have no comments regarding the proposal. |
| | that you have no comments regarding the proposal. |
| | Enter your answer |
| | Enter your answer |
| | |
| | |
| | |

