San Luis Obispo County Bicycle Advisory Committee Agenda - Tuesday, August 8th, 2017 at 5:30 p.m.

County Government Center, 1055 Monterey St. Room 161/162, San Luis Obispo, CA 93408

The Bicycle Advisory Committee promotes the expanded use of bicycle transportation by working together with County staff to develop the County Bikeways Plan, reviewing the Plan and presenting a recommendation to the Board of Supervisors for its adoption; by reviewing the policies and programs related to bicycling in the Circulation Element of the County General Plan and Local Coastal Plan and making recommendations on the goals and their implementation to the Board of Supervisors; and by reviewing the policies and programs related to bicycling in the Bikeways Element of the Regional Transportation Plan and providing input to the Board of Supervisors on the goals and their implementation.

1. Call to order/ Thank you

Welcome Heidi Wicka- Self Introduction.

2. Roll Call

Heidi Wicka (District 1), Gregg Bone (District 1), Josh Olejczak (District 2), Aaron Linn (District 2), Dale Sutliff (Chairperson, District 3), Myron "Skip" Amerine (Vice Chairperson, District 3), Bill Kennedy (District 4), Kimberly Victor (District 4), Claudia Callwood (District 5), Ed Goshorn (District 5)

3. Approval of Meeting Minutes

4. Introductions

Welcome Kimberly Victor – Self Introduction

5. **Public Comment** (Limit to 4 minutes; any Q&A from BAC)

Members of the audience wishing to address the Board on pertinent matters other than scheduled agenda items may do so now when recognized by the Chair. Upon recognition by the Chair, please state your name and address. Comments are limited to three minutes. In accordance with the Brown Act, the Board cannot discuss any matter unless it is listed on the agenda, but may agendize such matters for consideration at a future meeting.

6. **Committee/Staff Reports** (5 min. max., agendize longer items)

- I. BAC Chairperson
- II. CHP
- III. Air Pollution Control District
- IV. County Parks
- V. SLOCOG
- VI. Caltrans
- VII. County Planning and Building
- VIII. County Public Works

7. Presentations/Discussion

- A. Five-year Overlay List- Don Spagnolo (County Public Works)
- B. 2019 RTP Public Engagement SLOCOG

8. BAC Business

- A. Planning Department Referrals Dale
- B. Significant Regional Corridors Top Three Priorities (Continued) BAC
- C. Santa Rosa Creek Bike Lanes (Main St. to Coast Union High School) Yama
- D. Los Osos Valley Road Bike Lanes (Doris to Broderson) Yama
- E. Buckley Road discussion- BAC
- F. CALTRANS SHOPP 2020 (Route 58 to 229)- BAC/Caltrans

9. **Project Updates (see staff report)**

10. Future Agenda Items

Agenda items to be submitted to chair and secretary at least two (2) weeks before scheduled meeting. Agenda Item requests to include desired recommendation and discussion as well as any other items to be included in the staff report.

11. Adjourn - Next meeting - November 14, 2017

Agendas and Minutes are available on the web @ http://www.slocounty.ca.gov/PW/Traffic/BAC. Visit http://www.slocounty.ca.gov/PW/Bicycles.htm for Bicycle Advisory Committee information, the SLO County Bike Plan and to submit bicycle requests

STAFF REPORT

San Luis Obispo County Bicycle Advisory Committee Tuesday, August 8, 2017 at 5:30 p.m.

7. Presentations/Discussion

- A. Five-Year Overlay List Don Spagnolo (County Public Works) http://www.slocounty.ca.gov/PW/Bicycles.htm
- B. 2019 RTP Public Engagement SLOCOG

8. BAC Business & Discussion

A. Planning Department Referrals

Discussion: Any referrals that may come in through the planning department may be discussed.

Staff Recommendation: County Staff recommends that the department referrals be reviewed and commented by a subcommittee of three members to report back to the main committee.

B. Significant Regional Corridors (SRC's) Top Three Priorities

Discussion: Based on the top three per BAC member, subcommittee will determine the final top three (3) routes.

Staff Recommendation: County staff recommends creating a subcommittee for the review and commenting of the SRC's to bring forth the final three selected SRC's to the August meeting.

C. Santa Rosa Creek Road Bike Lanes (Main St to Coast Union High School)

Discussion: Santa Rosa Creek Road contains class II bike lanes which are less than 3 feet in width from Main Street to Coast Union High School on Santa Rosa Creek Road. Due to the constrained width of roadway, sharrows are an alternative at the location as described within the recommendation above. The existing class II bike lane ordinance will be removed and replaced with a no parking ordinance for the entire route as described. BAC recommendation will be forwarded to school and advisory committee.

Staff Recommendation: County staff recommends keeping the edge line for night visibility and placing sharrows from Main Street to Coast Union High School on Santa Rosa Creek Road to accommodate bicycle travel and safety. County staff also suggests reconsideration of priority within the Bike Plan to determine

D. Los Osos Valley Road Bike Lanes (Doris to Broderson)

Discussion: Eastbound bike lane on Los Osos Valley Road between west of Doris and Broderson Avenue is incomplete. East of Doris Avenue is constrained and is too narrow for bike lane and parking. Shoulder width between Doris to Broderson is 8' to 12'. LOCAC is in support of class II bike lane at this location and is in support of studying and surveying this location. Next step is to continue to fulfill the parking survey between the limits to obtain residential parking data. Between 1-5 vehicles are typically parked in this area at 8:30 am daily.

Staff Recommendation: County staff recommends going forward with written notices

to residents and parking enforcement on the existing 8am-8pm restriction/ordinance to ensure bike lane is not blocked by vehicles during the day.

E. Buckley Road discussion

Discussion: Buckley Road is classified as a class II bike facility. Buckley road is currently ranked a score of 310 and placed 23 of 26 on the list in the 2016 bike plan. With area development, the ranking of Buckley Road may need to be reassessed.

Staff Recommendation: None

F. Caltrans SHOPP 2020 Route 58 to 229 improvements

Discussion: Caltrans is proposing a 2020 SHOPP rehabilitation project on Route 58 from the town of Santa Margarita to Route 229. The project slope would be defined in coming months and could provide the opportunity for improved shoulders from El Camino Real to Pozo Road. Early input on the scope would be necessary.

Staff Recommendation: If planning is occurring, the BAC should discuss on this item and send a letter to Caltrans via the BAC chair advocating for improved shoulder on Route 58 from El Camino Real to Pozo Road.

9. **Project Updates**

- Price Canyon Road: Project completion is currently expected fall of 2017
- Main/US 101 Interchange: Scoping phase with Caltrans is tentatively scheduled to be completed late 2017. Construction is tentatively not forecasted.
- <u>Bob Jones Trail</u>: NEPA documents have been submitted. County Parks and Recreation
 working on selecting a consulting firm to prepare construction documents and right of way
 exhibits. ATP grant application has been submitted.
- <u>Left turn lanes Octagon Barn, Higuera Project:</u> Project to add left turn lane and parking of octagonal barn is expected to begin construction September 2017.
- Morro Bay to Cayucos Connector: Currently in the process of NEPA and Construction documents to be finished by Cannon Associates firm.
- <u>Templeton to Atascadero Connector</u>: In process of finishing the NEPA documents. Right of way buy-in being planned. The construction documents will be developed by mid to late 2017. ATP grant application has been submitted.
- Main Street, Templeton Overlay: Overlay expected to be initiated in 2018 which incorporates proposed class II bike lanes.

10. Future Agenda Items

San Luis Obispo County Bicycle Advisory Committee DRAFT Meeting Minutes - Tuesday, May 9th, 2017 at 5:30 p.m.

County Government Center, 1055 Monterey St. Room 161/162, San Luis Obispo, CA 93408

The Bicycle Advisory Committee promotes the expanded use of bicycle transportation by working together with County staff to develop the County Bikeways Plan, reviewing the Plan and presenting a recommendation to the Board of Supervisors for its adoption; by reviewing the policies and programs related to bicycling in the Circulation Element of the County General Plan and Local Coastal Plan and making recommendations on the goals and their implementation to the Board of Supervisors; and by reviewing the policies and programs related to bicycling in the Bikeways Element of the Regional Transportation Plan and providing input to the Board of Supervisors on the goals and their implementation.

1. Call to order/ Thank you

Welcome Heidi Wicka- Self Introduction. Call to order at 5:30pm

2. Roll Call

BAC Members Present:

Heidi Wicka (District 1), Gregg Bone (District 1), Josh Olejczak (District 2), Aaron Linn (District 2), Dale Sutliff (Chairperson, District 3), Myron "Skip" Amerine (Vice Chairperson, District 3), Bill Kennedy (District 4), Claudia Callwood (District 5), Ed Goshorn (District 5)

Staff Present:

Andy Mutziger (Air Pollution Control District (APCD)), Yama Mohabbat (BAC Secretary, San Luis Obispo County Public Works), Shaun Cooper (San Luis Obispo County Parks and Recreation), James Caruso (San Luis Obispo County Planning and Building), John Dinunzio (SLOCOG), Jeff Brubaker (SLOCOG)

Guests Present:

Mike Bennett (Bike SLO COUNTY Chair), Lea Brooks

3. **Public Comment**

Tim a member of the public and resident of San Luis Obispo thanked the work and effort being done on the Bob Jones Trail Project

Andy from the Air Pollution Control District (APCD discussed that during bike month staff is working on collecting bike counts. Eagle Ranch Project is being finished and finalized with SLOCOG. Approximately 500 homes with 90 residential units for older citizens, two hotels, one onsight and another alongside the freeway. Main concern with BAC is that there is a lot of traffic on Santa Barbara road, and this could impact the traffic flow at the existing location.

4. **Committee/Staff Reports** (5 min. max., agendize longer items)

- I. CHP- It is Safety month for bicycle awareness. CHP is active in doing rodeos during bike month. Eighty (80) new helmets were given to children along with eighty (80) new bicycles for kids as well. CHP emphasized that the public should give a license plate, year, make and model of the car for any complaints sent to CHP. This will allow CHP to send out warning letters for violations and better enforce safety of bicyclists along with the public.
- II. County Parks- The Board of Supervisors approved Bob Jones Trail expansion funding. Construction schedule by late summer, early fall of 2017. Templeton to Atascadero connector route is in environmental stage. Plans are being reviewed by Union Pacific Railroad.

- III. SLOCOG- SLOCOG is beginning 2017 funding cycle. Considering the priority of infrastructure projects and determining if it should be placed on highway streets and roads structures or different bikeway projects that are upcoming. Will be going to Board in June. ATP grant funding is to give 100 million dollars for the next upcoming cycle. Creston Road Creston road Complete streets community workshop tomorrow morning. There will be a lane demo on Creston Road mimicking as if there were bike lanes in front of schools on Creston road. The city of San Luis Obispo will be doing something similar which will be taking place on this Saturday on High Street. Sharing of data collection with SLOCOG with reference to the next ATP cycle is advised by Agencies within the County and including the County.
- IV. Caltrans- Caltrans absent at this meeting. Information shared by Dale. Highway 101 in San Miguel rehab project is starting recently which will be shutdown for a few years. Highway 1 Toro Creek Bridge project is currently in process and formal responses are being sent to SLOCOG. Caltrans will respond by this Friday to SLOCOG and will share information back with County Public Works and BAC.
- V. County Public Works Projects will be added through staff report as "Project Updates". Sharrows were installed on Main Street, Cambria and within Ocean Avenue, Cayucos. PW planning and BAC met with Michelle to discuss project referrals. Planning working on stock language to include when bike racks are required. Pavement plan will be coming out and upcoming.
- VI. County Planning- James Caruso- Orcutt road solar project to north side of the road going to planning commission. Condition reflecting BAC's review of driveway alignment has been included. Las Politas mine is back and brought to planning commission. BAC may be interested in the amount of truck traffic. Hillary Brown to be contacted regarding referrals.
- VII. BAC Chairperson- No Comment
- 5. **Presentations/Discussion-** No Presentations
- 6. BAC Business
 - A. Planning Department Referrals Dale Sutliff
 - B. Significant Regional Corridors Top Three Priorities—BAC/Yama BAC had discussion about scoring system for the priorities. Will continue discussion in August meeting.
 - C. Santa Rosa Creek Bike Lanes (Main St. to Coast Union High School) Yama County Public Works discussed this item and recommended sharrows with keeping the edge line at the location. BAC will continue discussion with plan from County in August meeting.
 - D. Meeting Minutes of November 2016 and February 2017 Dale Sutliff Meeting Minutes of November 2016 and February 2017 have been approved. Will post them on the BAC website.
 - E. Coordination of sharing bikeways plan with other groups/agencies SLOCOG/Yama

SLOCOG discussed in detail that they would like to have data from all agencies within the County. Also went into detail with regards to more enhanced type of count systems such as video and sensor detection for bicyclists.

- F. Los Osos Valley Road Bike Lanes (Doris to Broderson) Yama County Public works discussed this concern with the BAC. This item will be a continued discussion item and County Public Works will bring in recommendation to the August meeting.
- 7. Project Updates (see staff report)
- 8. Future Agenda Items

Agenda items to be submitted to chair and secretary at least two (2) weeks before scheduled meeting. Agenda Item requests to include desired recommendation and discussion as well as any other items to be included in the staff report.

- A. US Bicycle Route 95 Through San Luis Obispo County
- 9. Adjourn Next meeting August 8, 2017

Five-Year Asphalt Concrete Overlay List

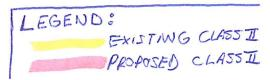
Date Approved: May 15, 2017

FY 2017 / 2018 Overlay Project

Road Number	Name	Section ID	From	То	Length (ft.)	PCI in 2016
5237	Airport Road	1120	Wellsona Rd.	1 mile N/O Wellsona Rd.	5280	13
5237	Airport Road	1130	1 mile N/O Wellsona Rd.	Estrella Road	2921	44
5501	Bennett Way	1110	South End	Vineyard Drive	2210	45
5501	Bennett Way	1120	Vineyard Dr.	Turkey Ranch Rd.	1323	41
2020	Branch Mill	4120	Urban Reserve Boundry	Huasna Rd.	4826	27
2020	Branch Mill	4150	Cecchetti Rd.	N. end	3970	16
2092	Higuera Street	3110	Begin Co. Maint Rd.	Hwy 101 N/B On ramp	2092	40
1514	Hutton Road	4120	Cuyama Lane	Vista Del Rio	2000	40
5186	Main Street, Templeton	1130	Vineyard Dr.	1st Street	3758	37
5186	Main Street, Templeton	1140	1st Street	Ramada Dr.	4894	50
5186	Main Street, Templeton	1150	Ramada Dr.	Theater Drive	650	57
4072	O'donovan Road	1110	Hwy 58	1 mile N/O Hwy 58	5280	22
4072	O'donovan Road	1120	1 mile N/O Hwy 58	2 miles N/O Hwy 58	5280	28
4072	O'donovan Road	1130	2 miles N/O Hwy 58	3 miles N/O Hwy 58	5280	20
4072	O'donovan Road	1140	3 miles N/O Hwy 58	4 miles N/O Hwy 58	5280	17
4072	O'donovan Road	1150	4 miles N/O Hwy 58	5 miles N/O Hwy 58	5280	20
4072	O'donovan Road	1160	5 miles N/O Hwy 58	Hwy 229	2950	29
				Total Length in Feet:	63,274	
***************************************				Total Length in Miles:	11.98	

FY 2018 / 2019 Overlay Project

Road Number	Name	Section ID	From	То	Length (ft.)	PCI in 2016	
1097	Air Park Drive	4110	Pier Ave.	Railroad St.	2015	43	
1099	Dewey Road	4110	Mendel Drive	Pershing Dr.	390	40	
5216	Geneseo Road	1220	River Crossing	Linne Rd.	5281	28	
5216	Geneseo Road	1230	Linne Rd.	1 mile N/O Linne Rd.	5280	40	
5216	Geneseo Road	1240	1 mile N/O Linne Rd.	2 miles N/O Linne Rd.	5280	13	



	991(-35-	CEL OF THE PARTY OF THE COMMENT	70 7 1813		Total Length in Miles:	13.97	
TULI TROPE AL	0202				Total Length in Feet:	73,742	
		Winery Road	1110	Vineyard Dr.	Las Tablas Road	1874	31
		Twenty Second Street *	4120	Highway 1	The Pike	3093	45
(eug.)		Twenty Second Street *	4110	Silver Spur Place	Hwy 1	1540	36
Carlo IVIII		Twenty Fourth Street	4110	Hwy 1	End of Co. Maint. Rd.	1309	29
		Truman Drive	4110	Norswing Dr.	Highway 1	446	45
31.08.05		Sunnyside Way	1110	Peacock Court	Petersen Ranch Rd.	552	44
mei		Santa Rita Road	1160	Vineyard Dr.	Templeton Hills Rd.	3036	
THE PARTY OF		Santa Rita Road	1150	Plum Orchard Ln.	Vineyard Drive	1846	17
Perial H		Rainbow Court	1110	South End	Petersen Ranch Rd.	325	36
- San Marie		Railroad Street	4110	Hwy. 1	Pershing Dr.	4055	38
		Pershing Drive	4110	Norswing Dr.	Hwy. 1	552	35
		Peacock Court	1120	Suncrest Dr.	Sunnyside Way	840	30
		Norswing Drive	4110	Mendel Drive	Pershing Dr.	250	35
5,757 0		Mendel Drive	4110	Air Park Dr.	Railroad St.	945	57
TABLE V		Linne Road	1150	3 miles E/O Penman Sprgs.	Geneseo Road	4133	7
		Linne Road	1140	2 Miles E/O Penman Sprgs.	3 Miles E/O Penman Sprgs.	5280	14
		Linne Road	1130	1mile E/O Penman Springs	2 miles E/O Penman Sprgs.	5280	31
		Linne Road	1120	Penman Springs Rd.	1 mile E/O Penman Springs.	5280	52
FIETE T		Las Tablas Road	1110	Winery Rd.	Booker Rd.	1550	16
		Geneseo Road	1290	Gentle Hills Rd.	Hwy 46	5280	22
		Geneseo Road Geneseo Road	1250 1280	2 miles N/O Linne Rd. Union Rd.	3 miles N/O Linne Rd. Gentle Hills Rd.	2750	27 32

FY 2019 / 2020 Overlay Project

Road Number	Name	Section ID	From	То	Length (ft.)	PCI in 2016
5331	Arlington Street	3110	Main Street	Cornwall Street	281	33
5091	Ascot Street	3110	West End	Patterson Place	259	27
5025	Benson Avenue	3120	Randall Drive	Ardath Drive	2996	48
5026	Berwick Drive	3110	Ardath Drive	Burton Drive	4161	48

LEGEND:



			Chaster Lane	761	8
xby Road	3110	Saint James Road		262	37
	3110	W. End		1000	30
	3110	Main St		579	45
	3110	West End		1651	27
	3110	S/E End		1983	30
	3120	Weymouth St.		1015	36
	3110	Exeter Lane		1204	35
	3110	Main Street (South)		2099	16
	3110	Charing Lane		183	3
	3120	West End		2674	3
	1150	Airport Road		7688	45
	1160	Pleasant Rd		5206	32
	1170	Ranchita Canyon Road	A CONTRACTOR OF THE PROPERTY O		47
		Main Street		The second secon	30
		Macleod Way			30
		South End			37
		Buckley Drive			48
		Wood Drive	The state of the s		39
		Saint Thomas Road		And the second s	54
		Benson Avenue			29
			2010-101-101-101-101-101-101-101-101-101		34
					28
			London Ave.		31
			Ardath Dr.		38
			Bradford Drive		35
		44.00-11-1-1-1-1-1-1-1-1-1-1-1-1-1-1-1-1-1	Benson Ave.		39
			Randall Drive		27
			Saint James Road		49
			Ferrasci Rd		32
			Eton Road		26
		***************************************	Buckingham Place		11
			Burton Drive		32
Village Lane			Sunbury Ave.		13
Warwick Street	3110		Coventry Lane	LEGEND:	1:
		radford Place 3110 ridge Street 3110 ridge Street 3110 radfif Dr. 3110 haring Lane 3120 hiswick Way 3110 royden Lane 3120 royden Lane 3120 ridge Street 3110 royden Lane 3120 Ratersong Way 3110 Pickert Lane 3110 Pickert Lane 3110 Pickwick Lane 3110 Pickwick Lane 3120 Pineridge Drive 3120 Randall Drive 3120 Randall Drive 3120 Saint Thomas Avenue 3120 Saint Thomas Avenue 3110 Saint Thomas Avenue 3110 School House Lane 3110 Smith Court 3110 Village Lane 3110	adford Place adford Place altidge Street auckingham Place ardiff Dr. bring Lane biswick Way ardiff Dr. alting Lane ardiff Dr. alting Lane ardiff Dr. alting Lane biswick Way ardiff Dr. alting Lane ardiff Dr. alting Lane biswick Way alting Exeter Lane alting Lane ardiff Dr. alting Lane biswick Way alting Exeter Lane alting Lane al	Asy Koad and Pierce Avenue and Free Avenue and Ford Place and Street and Ford Place and Street (South) And Street (North) And Street (South) And Street (North) And Street and S	Saint James Road Chester Lane 262


LEGEND: EXISTANG CLASS II PROPOSED CLASS I

5137	Weymouth Street	3120	Charing Lane	Sunbury Avenue	1902	34
	Wood Drive	3110	Eton Road	Patterson Place	2074	36
				Total Length in Feet:	70,851	
The Carlotte		4 3 3 3		Total Length in Miles:	13.42	

FY 2020 / 2021 Overlay Project

Road Number	Name	Section ID	From	То	Length (ft.)	PCI in 2016
1284	Avocado Avenue	4110	Bennett St.	Knotts St.	714	30
1053	Avocado Street	4120	Dana St.	Price St.	382	32
1059	Ballard Street	4110	Bennett Street	Thompson Road	461	36
1052	Bennett Street	4110	Ballard St.	Savage St.	952	26
1272	Bennett Street	4110	Avocado St.	Thompson Ave.	504	51
1049	Branch Street	4110	Mallagh St.	Thompson Ave.	919	21
1049	Branch Street	4120	Thompson Ave.	Beechnut Ave.	1105	58
1057	Burton Street	4120	Bee Street	Branch Street	880	37
1253	1253 Camino Caballo		Pomeroy Rd.	East End Co. Maint. Rd	2116	47
1208	1208 Camino Del Oro		Calle Cielo	Las Flores Dr.	2000	38
5264	5264 Chimney Rock Road		Adelaida Rd	1 mile E/O Adeleida Rd	5280	34
5264	Chimney Rock Road	1210	1 mile E/O Adelaida Rd	2 miles E/O Adeleida Rd	5280	55
5264	Chimney Rock Road	1220	2 miles E/O Adelaida Rd	3 miles E/O Adelaida Rd	5280	42
5264	Chimney Rock Road	1230	3 miles E/O Adeleida Rd	4 miles E/O Adelaida Rd	5280	39
5264	Chimney Rock Road	1240	4 miles E/O Adeleida Rd	5 miles E/O Adelaida Rd	5280	28
5264	Chimney Rock Road	1250	5 miles E/O Adelaida Rd	Nacimiento Lake Dr.	3945	40
1162	Cuyama Lane	4110	West end	Hutton Rd.	733	34
1050	Dana Street	4110	Sparks St.	Thompson Ave.	1685	37
1050	Dana Street	4120	Thompson Ave.	N End	1681	30
1275	Dawn Road	4120	Sun Dale Rd.	Calle Fresa	5152	34
1324	Glenhaven Place	4110	Hetrick Road	Amber Way	2100	43
1200	Hazel Lane *	4110	Tefft St.	Division St.	3000	46
1265	Hetrick Avenue	4120	Glenhaven Pl.	Ridge Road	500	75

LEGENO:



1283	Knotts Street	4110	Thompson Ave.	Cedarwood Dr.	1684	33
	La Cumbre Lane	4110	Calle Del Sol	Las Flores Dr.	1733	30
1061	Los Berros Road (One Lane)	4110	Valley Rd.	Falcon Crest Dr.	2540	74
1061	Los Berros Road (One Lane)	4120	Falcon Crest Dr.	El Campo Rd.	4293	68
1055	Mallagh Street *	4110	Bennett Street	Tefft St.	1140	39
	Oakglen Avenue	4130	Bermuda Place	Tefft St.	4514	43
	Oakglen Avenue	4140	Tefft St.	North End	4784	37
1063	Price Street	4110	Thompson Ave.	Cedarwood Ave.	1703	46
1063	Price Street	4120	Sparks St.	Thompson Ave.	1640	42
1060	Savage Street	4110	End	Bennett St.	140	1
1282	Vintage Street	4110	Thompson Ave.	Cedarwood Dr.	1685	35
				Total Length in Feet:	81,085	
				Total Length in Miles:	15.36	

FY 2021 / 2022 Overlay Project

Road Number	Name	Section ID	From	То	Length (ft.)	PCI in 2016
1077	Brisa Blanda Drive	4110	Camino Contento	Camino Del Rey	962	18
1076	Camino Contento	4110	Halcyon Rd.	End	725	9
1075	Camino Del Rey	4110	Halcyon Road	End	959	25
5215	Camp 8 Road	1110	Creston Road	1 mile W/O Creston Road	5280	35
5215	Camp 8 Road	1120	1 mile W/O Creston Road	Lamplighter Way	5292	46
5215	Camp 8 Road	1130	Lamplighter Way	Highway 41	4695	32
5285	Cholame Valley Road	1110	Highway 46	1 mile N/O Hwy 46	5280	16
5285	Cholame Valley Road	1120	1 mile N/O Hwy 46	2 miles N/O Hwy 46	5280	0
5285	Cholame Valley Road	1130	2 miles N/O Hwy 46	Begin new pavement	1792	1
5285	Cholame Valley Road	1160	End of new AC	Monterey County Line	4081	8
1136	Dower Avenue	4110	South End	La Due St.	497	25
1022	El Cerrito Drive	4110	End	La Loma Dr.	1390	25
6041	Indian Valley Road	1110	Cross Canyons Road	1 mile N/O Cross Cyn. Rd.	5280	36
6041	Indian Valley Road	1120	1 mile N/O Cross Cyn. Rd.	Vineyard Canyon Rd.	1791	45
6041	Indian Valley Road	1130	Vineyard Canyon Road	1 mile N/O Vinyard Cyn. Rd.	5280	4

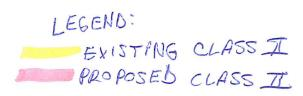
LEGENO:

EXISTING CLASS:

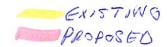
PROPOSED CLASS:

6041	Indian Valley Road	1140	1 mile N/O Vinyard Cyn. Rd.	Monterey County Line	5472	4
1135	La Due Street	4110	Helena St.	Halcyon Rd	1063	25
1023	La Joya Drive	4110	La Loma Dr.	End	1311	33
1134	Temple Street	4110	Helena St.	Halcyon Rd.	1078	34
6042	Vineyard Canyon Road	1110	Indian Valley Rd.	1 mile N/O Indian Valley Rd.	5280	12
6042	Vineyard Canyon Road	1120	1 mile N/O Indian Valley Rd.	Monterey County Line	2932	14
5520	Willow Creek Road	1130	Las Tablas Willow Creek	Mile Post 2.124	4594	22
5520	Willow Creek Road	1140	Mile Post 2.124	Mile Post 3.124	5280	18
5520	Willow Creek Road	1150	Mile Post 3.124	Peachy Canyon Road	5430	29
3320				Total Length in Feet:	81,024	
				Total Length in Miles:	15.35	

^{*} Note: Review for complete street elements.



MAINT. DISTRICT	FY	Street ID	RoadName	Section ID	BegLocation	EndLocation	Width	Length	Area	Current PCI	Inspected PCI	Inspected Date	Tier	ADT	Urban/ Rural	FC	Maint. Area	Surface Type	Maintenance Treatment	Treatment Date	Community
1	17/18	5255	Adelaida Road	1120	Klau Mine Rd	Toyon Way	22	3509	77198	73	76	7/25/2013	TIER 1	1122	R	COL	N1	AC/AC	Chip Seal 1/4 Inch	9/25/2009	
1	17/18	5255	Adelaida Road	1130	Toyon Way	Vineyard Drive	22	3518	77396	70	73	7/25/2013	TIER 1	1122	R	COL	N1	AC/AC	Chip Seal 1/4 Inch	9/25/2009	
1	17/18	5255	Adelaida Road	1140	Vineyard Dr.	1 mile E/O Vinyard Dr.	22	5280	116160	79	81	7/25/2013	TIER 1	1122	R	COL	N1	AC/AC	Chip Seal 1/4 Inch	9/25/2009	
1	17/18	5255	Adelaida Road	1170	1 mile E/O Adara Rd.	2 miles E/O Adara Rd.	22	5280	116160	73	76	7/25/2013	TIER 1	1122	R	COL	N1	AC/AC	Chip Seal 1/4 Inch	9/25/2009	
1	17/18	5255	Adelaida Road	1190	3 miles E/O Adara Rd.	4 miles E/O Adara Rd.	22	5280	116160	78	80	7/25/2013	TIER 1	1122	R	COL	N1	AC/AC	Chip Seal 1/4 Inch	9/25/2009	
1	17/18	5255	Adelaida Road	1200	4 miles E/O Adara Rd.	Stag's Leap Way	22	5508	121176	62	66	7/25/2013	TIER 1	1122	R	COL	N1	AC/AC	Chip Seal 1/4 Inch	9/25/2009	
1	17/18	5255	Adelaida Road	1210	Stag's Leap Way	1 mile E/O Stag's Leap Way	23	5280	121440	73	76	7/25/2013	TIER 1	1122	R	COL	N1	AC/AC	Chip Seal 1/4 Inch	9/25/2009	
1	17/18	5255	Adelaida Road	1220	1 mile E/O Stag's Leap Way	Vine Hill Ln	23	1720	39560	81	83	7/25/2013	TIER 1	1122	R	COL	N1	AC/AC	Chip Seal 1/4 Inch	9/25/2009	
1	17/18	5265	Cypress Mountain Dr.	1110	Klau Mine Road	1 mile W/O Klau Mine Rd.	21	5280	110880	77	80	7/19/2013	TIER 1	25	R	RES	N1	AC			
	17/18	5265	Cypress Mountain Dr.	1130	2 miles E/O Klau Mine Rd.	3 miles E/O Klau Mine Rd.	21	5280	110880	74	78	7/19/2013	TIER 1	25	R	RES	N1	AC			
1	10.000.000			1110	Estrella Rd.	1 mile E/O Estrella Rd.	23	5280	121440	81	83	6/18/2013	TIER 1	1016	R	COL	N3	AC/AC	Chip Seal 1/4 Inch	9/15/2009	
1	17/18	5518	Hog Canyon Road			Independence Ranch Pl.	23	1597	36731	77	79	6/18/2013	TIER 1	1016	R	COL	N3	AC/AC	Chip Seal 1/4 Inch	9/15/2009	
1	17/18	5518	Hog Canyon Road	1120	1 mile N/O Estrella Rd.		22	5280	116160	75	78	6/18/2013	TIER 1	1016	R	COL	N3	AC/AC	Chip Seal 1/4 Inch	9/15/2009	
1	17/18	5518	Hog Canyon Road	1130	Independence Ranch Place	1 mile N/O Indepenance Ranch		1991	43802	85	88	6/18/2013	TIER 1	1016	R	COL	N3	AC/AC	Chip Seal 1/4 Inch	9/15/2009	
1	17/18	5518	Hog Canyon Road	1140	1 mile N/O Indepenance Ranch	Buckhorn Ridge PI.	22	4823	106106	83	85	6/18/2013	TIER 1	1016	R	COL	N3	AC/AC	Chip Seal 1/4 Inch	9/15/2009	
1	17/18	5518	Hog Canyon Road	1150	Buckhorn Ridge Place	Von Dollon Rd.	22	_		_	65	6/18/2013	TIER 1	1016	R	COL	N3	AC	Oraș Cour II V II MII		NORTH PASO
11	17/18	5518	Hog Canyon Road	1180	2 miles N/O Von Dollen Rd.	3 miles N/O Von Dollen Rd.	16	5280	84480	59					R	COL	N1	AC		-	WEST PASO
1	17/18	5153	Klau Mine Road	1120	1 mile E/O Cypress Mtn. Rd.	2 miles E/O Cypress Mtn. Rd.	15	5280	79200	61	66	7/19/2013	TIER 1	110		-			Object of March	9/25/2009	NORTH PASO
1	17/18	5277	Nacimiento Lake Drive	1110	Mountain Spring Rd	1 mile w/o Mountain Spring	40	5280	211200	81	85	7/10/2013	TIER 1	4500	R	ART	N1	AC	Chip Seal 1/4 Inch		NORTH PASO
1	17/18	5244	Peachy Canyon Road	1110	Vineyard Dr.	Willow Creek Rd.	20	2954	59080	73	76	7/23/2013	TIER 1		R	RES	N1	AC	Chip Seal 1/4 Inch	9/28/2009	
1	17/18	5244	Peachy Canyon Road	1130	1 mile E/O Willow Crk. Rd.	2 miles E/O Willow Crk. Rd.	22	5280	116160	71	74	7/23/2013	TIER 1		R	RES	N1	AC/AC	Chip Seal 1/4 Inch	9/28/2009	
1	17/18	5244	Peachy Canyon Road	1140	2 miles E/O Willow Crk. Rd.	3 miles E/O Willow Crk. Rd.	22	5280	116160	73	76	7/23/2013	TIER 1		R	RES	N1	AC/AC	Chip Seal 1/4 Inch	9/28/2009	
1	17/18	5244	Peachy Canyon Road	1150	3 miles E/O Willow Crk. Rd.	4 miles E/O Willow Crk. Rd.	22	5280	116160	81	83	7/23/2013	TIER 1		R	RES	N1	AC/AC	Chip Seal 1/4 Inch	9/28/2009	
1	17/18	5244	Peachy Canyon Road	1160	4 miles E/O Willow Crk. Rd.	5 miles E/O Willow Crk. Rd.	21	5280	110880	75	77	7/23/2013	TIER 1		R	RES	N1	AC/AC	Chip Seal 1/4 Inch	9/28/2009	
1	17/18	5244	Peachy Canyon Road	1170	5 miles E/O Willow Crk, Rd.	6 miles E/O Willow Crk. Rd.	20	4713	94260	73	76	7/23/2013	TIER 1		R	RES	N1	AC/AC	Chip Seal 1/4 Inch	9/28/2009	
1	17/18	5244	Peachy Canyon Road	1180	6 miles E/O Willow Crk. Rd.	7 miles E/O Willow Crk, Rd.	21	5280	110880	75	77	7/23/2013	TIER 1		R	RES	N1	AC/AC	Chip Seal 1/4 Inch	9/28/2009	
				1190	7 miles E/O Willow Crk. Rd.	8 miles E/O Willow Crk. Rd.	22	5280	116160	68	71	7/23/2013	TIER 1		R	RES	N1	AC/AC	Chip Seal 1/4 Inch	9/28/2009	
1	17/18	5244	Peachy Canyon Road	20000	9 miles E/O Willow Crk. Rd.	Merry Hill Rd PRCL	22	2935	64570	76	78	7/23/2013	TIER 1		R	RES	N1	AC/AC	Chip Seal 1/4 Inch	9/28/2009	
1	17/18	5244	Peachy Canyon Road	1210		Enchanted Hills Ln.	21	5280	110880	66	68	7/15/2013	TIER 1		R	RES	N3	AC	Chip Seal 1/4 Inch	9/15/2009	
1	17/18	6052	Ranchita Canyon Road	1110	Estrella Rd.		21	4192	88032	68	71	7/15/2013	TIER 1		R	RES	N3	AC	Chip Seal 1/4 Inch	9/15/2009	
1	17/18	6052	Ranchita Canyon Road	1120	Enchanted Hills Ln.	Von Dollen Rd.		2007-200		0000		7/25/2013	TIER 1		U	RES	N1	AC	Chip Gear 174 men	5710/2000	WEST PASO
1	17/18	5155	Shadow Canyon Road	1120	Shadow Mountain Road	1 mile N/O Shadow Mtn. Rd.	15	5280	79200	73	75		TIER 1		U	RES	N1	AC/AC	Overlay 1 Inch	5/2/2000	WEST PASO
1	17/18	5155	Shadow Canyon Road	1130	1 mile N/O Shadow Mtn. Rd.	North End	14	3927	54978	56	59	7/25/2013	1.0-1.1		_					9/15/2009	WEST FASO
1	17/18	6067	Von Dollen Road	1110	Ranchita Canyon Rd.	1 mile W/O Ranchita Cyn.	23	5280	121440	83	86	7/15/2013	TIER 1		R	COL	N3	AC/AC	Chip Seal 1/4 Inch		
1	17/18	6067	Von Dollen Road	1120	1 mile W/O Ranchita Cyn.	2 miles W/O Ranchita Cyn.	22	5280	116160	72	75	7/15/2013	TIER 1		R	COL	N3	AC/AC	Chip Seal 1/4 Inch	9/15/2007	
1	17/18	6013	Wellsona Road	1120	River Road	1 Mile E/O River Rd.	23	5280	121440	85	87	7/16/2013	TIER 1		R	RES	N3	AC	RECONSTRUCT STRUCTURE (AC)	5/31/2006	
1	17/18	6013	Wellsona Road	1130	1 Mile E/O River Rd.	2 Miles E/O River Rd.	23	5280	121440	81	83	7/16/2013	TIER 1		R	RES	N3	AC	RECONSTRUCT STRUCTURE (AC)	5/31/2006	
3	17/18	1245	Appaloosa Way	4110	Halcyon Rd. (South)	Halcyon Rd. (North)	29	3005	87145	56	59	8/27/2013	TIER 1		R	RES	S4	AC			NIPOMO
3	17/18	1318	Arabian Way	4110	Chamisal Ln.	Sevada Lane	30	2718	81540	76	79	8/28/2013	TIER 1		R	RES	S4	AC			
3	17/18	1385	Avenida Pelicanos	4110	The Pike	South End	36	334	12024	76	78	8/29/2013	TIER 1		U	RES	S4	AC			OCEANO
3	17/18	1448	Bogey Place	4110	Birdie Lane	El Campo Rd.	27	253	6831	60	64	8/27/2013	TIER 1		R	RES	S4	AC			NIPOMO
3	17/18	1250	Brentwood Circle	4110	Woodland Hills Rd. (W)	Woodland Hills Rd.(E)	30	1299	38970	62	65	8/27/2013	TIER 1		R	RES	S4	AC			NIPOMO
3	17/18	5092	Burton Drive	3140	Highway 1	Main Street	32	5458	174656	61	64	8/5/2013	TIER 1	3682	U	COL	S5	AC/AC	Overlay 1 Inch	6/18/2007	CAMBRIA
3	17/18	1074	Callender Road	4120	Matilija Ln	End	24	2211	53064	74	77	8/23/2013	TIER 1	1112		RES	S4	AC			NIPOMO
3	17/18	1292	Cameo Way	4110	Halcyon Rd.	End	22	1175	25850	62	65	8/27/2013	TIER 1		R	RES	S4	AC			NIPOMO
3	17/18	1503	Christmas Tree Place	4110	Casitas St.	Tierra Nueva Ln	32	1092	34944	66	69	9/3/2013	TIER 1		U	RES	S4	AC			OCEANO
				4110	End	Crest Street	38	132	5016	69	71	8/29/2013	TIER 1		U	RES	S4	AC			OCEANO
3	17/18	1268	Cove Court	_			33	780	25740	64	66	8/29/2013	TIER 1	—	U	RES	S4	AC			OCEANO
3	17/18	1267	Crest Street	4110	Fourteenth St	The Pike	33	4376	170664	70	72	8/29/2013	TIER 1	3622	- 7	RES	S4	AC		 	NIPOMO
3	17/18	1393	El Campo Road	4110	Woodland Hills Rd.	Halcyon Rd.	20	1090	21800	65	67	8/29/2013	TIER 1	5022	U	RES	S4	AC			OCEANO
3	17/18	1182	Fourteenth Street	4110	South End W. End	Crest Street El Campo Rd.	24	702.24	16853.76	72	76	8/27/2013	TIER 1	-	R	RES	S4	AC	+		1
3	17/18	1475	Green Place		TAME OF THE OWNER OWNER OF THE OWNER		_	4597	114925	62	67	9/5/2013	TIER 1	2004	R	COL	S4	AC			NIPOMO
3	17/18	1079	Halcyon Road	4130	Red Tail Meadow Ln	Meadow Oak Dr.	25 34	261	8874	66	68	9/3/2013	TIER 1	2004	U	RES	S4	AC			OCEANO
3	17/18	1269	Henderson Lane	4110	Highway 1	End Tample Street	18	1010	18180	56	59	9/3/2013	TIER 1	-	U	RES	S4	AC			OCEANO
3	17/18	1513	Hiawatha Lane	4110	South End (Wilson)	Temple Street End	29	793	22997	62	65	9/3/2013	TIER 1		U	RES		AC			OCEANO
3	17/18	100,5000	Holden Avenue	4110	Twenty-Second St.		26	4300	111800	67	70	8/23/2013	TIER 1	-	R	RES		AC			NIPOMO
3	17/18	1211	Idyllwild Place	4120	Ralcoa Way	Guadalupe Rd		1000	,,,,,,,,,,,,,,,,,,,,,,,,,,,,,,,,,,,,,,,		67	8/28/2013	TIER 1	\vdash	R	RES		AC			
3	17/18	1353	Indian Hills Way	4110	Sevada Lane	Painted Sky Way	22	2609	57398	64	67	8/28/2013	HER 1		K	RES	54	AC			1



MAINT. DISTRICT	FY	Street ID	RoadName	Section ID	BegLocation	EndLocation	Width	Length	Area	Current PCI	Inspected PCI	Inspected Date	Tier	ADT	Urban/ Rural	FC	Maint. Area	Surface Type	Maintenance Treatment	Treatment Date	Community
3	17/18	1266	Island Court	4110	Fourteenth St.	End	42	319	13398	69	71	8/29/2013	TIER 1		U	RES	S4	AC			OCEANO
3	17/18	1096	Lakeside Avenue	4110	Pier Ave.	Aloha Pl.	23	1729	39767	74	76	8/29/2013	TIER 1	418	U	RES	S4	AC			OCEANO
3	17/18	1528	Lemon Ranch Way	4110	Guadalupe Rd.	E End	26	880	22880	74	77	8/23/2013	TIER 1		R	RES	S4	AC			
3	17/18	1061	Los Berros Road	4130	El Campo Rd.	Phelan Ranch Rd.	34	2885	98090	64	69	9/4/2013	TIER 1	4450	R	COL	S4	AC			
3	17/18	1061	Los Berros Road	4140	Phelan Ranch Rd.	Pomeroy Rd.	27	5252	141804	70	74	9/4/2013	TIER 1	4450	R	COL	S4	AC			
3	17/18	1061	Los Berros Road	T1911xt	Pomeroy Rd.	Quailwood Ln.	28	5354	149912	81	84	9/4/2013	TIER 1	4450	R	COL	S4	AC	RECONSTRUCT STRUCTURE (AC)	10/30/2006	
3	17/18	5145	Main Street Cambria	3110	Hwy. 1	Santa Rosa Crk. Rd.	27	5899	159273	68	72	8/2/2013	TIER 1	1100	υ	ART	S5	AC			CAMBRIA
3	17/18	5145	Main Street Cambria	3120	Santa Roasa Creek Road	Burton Drive	27	2500	67500	55	54	8/2/2013	TIER 1	1100	U	ART	S5	AC			CAMBRIA
3	17/18	5145	Main Street Cambria	3130	Burton Dr.	Cambria Drive	30	4050	121500	78	82	8/2/2013	TIER 1	1100	U	ART	S5	AC		1	CAMBRIA
3	17/18	5145	Main Street Cambria	3140	Cambria Drive	Windsor Blvd.	61	2866	174826	72	75	8/2/2013	TIER 1	1100	U	ART	S5	AC/AC	Overlay 2 Inch	12/3/2009	CAMBRIA
3	17/18	1094	McCarthy Avenue	4110	Strand Way	Lakeside Avenue	31	683	21173	73	76	8/29/2013	TIER 1	1005	U	RES	S4	AC	RECONSTRUCT STRUCTURE (AC)	1/20/2006	OCEANO
3	17/18	1426	Meadow Oak Drive	4110	South End	Halcyon Rd.	19	1006	19114	74	76	8/27/2013	TIER 1		R	RES	S4	AC			
3	17/18	1226	Mona Lei Court	4110	W. End	Scott Lee Drive	37	193	7141	64	66	9/3/2013	TIER 1		U	RES	S4	AC			OCEANO
	$\overline{}$			4110	South End	Callender Road	20	2218	44360	68	71	8/23/2013	TIER 1		R	RES	S4	AC			NIPOMO
3	17/18	1526	Monadella St.		COULT ETT	Twenty Second Street	24	827	19848	69	71	9/3/2013	TIER 1		U	RES	S4	AC			OCEANO
3	17/18	1084	Nipomo Street	4110	Front Street		33	809	26697	70	73	8/22/2013	TIER 1		R	RES	S4	AC			NIPOMO
3	17/18	1421	Oakmont Place	4110	West End	East End	20	3619	72380	- 66	68	9/3/2013	TIER 1	4300	U	RES	S4	AC			OCEANO
3	17/18	1124	Ocean St., Oceano	4110	Hwy 1	Twenty fifth St.	18	864	15552	61	64	8/28/2013	TIER 1	4300	R	RES	S4	AC			
3	17/18	1354	Painted Sky Way	4110	Sevada Lane	Indian Hills Way	28	1028	28784	72	74	8/27/2013	TIER 1	-	R	RES	S4	AC			NIPOMO
3	17/18	1382	Pinecone Way	4110	Halycon Rd.	Snocone Place		N. B. B. M.	2000-00-00-0		78	8/29/2013	TIER 1	2100	R	COL	S4	AC			
3	17/18	1034	Pomeroy Road	4120	Lyn Road	Apache Trail	23	5044	116012	74					R	COL		-	RECONSTRUCT STRUCTURE (AC)	4/25/2005	
3	17/18	1034	Pomeroy Road	4130	Apache Trail	Willow Rd.	24	5580	133920	76	80	8/29/2013	TIER 1	2100	R		S4 S4	AC AC	RECONSTRUCT STRUCTURE (AC)	4/25/2005	NIPOMO
3	17/18	1289	Ralcoa Way	4110	Hwy 1	Idyllwild Pl.	28	670	18760	76	79	8/23/2013	TIER 1		U	RES	S4 S4	AC			OCEANO
3	17/18	1109	Rice Street	4110	Thirteenth St.	Fifteenth St.	22	516	11352	76	79	8/29/2013	TIER 1	112	R	RES	S4 S4	AC			NIPOMO
3	17/18	1355	Sevada Lane	4110	El Campo Road	Arabian Way	20	3811	76220	68		8/28/2013	_	112		-		3/1/1/1			THI OMO
3	17/18	1355	Sevada Lane	4120	Arabian Way	Indian Hills Way	23	1821	41883	62	65	8/28/2013	TIER 1		U	RES	S4	AC			MESA
3	17/18	1196	Shadow Lane	4110	End (South)	Callender Rd.	26	685	17810	65	68	8/23/2013	TIER 1		R	RES	S4	AC			NIPOMO
3	17/18	1474	Silver Charm Drive	4110	Idyliwild Pl.	East End	26	1011	26286	66	69	8/23/2013	TIER 1		R	RES	S4	AC			1111.01110
3	17/18	1454	Snead Lane	4110	Hogan Court	Black Lake Canyon Dr.	33	340	11220	66	69	8/22/2013	TIER 1		R	RES	S4	AC			NIPOMO
3	17/18	1383	Snocone Place	4110	West End	E End	22	860	18920	73	75	8/27/2013	TIER 1	184	R	RES		AC			200 2002
3	17/18	1396	Spanish Trail	4110	Halcyon Rd.	North End	26	655	17030	65	67	8/27/2013	TIER 1		R	RES	S4	AC			NIPOMO
3	17/18	1145	Stanton Street	4110	Chesapeak Place	Los Berros Rd.	25	5862	146550	72	75	8/28/2013	TIER 1		R	RES	S4	AC	RECONSTRUCT STRUCTURE (AC)	10/30/2006	
3	17/18	1322	Thoroughbred Place	4110	Welsh Lane	End (east)	30	925	27750	76	79	8/28/2013	TIER 1	600	R	RES	S4	AC			
3	17/18	1185	Twentieth Court	4110	Twentieth St.	North End	33	380	12540	73	76	8/29/2013	TIER 1		U	RES	S4	AC			OCEANO
3	17/18	1184	Twentieth Street	4110	South End	The Pike	32	1810	57920	64	66	8/29/2013	TIER 1		U	RES	S4	AC			OCEANO
3	17/18	1120	Twenty Fifth Street	4110	Highway 1	Wilmar Ave.	30	2186	65580	71	73	9/3/2013	TIER 1	935	U	RES	S4	AC			OCEANO
3	17/18	1119	Twenty Fourth Street	4120	S. End Barricade	The Pike, AGCL	22	1268	27896	67	70	9/3/2013	TIER 1	2955	U	RES	S4	AC			OCEANO
3	17/18	1083	Twenty Second Street	4120	Highway 1	The Pike	23	3093	71139	61	64	9/3/2013	TIER 1	137	U	RES	S4	AC			OCEANO
3	17/18	1118	Twenty Third Street	4110	Hwy 1	The Pike	24	3075	73800	57	60	9/3/2013	TIER 1	303	U	RES	S4	AC			OCEANO
		1000000	A STATE OF THE PARTY OF THE PAR	4110	Highway 1	A.G. City Limit (by bridge)	33	2058	67914	73	75	9/5/2013	TIER 1	6000	R	ART	S4	AC/AC	Overlay 1 Inch	5/2/2000	
3	17/18	1140	Valley Road		,	Black Lake Canyon Dr.	33	517	17061	66	69	8/22/2013	TIER 1		R	RES		AC			NIPOMO
3	17/18	1455	Vardon Court	4110	S. End	Black Lake Canyon Dr. Black Lake Canyon Dr.	24	2740	65760	65	68	8/22/2013	TIER 1	-	R	RES	_	AC			
3	17/18	1374	Via Concha	4120	Willow Rd.		18	465	8370	75	77	8/23/2013	TIER 1		R	RES	_	AC		-	NIPOMO
3	17/18	1443	Via Zacata	4110	End	Guadalupe Road		91,536	1904	63	66	8/28/2013	TIER 1	-	R	RES	_	AC		-	
3	17/18	1447	Viejo Rd.	4110	Stanton St.	End of pavement	16	119	1001				_	202	- 00	-	_				OCEANO
3	17/18	1126	Warner Street	4120	Nineteenth St.	Twenty Second St.	22	1008	22176	59	62	8/29/2013	TIER 1	302	U	RES	2000	AC			CEANO
3	17/18	1323	Welsh Lane	4110	Thoroughbred PI.	End	30	381	11430	68	70	8/28/2013	TIER 1		R	RES		AC			
3	17/18	1437	Westhampton Drive	4110	West End	Zenon Way	18	1926	34668	66	69	8/27/2013	TIER 1		R	RES		AC			
3	17/18	1197	Winterhaven Way	4110	Hwy 1	Callender Rd.	25	2631	65775	57	61	8/23/2013	TIER 1		R	RES		AC			NIPOMO
3	17/18	1249	Woodland Hills Road	4110	El Campo Rd.	Highway 1	20	3232	64640	70	73	8/27/2013	TIER 1		R	RES	S4	AC	_		NIPOMO
56.57	MILES															,			_		
1	18/19	6046	Adobe Road	1110	Gravel	Airport Road	21	3737	78477	74	76	7/15/2013	TIER 1		R	RES		AC			
1	18/19	5237	Airport Road	1110	Paso Robles City Limit	Wellsona Rd.	22	2643	58146	88	90	7/15/2013	TIER 1	3964	R	COL	N3	AC/AC	Overlay 2 Inch	10/30/2007	
1	18/19	5237	Airport Road	1130	561ft. N/O Wellsona Rd.	Estrella Road	27	2921	78867	62	67	7/15/2013	TIER 1	3964	R	COL	N3	AC			
1	18/19	5551	East Centre St.	1110	First Street	Toby Way	25	2466	61650	87	90	6/20/2013	TIER 1		U	RES	N3	AC/AC	Overlay 2 Inch	8/15/2010	SHANDON
1	18/19	5216	Geneseo Road	1250	2 miles N/O Linne Rd.	3 miles N/O Linne Rd.	22	5280	116160	74	78	6/24/2013	TIER 1	1000	R	COL	N3	AC			
	101.10			1260	Moon Valley Road	Union Rd.	23	4323	99429	67	72	6/24/2013	TIER 1	1000	R	COL		AC			
1	18/19	5216	Geneseo Road	1200	WOOH Valley ROAG	omon ita.	23	4020	00423			1	1	1.550		1		1	1		



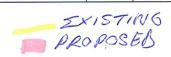
MAINT. DISTRICT	FY	Street ID	RoadName	Section ID	BegLocation	EndLocation	Width	Length	Area	Current PCI	Inspected PCI	Inspected Date	Tier	ADT	Urban/ Rural	FC	Maint. Area	Surface Type	Maintenance Treatment	Treatment Date	Community
1	18/19	5288	Grace Drive	1120	Ross Drive	South End	18	628	11304	69	72	6/20/2013	TIER 1		R	RES	N3	AC			
1	18/19	4382	Hanging Tree Lane	1110	N. End	Neal Spring Rd.	26	3469	90194	83	85	7/11/2013	TIER 1		R	RES	N3	AC			
1	18/19	5236	Jardine Road	1110	Hwy 46	Paso Robles CL	28	6430	180040	75	79	6/21/2013	TIER 1	4061	R	COL	N3	AC	Chip Seal 1/4 Inch	9/12/2009	PASO ROBLES
1	18/19	5387	Martingale Circle	1110	Estrella Rd. (West)	1 mile W/O Estrella Road (East	19	5280	100320	63	66	6/19/2013	TIER 1		R	RES	N3	AC			
1	18/19	5387	Martingale Circle	1120	1 mile E/O Estrella Road (East	Estrella Road (East)	19	3043	57817	79	82	6/19/2013	TIER 1		R	RES	N3	AC			
1	18/19	5277	Nacimiento Lake Drive	1130	2 miles w/o Mountain Spring	Oak Flat Road (East)	40	3523	140920	81	83	7/10/2013	TIER 1	4500	R	ART	N5	AC	Chip Seal 1/4 Inch	9/25/2009	
1	18/19	5277	Nacimiento Lake Drive	1140	Oak Flat Road (East)	Mustard Creek Road	33	3438	113454	79	81	7/10/2013	TIER 1	4500	R	ART	N5	AC	Chip Seal 1/4 Inch	9/25/2009	
1	18/19	5277	Nacimiento Lake Drive	1150	Mustard Creek Road	Oak Flat Road (West)	40	4349	173960	80	82	7/10/2013	TIER 1	4500	R	ART	N5	AC	Chip Seal 1/4 Inch	9/25/2009	
1	18/19	5277	Nacimiento Lake Drive	1160	Oak Flat Road (West)	1 mile w/o Oak Flat Road (West	34	5280	179520	83	87	7/10/2013	TIER 1	4500	R	ART	N5	AC	Chip Seal 1/4 Inch	9/25/2009	
1	18/19	5277	Nacimiento Lake Drive	1170	1 mile w/o Oak Flat Rd (W)	San Marcos Road	33	2451	80883	81	83	7/10/2013	TIER 1	4500	R	ART	N5	AC	Chip Seal 1/4 Inch	9/25/2009	
1	18/19	5277	Nacimiento Lake Drive	1180	San Marcos Road	1 mile W/O San Marcos Road	31	5280	163680	82	86	7/10/2013	TIER 1	4500	R	ART	N5	AC	Chip Seal 1/4 Inch	9/25/2009	
1	18/19	5277	Nacimiento Lake Drive	1190	1 mile W/O San Marcos Road	Chimney Rock Rd.	32	4904	156928	80	84	7/10/2013	TIER 1	4500	R	ART	N5	AC	Chip Seal 1/4 Inch	9/25/2009	
1	18/19	5277	Nacimiento Lake Drive	1210	Chimney Rock Road	1 mile w/o Chimney Rock Rd	25	5280	132000	90	97	7/10/2013	TIER 1	4500	R	ART	N5	AC	RECONSTRUCT STRUCTURE (AC)	10/25/2012	
1	18/19	5277	Nacimiento Lake Drive	1220	1 mile w/o Chimney Rock Rd	Frazier Road	24	5146	123504	90	99	7/10/2013	TIER 1	4500	R	ART	N5	AC	RECONSTRUCT STRUCTURE (AC)	10/25/2012	
1	18/19	5277	Nacimiento Lake Drive	1230	Frazier Road	1 mile w/o Frazier Road	26	5280	137280	90	97	7/11/2013	TIER 1	4500	R	ART	N5	AC	RECONSTRUCT STRUCTURE (AC)	10/25/2012	
1	18/19	5277	Nacimiento Lake Drive	1240	1 mile w/o Frazier Road	2 miles' w/o Frazier Road	27	5280	142560	90	96	9/9/2013	TIER 1	4500	R	ART	N5	AC	Chip Seal 5/16 Inch	7/10/2013	
1	18/19	5277	Nacimiento Lake Drive	1250	2 miles w/o Frazier Road	3 miles' w/o Frazier Road	26	5280	137280	88	93	7/11/2013	TIER 1	4500	R	ART	N5	AC			
1	18/19	5277	Nacimiento Lake Drive	1260	3 miles' w/o Frazier Rd	4 miles w/o Frazier Rd	26	5280	137280	90	97	9/9/2013	TIER 1	4500	R	ART	N5	AC	Chip Seal 5/16 Inch	7/10/2013 7/18/2013	
1	18/19	5277	Nacimiento Lake Drive	1270	4 miles w/o Frazier Rd	Bluegill Drive	33	3585	118305	89	94	9/9/2013	TIER 1	4500	R	ART	N5	AC AC	Chip Seal 5/16 Inch	7/18/2013	
1	18/19	5277	Nacimiento Lake Drive	1280	Bluegill Drive	Begin Monterey Co. Maint.	24	3459	83016	77	. 81	7/11/2013	TIER 1	4500	R	ART	N5 N5	AC	Chip Seal 5/16 Inch	7/10/2013	
1	18/19	5277	Nacimiento Lake Drive	1290	Begin SLO Co. Maint. Rd.	Interlake Drive	25	3868 5280	96700 121440	90 89	96 94	9/9/2013	TIER 1	4500	R	ART	N5	AC	Chip Seal of 16 Inch	7/10/2013	
1	18/19	5277	Nacimiento Lake Drive	1300	Interlake Drive	1 mile n/o Interlake Drive Monterey County Line	24	2920	70080	72	75	9/9/2013	TIER 1		R	ART	N5	AC			
1	18/19	5277	Nacimiento Lake Drive Starkey Road	1310	1 mile n/o Interlake Drive Highway 41	Truesdale Road	22	5342	117524	59	62	6/25/2013	TIER 1	-	R	RES	N3	AC			
1	18/19	5230	Union Road	1110	Begin Co. Maint, Rd.	1 mile E/O begin Co. Rd.	22	5280	116160	85	88	6/21/2013	TIER 1	4640	R	COL	N3	AC	RECONSTRUCT STRUCTURE (AC)	5/31/2006	
1	18/19	5230	Union Road	1120	1 mile E/O begin Co. Rd.	Penman Springs Road	23	4326	99498	82	85	6/21/2013	TIER 1	4640	R	COL	N3	AC	RECONSTRUCT STRUCTURE (AC)	5/31/2006	
1	18/19	5230	Union Road	1130	Penman Springs Road	1 mile E/O Penman Springs Rd	23	5280	121440	71	76	6/21/2013	TIER 1	4640	R	COL	N3	AC	RECONSTRUCT STRUCTURE (AC)	5/31/2006	
1	18/19	5230	Union Road	1140	1 mile e/o Penman Springs Rd	2 miles e/o Penman Springs	23	5280	121440	68	73	6/24/2013	TIER 1	4640	R	COL	N3	AC	RECONSTRUCT STRUCTURE (AC)	5/31/2006	
1	18/19	5230	Union Road	1160	Branch Rd.	Geneseo Road	24	5485	131640	82	85	6/24/2013	TIER 1	4640	R	COL	N3	AC	RECONSTRUCT STRUCTURE (AC)	5/31/2006	
1	18/19	5230	Union Road	1170	Geneseo Road	1 mile E/O Geneseo Rd.	23	5280	121440	69	73	6/24/2013	TIER 1	4640	R	RES	N3	AC	RECONSTRUCT STRUCTURE (AC)	5/31/2006	
1	18/19	5230	Union Road	1180	1 mile E/O Geneseo Rd.	HWY 46	23	5521	126983	76	79	6/24/2013	TIER 1	4640	R	RES	N3	AC	RECONSTRUCT STRUCTURE (AC)	5/31/2006	
3	18/19	5043	Alban Place	3110	Ardath Drive	Kenneth Drive	18.7	416	7779.2	78	80	8/6/2013	TIER 1		U	RES	S5	AC	_		CAMBRIA
3	18/19	5067	Arliss Drive	3110	Pickwick Lane	Londonderry Lane	21	1085	22785	57	60	8/5/2013	TIER 1		U	RES	S5	AC			CAMBRIA
3	18/19	5024	Astor Lane	3110	Benson Avenue	Saint Thomas Avenue	20	2260	45200	72	74	8/7/2013	TIER 1		U	RES	S5	AC			CAMBRIA
3	18/19	5005	Atwell Street	3110	Marlborbough Lane	Windsor Blvd	20	609	12180	81	84	8/8/2013	TIER 1		U	RES	S5	AC	Chip Seal 1/4 Inch	9/14/2009	CAMBRIA
3	18/19	3175	Avon Avenue	3110	Norwich Avenue	Ardath Drive	30	2031	60930	60	63	8/7/2013	TIER 1	235	U	RES	S5	AC			CAMBRIA
3	18/19	5058	Bradford Road	3110	Spencer St.	Pineridge Rd.	19.4	234	4539.6	59	62	8/5/2013	TIER 1		R	RES	S5	AC/AC	Overlay 2 Inch	3/15/1998	CAMBRIA
3	18/19	5149	Bridge Street	3120	Main Street	Cemetary Entrance	18	4947	89046	72	75	7/17/2013	TIER 1	1868	U	RES	S5	AC			CAMBRIA
3	18/19	5505	Brighton Lane	3110	Wellington Dr.	N. End	21	734	15414	64	67	7/17/2013	TIER 1		U	RES	S5	AC			CAMBRIA
	18/19	5298	Buckley Drive	3110	Cambria Pines Road (W End)	Cambria Pines Road (E End)	30	3830	114900	71	73	7/10/2013	TIER 1	-	U	RES	S5	AC			CAMBRIA
3		_		3110	Jespersen Road	Hoover Ave.	27	3777	101979	56	61	9/9/2013	TIER 1	4854	U	COL	S5	AC			SLO
3	18/19	2089	Buckley Road			End of Co. Maint. Rd.	16	1423	22768	83	86	8/5/2013	TIER 1	3682	U	RES	S5	AC			CAMBRIA
3	18/19	5092	Burton Drive	3110	Ellis St.	Ardath Dr.	19	1275	24225	56	59	8/5/2013	TIER 1	3682	U	RES	S5	AC			CAMBRIA
3	18/19	5092	Burton Drive	3120	Berwick Dr.	7.000.01		626	13772	82	84	8/6/2013	TIER 1	3002	U	RES	S5	AC			CAMBRIA
3	18/19	5052	Camborne Place	3110	Newport Ave.	Fern Dr.	22				83		-	200	U	RES	S5 S5	AC			CAMBRIA
3	18/19	5356	Cambria Pines Road	3110	MP 0.301	E End	24	5361	128664	80		7/10/2013	TIER 1	366	-			115,700			
3	18/19	5134	Canterbury Lane	3110	Warwick St.	Sunbury Ave.	20	1244	24880	70	73	7/17/2013	TIER 1	-	U	RES		AC			CAMBRIA
3	18/19	5271	Castillo Drive	3110	Vista Del Mar	North End / (COP)	38	2485	94430	80	83	7/10/2013	TIER 1		R	RES		AC			SAN SIMEON
3	18/19	5007	Castle St.	3110	Sherwood Dr.	Marlborough Ln.	20	959	19180	82	84	8/8/2013	TIER 1		U	RES	200	AC	Chip Seal 1/4 Inch	9/17/2009	CAMBRIA
3	18/19	5097	Center Street	3110	Burton Dr.	Bridge St.	24	350	8400	81	83	8/2/2013	TIER 1	1500	U	RES		AC/AC	Overlay 1 Inch	5/2/2000	CAMBRIA
3	18/19	5300	Chelsea Lane	3110	Brighton Lane	East End	33	359	11847	83	86	7/17/2013	TIER 1		U	RES	2000	AC			CAMBRIA
3	18/19	5044	Cowper Street	3110	Begin AC	Ardath Dr.	20	305	6100	59	62	8/7/2013	TIER 1		U	RES	-	AC			CAMBRIA
3	18/19	5297	Dover Lane	3110	End	Charing Lane	36	104	3744	83	86	7/10/2013	TIER 1		U	RES	S5	AC			CAMBRIA
3	18/19	5039	Dreydon Avenue	3110	Berwick Drive	Tweed Avenue	23	2005	46115	65	68	8/7/2013	TIER 1		U	RES	S5	AC			CAMBRIA
		5511	Duncan Road	1110	Las Tables Rd.	Petersen Ranch Rd.	37	1417	52429	80	83	8/5/2013	TIER 1		U	RES	S5	AC	Chip Seal 1/4 Inch	11/10/2009	TEMPLETON
3	18/19							1	100		-		-	_	+	-	-	_			100000000000000000000000000000000000000
3		_	Filis Avenue	3110	South End	Richard Avenue	20	1314	26280	64	67	8/5/2013	TIER 1		U	RES	S5	AC			CAMBRIA
3 3	18/19	5382 5048	Ellis Avenue Emerson Road	3110 3120	South End Begin AC	Richard Avenue	20	1314 641	26280 13461	64 82	67 84	8/5/2013 8/6/2013	TIER 1		U	RES	-	AC AC			CAMBRIA



MAINT. DISTRICT	FY	Street ID	RoadName	Section ID	BegLocation	EndLocation	Width	Length	Area	Current PCI	Inspected PCI	Inspected Date	Tier	ADT	Urban/ Rural	FC	Maint. Area	Surface Type	Maintenance Treatment	Treatment Date	Community
3	18/19	5335	Exotic Gardens Road	3110	Highway 1	End	23	1059	24357	74	77	9/4/2013	TIER 1		R	RES	S5	AC			CAMBRIA
3	18/19	5010	Fallbrook Street	3110	Windsor Blvd.	Marlborough Lane	18	609	10962	79	81	8/8/2013	TIER 1		U	RES	S5	AC	Chip Seal 1/4 Inch	9/14/2009	CAMBRIA
3	18/19	5513	Fern Drive	3110	West End, Begin AC	Burton Dr.	21	422	8862	81	83	8/6/2013	TIER 1		U	RES	S5	AC			CAMBRIA
3	18/19	5011	Gaines Street	3110	Windsor Blvd.	Marlborough Lane	18	601	10818	79	81	8/8/2013	TIER 1		U	RES	S5	AC	Chip Seal 1/4 Inch	9/14/2009	CAMBRIA
3	18/19	5140	Green Street	3110	Finney Street	Ardath Drive	18	1774	31932	57	60	8/5/2013	TIER 1		U	RES	S5	AC			CAMBRIA
3	18/19	5140	Green Street	3120	Ardath Drive	North End (0.00mi.)	22	802	17644	74	76	8/5/2013	TIER 1		U	RES	S5	AC			CAMBRIA
3	18/19	5148	Grove Street	3110	A MOVEMENT ROSE CHARLES	East End	30	1214	36420	62	65	8/2/2013	TIER 1		U	RES	S5	AC			CAMBRIA
3	18/19	5036	Haddon Drive	3110	Ardath Drive	End (Gravel)	21	498	10458	68	70	8/7/2013	TIER 1		U	RES	S5	AC			CAMBRIA
			Hartford Street	3120	Pineknolls	Hillcrest Drive	24	1789	42936	71	73	8/2/2013	TIER 1		R	RES	S5	AC			CAMBRIA
3	18/19	5376		3110	Sherwood Drive	Marlborough Lane	19	781	14839	83	86	8/8/2013	TIER 1		U	RES	S5	AC	Chip Seal 1/4 Inch	9/14/2009	CAMBRIA
3	18/19	5012	Harvey Street		Cornwall St.	Pinewood Dr.	26	3726	96876	79	82	8/2/2013	TIER 1		U	RES	S5	AC	NAME OF THE OWN OF THE OWN	0.555-000-0	CAMBRIA
3	18/19	5142	Hillcrest Drive	3110			24	314	7536	80	83	8/2/2013	TIER 1	-	U	RES	S5	AC			CAMBRIA
3	18/19	5143	Iva Court	3110	Hillcrest Dr.	East End					82	8/8/2013	TIER 1	-	U	RES	S5	AC	Chip Seal 1/4 Inch	9/14/2009	CAMBRIA
3	18/19	5013	Ivar Street	3110	Windsor Blvd.	Marlborough Lane	18.5	607	11229.5	80				_	U	RES		AC	Chip Seal 1/4 Inch	9/14/2009	CAMBRIA
3	18/19	5014	Jean Street	3110	Sherwood Drive	Marlborough Lane	20	859	17180	82	85	8/8/2013	TIER 1			-	S5		Chip Seal 1/4 Inch	9/14/2009	THE TOTAL ON A
3	18/19	5355	Kathryn Drive	3110	Buckley Drive	Cambria Pines Road	30	2658	79740	61	64	7/10/2013	TIER 1		U	RES	S5	AC			CAMBRIA
3	18/19	5406	Kay Street	3110	S. End of Pavement	Bradford Rd.	20	409	8180	74	77	8/6/2013	TIER 1		U	RES	S5	AC			CAMBRIA
3	18/19	5132	Kendal Lane	3110	Moonstone Beach Drive	East End	16	478	7648	84	87	7/17/2013	TIER 1		U	RES	S5	AC			CAMBRIA
. 3	18/19	5015	Kerwin Street	3110	Sherwood Drive	Oxford Avenue	20	1127	22540	78	81	8/8/2013	TIER 1		U	RES	S5	AC	Chip Seal 1/4 Inch	9/14/2009	CAMBRIA
3	18/19	5045	Langton Street	3110	Begin AC	Ardath Dr.	18	1330	23940	64	67	8/7/2013	TIER 1		U	RES	S5	AC			CAMBRIA
3	18/19	5045	Langton Street	3120	Ardath Dr.	Alban Pl.	18	1128	20304	81	83	8/6/2013	TIER 1		U	RES	S5	AC			CAMBRIA
3	18/19	5061	Lawson Place	3110	Richard Ave.	Pineridge Dr.	20	374	7480	56	59	8/5/2013	TIER 1		U	RES	S5	AC			CAMBRIA
3	18/19	5275	Lone Palm Road	3110	Highway 1	North End	29	2061	59769	59	62	7/10/2013	TIER 1		R	RES	S5	AC			
3	18/19	5378	Lvie Street	3110	Richard Ave.	Pineridge Dr.	21	429	9009	56	59	8/5/2013	TIER 1		U	RES	S5	AC			CAMBRIA
3	18/19	5088	MacLeod Way	3110	Wood Drive	Evensong Way	36	834	30024	71	74	8/5/2013	TIER 1		υ	RES	S5	AC			CAMBRIA
3	18/19	5040	Melrose Avenue	3120	Begin Pavement	Berwick Dr.	19	215	4085	58	61	8/7/2013	TIER 1		U	RES	S5	AC			CAMBRIA
3	18/19	5398	Merlyn Avenue	3110	Pierce Ave.	Pineridge Dr.	20	609	12180	81	84	8/6/2013	TIER 1	1548	U	RES	S5	AC			CAMBRIA
3	18/19	5128	Moonstone Beach Drive	3110	Windsor Blvd.	Weymouth St.	28	2655	74340	77	79	7/10/2013	TIER 1	3100	U	COL	S5	AC/AC	Overlay 2 Inch	10/15/2001	CAMBRIA
3	18/19	5128	Moonstone Beach Drive	3120	Weymouth Street	North end at Hwy 1	28	6047	169316	82	84	7/10/2013	TIER 1	3100	U	COL	S5	AC/AC	Overlay 2 Inch	10/11/2001	CAMBRIA
3	18/19	5051	Newport Avenue	3120	MP .122 - Begin AC	Burton Dr.	22	366	8052	76	79	8/6/2013	TIER 1		U	RES	S5	AC			CAMBRIA
3	18/19	5141	Northampton Road	3110	Hillcrest Dr.	N. End	21	670	14070	60	63	8/2/2013	TIER 1		U	RES	S5	AC			
3	18/19	5038	Norwich Avenue	3110	Berwick Dr.	Dreydon Avenue	20	1561	31220	60	63	8/7/2013	TIER 1	3180	U	RES	S5	AC			CAMBRIA
3	18/19	5144	Oakhurst Drive	3110	Grove Street	North End	25	1520	38000	67	69	8/2/2013	TIER 1		U	RES	S5	AC			CAMBRIA
3	18/19	2066	Ontario Road	3110	Avila Beach Drive	San Luis Bay Dr.	30	5637	169110	76	79	6/3/2013	TIER 1	5263	U	RES	S5	AC			AVILA BEACH
3	18/19	5030	Oxford Avenue	3110	Ardath Dr.	Emmons Road	20	1473	29460	71	74	8/8/2013	TIER 1	963	U	RES	S5	AC			CAMBRIA
3	18/19	5504	Pierce Avenue	3120	Bradford PI.	Ardath Dr.	20	589	11780	59	62	8/6/2013	TIER 1		U	RES	S5	AC			CAMBRIA
3	18/19	5146	Pineknolls Drive	3110	Main St.	Hartford Street	22	864	19008	84	87	8/2/2013	TIER 1		U	RES	S5	AC			CAMBRIA
3	18/19	5514	Pineridge Drive	3110	S. End of Road	Bradford Rd.	20	1703	34060	67	70	8/5/2013	TIER 1		U	RES	S5	AC			CAMBRIA
3	18/19	5147	Pinewood Drive	3110	Oakhurst Dr.	E. End	25	1011	25275	75	78	8/2/2013	TIER 1		U	RES	S5	AC			CAMBRIA
3	18/19	3176	Pitt Place	3110	Tully Place	Haddon Drive	22	397	8734	63	66	8/7/2013	TIER 1		U	RES	S5	AC			CAMBRIA
3	18/19	5063	Preston Street	3110	Spencer St.	End of Pavement	19.4	240	4656	80	83	8/5/2013	TIER 1		U	RES	S5	AC			CAMBRIA
3	18/19	5059	Richard Avenue	3110	Ellis Avenue	Ardath Ave.	20	2846	56920	67	70	8/6/2013	TIER 1		U	RES	S5	AC			CAYUCOS
3	18/19	5059	Rodman Ave.	3110	Cardiff Ave.	Dorking Dr.	20	185	3700	87	89	8/7/2013	TIER 1	1567	U	RES	S5	AC			CAMBRIA
				3110	Pickwick Lane	End	18.5	344	6364	70	73	8/5/2013	TIER 1	,	U	RES	S5	AC	 		CAMBRIA
3	18/19	5068	Roscoe Place	100,100		W End	18	504	9072	60	63	8/6/2013	TIER 1	89	U	RES	S5	AC		1	CAMBRIA
3	18/19	5057	Ross Road	3110	Burton Dr.	777.277	365		110880		68	7/31/2013	TIER 1	2966	R	COL	S5	AC			- SAMBRIA
3	18/19	5086	Santa Rosa Creek Road	3120	Ferrasci Rd	1 mile n/o Ferrasci Rd	21	5280	110000	63				2906		RES				-	OCEANO
3	18/19	2085	See Canyon Road	3110	South End	San Luis Bay Drive	22	513	11286	75	77	5/28/2013	TIER 1		U	-	S5	AC			
3	18/19	5301	Sheffield Street	3110	Main Street	Cornwall Street	36	150	5400	82	85	8/2/2013	TIER 1	4028	U	RES	S5	AC			CAMBRIA
3	18/19	5301	Sheffield Street	3120	Cornwall Street	East End (End Pavement)	26	824	21424	78	80	9/4/2013	TIER 1		U	RES	S5	AC			CAMBRIA
3	18/19	5002	Sherwood Drive	3110	Lampton Street	Wedgewood Street	21	2433	51093	78	82	8/8/2013	TIER 1		R	COL	S5	AC	Chip Seal 1/4 Inch	9/14/2009	CAMBRIA
3	18/19	5303	Somerset Way	3110	Chiswick Way	End	36	754	27144	65	68	8/2/2013	TIER 1	6645	U	RES	S5	AC			CAMBRIA
3	18/19	3125	South Bay Blvd	3150	Turri Road	Morro Bay CL	39	4721	184119	60	64	9/5/2013	TIER 1	14000	R	ART	S5	AC			
3	18/19	5290	Spencer Street	3110	Bradford Rd.	Ardath Dr.	19	2927	55613	66	68	8/5/2013	TIER 1		U	RES	S5	AC			CAMBRIA
3	18/19	5123	Stafford Street	3110	Moonstone Beach Dr. (North)	Moonstone Beach Dr. (South)	20	1050	21000	72	74	7/17/2013	TIER 1		U	RES	S5	AC			CAMBRIA
	-	5060	Stuart Street	3110	Merlyn Avenue	Lawson Place	21	1838	38598	55	58	8/6/2013	TIER 1		U	RES	S5	AC			CAMBRIA
3	18/19																				



MAINT. DISTRICT	FY	Street	RoadName	Section ID	BegLocation	EndLocation	Width	Length	Area	Current PCI	Inspected PCI	Inspected Date	Tier	ADT	Urban/ Rural	FC	Maint. Area	Surface Type	Maintenance Treatment	Treatment Date	Community
3	18/19	5035	Tipton Street	3110	Ardath Dr.	Warren Rd.	20	618	12360	59	64	8/6/2013	TIER 1		R	COL	S5	AC			CAMBRIA
3	18/19	5037	Tweed Avenue	3110	Dreydon Ave.	Haddon Dr.	23	357	8211	73	75	8/7/2013	TIER 1		U	RES	S5	AC			CAMBRIA
3	18/19	2302	Vachell Lane	3110	Buckley Rd.	SLOCL	29	598	17342	58	64	5/13/2013	TIER 1		R	COL	S5	AC			SLO
3	18/19	5268	Van Gordon Creek Road	3110	South End	San Simeon Creek Rd.	16	656	10496	71	74	7/10/2013	TIER 1		R	RES	S5	AC			
3	18/19	5268	Van Gordon Creek Road	3130	1 mile N/O San Simeon Ck. Rd.	N. End	19	3703	70357	80	83	7/10/2013	TIER 1		R	RES	S5	AC			
3	18/19	4292	Villa Creek Road	3110	Highway 1	MP 0.824	22	4353	95766	74	77	8/8/2013	TIER 1	3597	R	RES	S1	AC	Chip Seal 1/4 Inch	11/3/2010	
3	18/19	4292	Villa Creek Road	3120	MP 0.824	Begin Gravel	21	5251	110271	69	71	8/8/2013	TIER 1	3597	R	RES	S1	AC	Chip Seal 1/4 Inch	11/3/2010	
3	18/19	5269	Vista Del Mar	3110	Hearst Drive	Castillo Drive	45	269	12105	82	85	7/10/2013	TIER 1		R	RES	S5	AC			SAN SIMEON
3	18/19	5129	Warwick Street	3110	W. End	Sunbury Ave.	20	2602	52040	80	83	7/17/2013	TIER 1		U	RES	S5	AC			CAMBRIA
3	18/19	5098	West Street	3110	Center Street	End	22	250	5500	69	72	8/2/2013	TIER 1		U	RES	S5	AC/AC	Overlay 1 Inch	5/2/2000	CAMBRIA
3	18/19	5137	Weymouth Street	3110	Moonstone Beach Dr.	Charing Lane	25	1538	38450	84	87	7/17/2013	TIER 1		U	COL	S5	AC		_	CAMBRIA
3	18/19	5003	Windsor Blvd. South portion	3110	South end	North End	20	2469	49380	83	86	8/8/2013	TIER 1		U	RES	S5	AC	Chip Seal 1/4 Inch	9/14/2009	CAMBRIA
3	18/19	5521	Yorkshire Street	3110	S. End	Burton Dr.	18	561	10098	85	88	8/5/2013	TIER 1		U	RES	S5	AC			CAMBRIA
57.24	MILES	0021	Tollion out of					1000,000													
1	19/20	4067	Creston Road	1110	PRCL @ Beachwood Dr.	1 mile E/O Beachwood	23	5280	121440	93	96	7/11/2013	TIER 1	4125	R	COL	N2	AC	Chip Seal 5/16 Inch	7/12/2013	
1	19/20	4067	Creston Road	1120	1 mile E/O Beachwood Dr.	2 Miles E/O Beachwood Dr.	23	5280	121440	94	98	7/11/2013	TIER 1	4125	R	COL	N2	AC	Chip Seal 5/16 Inch	7/12/2013	
1	19/20	4067	Creston Road	1130	2 miles E/O Beachwood Dr.	Neal Spring Rd.	25	3268	81700	93	95	7/11/2013	TIER 1	4125	R	COL	N3	AC	Chip Seal 5/16 Inch	7/12/2013	
1	19/20	4067	Creston Road	1140	Neal Spring Rd.	Creston Ridge Ln.	26	4740	123240	94	97	7/11/2013	TIER 1	4125	R	COL	N5	AC	Chip Seal 5/16 Inch	7/12/2013	
1	19/20	4067	Creston Road	1150	Creston Ridge Ln.	Stagecoach Rd.	24	5475	131400	93	92	7/11/2013	TIER 1	4125	R	COL	N5	AC	Chip Seal 5/16 Inch	7/12/2013	
1	19/20	4067	Creston Road	1160	Stagecoach Rd.	1 mile E/O Stagecoach	25	5280	132000	94	97	7/11/2013	TIER 1	4125	R	COL	N5	AC	Chip Seal 5/16 Inch	7/12/2013	
	19/20	4067	Creston Road	1170	1 mile E/O Stagecoach	Cripple Crk. Rd.	25	1402	35050	94	97	7/11/2013	TIER 1	4125	R	COL	N5	AC	Chip Seal 5/16 Inch	7/12/2013	
1 1	2.5005501	4067	Creston Road	1180	Cripple Crk. Rd.	Geneseo Rd.	24	4958	118992	93	92	7/11/2013	TIER 1	4125	R	COL	N2	AC	Chip Seal 5/16 Inch	7/12/2013	
	19/20	1,001		1190	Geneseo Rd.	Camp 8 Rd.	29	4935	143115	93	96	7/11/2013	TIER 1	4125	R	COL	N2	AC	Chip Seal 5/16 Inch	7/12/2013	
1	19/20	4067	Creston Road	2500000000	Camp 8 Rd.	5,370 Ft. from Camp 8 Rd.	30	5370	161100	94	97	7/11/2013	TIER 1	4125	R	COL	N2	AC	Chip Seal 5/16 Inch	7/12/2013	
1	19/20	4067	Creston Road	1200		Hwy 41	31	5480	169880	94	97	7/11/2013	TIER 1	4125	R	COL	N2	AC	Chip Seal 5/16 Inch	7/12/2013	
1	19/20	4067	Creston Road	1210	5,370 Ft. from Camp 8 Rd. Nacimiento Lake Dr.	East End	46	1108	50968	80	83	7/11/2013	TIER 1	968	R	RES	N5	AC			
1	19/20	6101	Heritage Loop Rd.	1110	Monterey County Line	Lynch Canyon Rd.	28	3967	111076	78	82	7/11/2013	TIER 1	1033	U	COL	N5	AC	Chip Seal 1/4 Inch	9/20/2009	
1	19/20	6005	Interlake Road		The state of the s	1 mile E/O Lynch Cyn. Rd.	27	5280	142560	76	80	7/11/2013	TIER 1	1033	U	COL	N5	AC	Chip Seal 1/4 Inch	9/20/2009	
1	19/20	6005	Interlake Road	1120	Lynch Canyon Rd.	Bee Rock Rd.	30	2764	82920	61	66	7/11/2013	TIER 1	1033	R	COL	N5	AC	Chip Seal 1/4 Inch	9/20/2009	
1	19/20	6005	Interlake Road	1130	1 mile E/O Lynch Cyn. Rd.			5280	147840	80	83	7/11/2013	TIER 1	1033	R	COL	N5	AC	Chip Seal 1/4 Inch	9/20/2009	
1	19/20	6005	Interlake Road	1140	Bee Rock Rd.	1 mile E/O Bee Rock Rd.	28	3.00	100000000000000000000000000000000000000	82	85	7/11/2013	TIER 1	1033	R	COL	N5	AC	Chip Seal 1/4 Inch	9/20/2009	
1	19/20	6005	Interlake Road	1150	1 mile E/O Bee Rock Rd.	2 miles E/O Bee Rock Rd.	25 24	5280 5280	132000		81	7/11/2013	TIER 1	1033	R	COL	N5	AC	Chip Seal 1/4 Inch	9/20/2009	
1	19/20	6005	Interlake Road	1160	2 miles E/O Bee Rock Rd.	3 miles E/O Bee Rock Rd.		-		77	85	7/11/2013	TIER 1	1033	R	COL	N5	AC	Chip Seal 1/4 Inch	9/20/2009	
1	19/20	6005	Interlake Road	1170	3 miles E/O Bee Rock Rd.	4 miles E/O Bee Rock Rd.	25 25	5280 2582	132000 64550	82	90	7/11/2013	TIER 1	1033	R	COL	N5	AC	Chip Seal 1/4 Inch	9/20/2009	
1	19/20	6005	Interlake Road	1180	4 miles E/O Bee Rock Rd.	Nacimiento Lake Dr.					63	6/20/2013	TIER 1	1033	U	RES	N5	AC	Crap Star II 4 II Cri	0202000	SAN MIGUEL
1	19/20	6084	Lubova Way	1110	Eleventh St.	N. End	21	282	5922	60	82		TIER 1	1070	R	COL	N4	AC			SAIT MIGUEL
1	19/20	3089	Pozo Road	1240	Rinconada Trailhead	1 mile e/o Rinconada Trail	25	5280	132000	78		7/24/2013				COL	N4	AC			
1	19/20	3089	Pozo Road	1250	1 mile e/o Rinconada Trail	2 miles e/o Rinconada Trail	21	5280	110880	85	88	7/24/2013	TIER 1	1070	R	COL	N4	AC/AC	Overlay 1 Inch	8/10/2012	
1	19/20	3089	Pozo Road	1260	2 miles e/o Rinconada Trail	3 miles e/o Rinconada Trail	21	5280	110880	94	95	2/20/2015	TIER 1	1070	R	COL	N4	AC/AC	Overlay 1 Inch	8/10/2012	
1	19/20	3089	Pozo Road	1270	3 miles e/o Rinconada Trail	4 miles e/o Rinconada Trail	21	5280					TIER 1	1070	R	COL	N4	AC/AC	1" OVERLAY	12/31/2014	
1	19/20	3089	Pozo Road	1280	4 miles e/o Rinconada Trail	River Road	21	4294	90174	94	43	7/24/2013	-		_	-		AC/AC	1 OVERDAY	12/3//2014	
1	19/20	3089	Pozo Road	1300	River Road	1 mile E/O River Rd.	21	5280	110880	97	23	7/24/2013	TIER 1	1070	R	COL	N4 N4	AC/AC	-		-
1	19/20	3089	Pozo Road	1310	1 mile E/O River Rd.	High Mountain Rd.	22	3418	75196	55	30	7/24/2013	_		_	COL	N4 N2	AC/AC	Chip Seal 5/16 Inch	8/12/2012	
1	19/20	4080	South El Pomar Road	1110	Templeton Rd.	Homestead Road	25	5162	129050	89	95	6/25/2013	TIER 1	2397	R	-	-	AC/AC		8/21/2012	
1	19/20	4080	South El Pomar Road	1120	Homestead Road	1 mile e/o Homestead Road	23	5280	121440	83	86	6/25/2013	TIER 1	2397	R	COL	N2		Chip Seal 5/16 Inch Chip Seal 5/16 Inch	8/21/2012	-
1	19/20	4080	South El Pomar Road	1130	1 mile e/o Homestead Road	Rancho Road	21	3622	76062	81	83	6/25/2013	TIER 1	2397	R	COL	N5	AC/AC	5.1.p 51.1. 1.1. 1.1.		-
1	19/20	4080	South El Pomar Road	1140	Rancho Road	Almond Road	21	3805	79905	80	84	6/25/2013	TIER 1	2397	R	COL	N5	AC	Chip Seal 5/16 Inch	8/12/2012	
1	19/20	4080	South El Pomar Road	1150	Almond Drive	El Pomar Dr.	21	5120	107520	74	78	6/25/2013	TIER 1	2397	R	COL	N5	AC	Chip Seal 5/16 Inch	8/21/2012	-
1	19/20	4080	South El Pomar Road	1160	El Pomar Dr.	1 mile n/o El Pomar Drive	22	5280	116160	82	86	6/26/2013	TIER 1	2397	R	COL	N5	AC	Chip Seal 5/16 Inch	8/12/2012	-
1	19/20	4080	South El Pomar Road	1170	1 mile n/o El Pomar Drive	Creston Road	22	3023	66506	79	83	6/26/2013	TIER 1	2397	R	COL	N5	AC	Chip Seal 5/16 Inch	8/12/2012	
3	19/20	4283	Ash Avenue	3110	B Street	E Street	39	1574	61386	66	70	7/2/2013	TIER 1	1325	U	RES		AC	RECONSTRUCT STRUCTURE (AC)	1/1/2005	CAYUCOS
3	19/20	4281	Bakersfield Avenue	3110	Park Ave.	E Street	22	1374	30228	61	64	8/8/2013	TIER 1	175	U	RES	S1	AC			CAYUCOS
3	19/20	4284	Birch Avenue	3110	S. End	D St.	23	133	3059	88	91	7/2/2013	TIER 1	482	U	RES	S1	AC	RECONSTRUCT STRUCTURE (AC)	4/1/2005	CAYUCOS
3	19/20	4284	Birch Avenue	3120	D St.	Cayucos Creek Rd.	42	1054	44268	82	84	7/2/2013	TIER 1	482	U	RES		AC	- Special Spec		CAYUCOS
3	19/20	4248	Cass Avenue	3110	Hwy. 1	Thirteenth St.	22	2296	50512	89	93	8/14/2013	TIER 1	1148	U	RES	S1	AC	Chip Seal 1/4 Inch	10/1/2009	CAYUCOS



MAINT. DISTRICT	FY	Street	RoadName	Section ID	BegLocation	EndLocation	Width	Length	Area	Current PCI	Inspected PCI	Inspected Date	Tier	ADT	Urban/ Rural	FC	Maint. Area	Surface Type	Maintenance Treatment	Treatment Date	Community
3	19/20	4248	Cass Avenue	3120	Thirteenth St.	Tenth St.	21	733	15393	72	75	8/14/2013	TIER 1	1148	U	RES	S1	AC	Chip Seal 1/4 Inch	10/1/2009	CAYUCOS
3	19/20	4288	Cayucos Creek Road	3110	B Street	1 mile North of B Street	20	5280	105600	75	79	7/2/2013	TIER 1	243	U	COL	S1	AC	Chip Seal 5/16 Inch	11/3/2010	
3	19/20	4288	Cayucos Creek Road	3120	1 mile North of B Street	Picachio Road	22	3080	67760	75	79	7/2/2013	TIER 1	243	R	COL	S1	AC	Chip Seal 1/4 Inch	11/3/2010	
3	19/20	4288	Cayucos Creek Road	3130	Picacho Rd.	Thunder Cyn. Rd.	22	4838	106436	65	68	7/2/2013	TIER 1	243	R	RES	S1	AC	Chip Seal 1/4 Inch	11/3/2010	1
3	19/20	4288	Cayucos Creek Road	3140	Thunder Cyn. Rd.	3.457- End of Pavement	20	5391	107820	72	74	7/2/2013	TIER 1	243	R	RES	S1	AC	Chip Seal 1/4 Inch	11/3/2010	
3	19/20	4287	Cavucos Drive	3110	Ocean Front	Ocean Ave.	42	134	5628	89	93	7/2/2013	TIER 1	2050	U	RES	S1	AC			CAYUCOS
3	19/20	4287	Cayucos Drive	3120	Ocean Ave.	S/B Hwy 1 ramps	48	1354	64992	67	71	7/2/2013	TIER 1	2050	U	RES	S1	AC			CAYUCOS
3	19/20	4249	Circle Drive	3110	Cass Ave,	East End	22	784	17248	82	85	8/14/2013	TIER 1		U	RES	S1	AC	Chip Seal 1/4 Inch	10/1/2009	CAYUCOS
3	19/20	4255	Circle Lane	3110	Circle Dr.	N. End	20	240	4800	89	93	8/14/2013	TIER 1		U	RES	S1	AC			CAYUCOS
3	19/20	4205	Cottontail Creek Road	3110	Old Creek Rd.	1 mile N/O Old Creek Road	20	5280	105600	84	87	8/5/2013	TIER 1		R	RES	S1	AC	Chip Seal 1/4 Inch	11/2/2010	
3	19/20	4205	Cottontail Creek Road	3120	1 mile N/O Old Creek Road	Gravel	20	4324	86480	68	70	8/5/2013	TIER 1		R	RES	S1	AC	Chip Seal 1/4 Inch	11/2/2010	
3	19/20	4285	Cypress Avenue	3110	D Street	Cayucos Drive	22	543	11946	88	89	7/2/2013	TIER 1		U	RES	S1	AC			CAYUCOS
3	19/20	4273	D Street	3110	Ocean Front Ave.	N. Ocean Ave.	61	158	9638	83	85	9/4/2013	TIER 1		U	RES	S1	AC			CAYUCOS
3	19/20	4273	D Street	3120	N. Ocean Ave.	E. End	41	1373	56293	69	73	7/2/2013	TIER 1		U	RES	S1	AC			CAYUCOS
3	19/20	4272	E Street	3110	Ocean Front Ave.	N. Ocean Ave.	34	150	5100	66	68	9/4/2013	TIER 1		U	RES	S1	AC			CAYUCOS
3	19/20	4247	Eighteenth Street-Cayucos	3110	Pacific Ave.	Cass Ave.	21	450	9450	78	81	8/14/2013	TIER 1		U	RES	S1	AC	Chip Seal 1/4 Inch	10/1/2009	CAYUCOS
3	19/20	4263	Eighth Street	3110	S. Ocean Ave.	N. E. End	23	385	8855	67	69	8/14/2013	TIER 1		U	RES	S1	AC	Chip Seal 1/4 Inch	10/1/2009	CAYUCOS
3	19/20	4263	Eighth Street	3120	Pacific Ave.	S. Ocean Ave.	21	642	13482	59	62	8/14/2013	TIER 1	673	U	RES	S1	AC			CAYUCOS
3	19/20	4260	Eleventh Street- Cayucos	3110	Pacific Ave.	South Ocean Ave.	23	948	21804	84	87	8/14/2013	TIER 1		U	RES	S1	AC	Chip Seal 1/4 Inch	10/1/2009	CAYUCOS
3	19/20	4279	F Street	3110	Saint Mary Ave.	Fresno Ave.	25	407	10175	80	83	8/8/2013	TIER 1		U	RES	S1	AC			CAYUCOS
3	19/20	4252	Fifteenth Street-Cavucos	3110	Pacific Avenue	Cass Ave.	22	485	10670	85	88	8/14/2013	TIER 1		U	RES	S1	AC	Chip Seal 1/4 Inch	10/1/2009	CAYUCOS
3	19/20	4266	Fifth Street	3110	Pacfic Ave.	S. Ocean Ave.	22	484	10648	80	83	8/14/2013	TIER 1		U	RES	S1	AC	Chip Seal 1/4 Inch	10/1/2009	CAYUCOS
3	19/20	4271	First Street- Cavucos	3110	Pacific Ave.	S. Ocean Ave.	28	312	8736	68	71	8/8/2013	TIER 1		U	RES	S1	AC	Chip Seal 1/4 Inch	10/1/2009	CAYUCOS
3	19/20	4225	Flores Avenue	3110	W. End	Ocean Boulevard	30	100	3000	85	88	8/14/2013	TIER 1		U	RES	S1	AC			CAYUCOS
3	19/20	4253	Fourteenth Street	3110	Pacific Avenue	Cass Ave.	27	420	11340	78	81	8/14/2013	TIER 1		U	RES	S1	AC	Chip Seal 1/4 Inch	10/1/2009	CAYUCOS
3	19/20	4267	Fourth Street- Cayucos	3110	Pacific Ave.	S. Ocean Ave.	22	409	8998	81	84	8/14/2013	TIER 1	1223	U	RES	S1	AC	Chip Seal 1/4 Inch	10/1/2009	CAYUCOS
3	19/20	4267	Fourth Street- Cayucos	3120	S. Ocean Ave.	Park Ave.	21	548	11508	68	70	8/14/2013	TIER 1		U	RES	S1	AC			CAYUCOS
3	19/20	4278	G Street	3110	Saint Mary Ave.	Fresno Ave.	23	407	9361	67	69	8/8/2013	TIER 1		U	RES	S1	AC			CAYUCOS
3	19/20	4277	H Street	3110	Saint Mary Ave.	Fresno Ave.	26	407	10582	60	63	8/8/2013	TIER 1		U	RES	S1	AC			CAYUCOS
3	19/20	4213	Haines Avenue	3110	Studio Dr.	End	22	387	11014	61	64	8/14/2013	TIER 1		U	RES	S1	AC			CAYUCOS
3	19/20	4276	I Street	3110	Saint Mary Ave.	Fresno Ave.	24	402	9648	62	65	8/8/2013	TIER 1	512	U	RES	S1	AC			CAYUCOS
3	19/20	4414	Kentucky Ave.	3110	Bakersfield Ave	N. End	19	219	4161	58	61	8/8/2013	TIER 1		U	RES	S1	AC			CAYUCOS
3	19/20	4289	Lucerne Road	3110	North Ocean Avenue (W)	North Ocean Ave. (E)	27	1810	48870	63	66	7/2/2013	TIER 1		U	RES	S1	AC			CAYUCOS
3	19/20	4256	North & South Ocean Ave.	3110	Hwy 1 (North)	Cayucos Dr.	39	3867	150813	87	91	7/2/2013	TIER 1		U	ART	S1	AC/AC	Overlay 2 Inch	6/10/2007	CAYUCOS
3	19/20	4256	North & South Ocean Ave.	3120	Cayucos Dr.	E Street	65	1050	68250	90	94	7/2/2013	TIER 1		U	RES	S1	AC	RECONSTRUCT STRUCTURE (AC)	5/31/2006	CAYUCOS
3	19/20	4256	North & South Ocean Ave.	3130	E St.	Thirteenth St.	61	4052	247172	87	89	7/2/2013	TIER 1		U	ART	S1	AC	RECONSTRUCT STRUCTURE (AC)	6/8/2007	CAYUCOS
3	19/20	4217	Ocean Blvd	3120	Obispo Avenue	North End	23	1375	31625	73	76	8/14/2013	TIER 1		U	RES	S1	AC			CAYUCOS
3	19/20	4404	Ocean Front, S. Cayucos	3110	E Street	South End	30	397	11910	59	62	7/2/2013	TIER 1	540	U	RES	S1	AC/AC	Overlay 2 Inch	5/29/2007	CAYUCOS
3	19/20	4293	Old Creamery Rd.	3110	Harmony Valley Rd.	N. end	24	853	20472	76	79	8/8/2013	TIER 1		R	RES	S1	AC			
3	19/20	4229	Old Creek Road	3110	Ocean Blvd.	Montecito Road	31	4485	139035	66	71	8/5/2013	TIER 1		R	COL	S1	AC	Chip Seal 1/4 Inch	11/2/2010	CAYUCOS
3	19/20	4229	Old Creek Road	3120	Montecito Road	1 mile e/o Montecito Rd	33	5280	174240	76	80	8/6/2013	TIER 1		R	COL	S1	AC	Chip Seal 1/4 Inch	11/2/2010	CAYUCOS
3	19/20	4229	Old Creek Road	3130	1 mile e/o Montecito Rd	2 miles e/o Montecito Rd	33	5280	174240	77	81	8/6/2013	TIER 1		R	COL	S1	AC	Chip Seal 5/16 Inch	11/2/2010	CAYUCOS
3	19/20	4229	Old Creek Road	3140	2 miles e/o Montecito Rd	Santa Rita Road	32	4930	157760	78	82	8/6/2013	TIER 1	1	R	COL	S1	AC	Chip Seal 1/4 Inch	11/2/2010	CAYUCOS
3	19/20	4229	Old Creek Road	3150	Santa Rita Road	1 mile e/o Santa Rita Road	24	5280	126720	84	87	8/15/2013	TIER 1		R	COL	S1	AC	Chip Seal 5/16 Inch	8/20/2011	CAYUCOS
3	19/20	4229	Old Creek Road	3160	1 mile e/o Santa Rita Rd	2 miles e/o Santa Rita Rd	23	5280	121440	77	81	8/15/2013	TIER 1		R	COL	S1	AC	Chip Seal 5/16 Inch	8/20/2011	CAYUCOS
3	19/20	4229	Old Creek Road	3170	2 miles e/o Santa Rita Rd	3 miles e/o Santa Rita Rd	23	5280	121440	78	82	8/15/2013	TIER 1		R	COL	S1	AC	Chip Seal 5/16 Inch	8/20/2011	CAYUCOS
3	19/20	4229	Old Creek Road	3180	3 miles e/o Santa Rita Rd	4 miles e/o Santa Rita Rd	23	5280	121440	74	78	8/15/2013	TIER 1		R	COL	S1	AC	Chip Seal 5/16 Inch	8/20/2011	CAYUCOS
3	19/20	4229	Old Creek Road	3190	4 miles e/o Santa Rita Rd	5 miles e/o Santa Rita Rd	25	5280	132000	75	79	8/15/2013	TIER 1		R	COL	S1	AC	Chip Seal 5/16 Inch	8/20/2011	CAYUCOS
3	19/20	4229	Old Creek Road	3200	5 miles e/o Santa Rita Rd	Highway 46	22	1785	39270	80	83	8/15/2013	TIER 1		R	COL	S1	AC	Chip Seal 5/16 Inch	8/20/2011	CAYUCOS
3	19/20	4241	Pacific Avenue	3110	South Ocean Ave.	Saint Mary Avenue	31	270	8370	83	84	8/8/2013	TIER 1		U	RES	S1	AC/AC	Chip Seal 1/4 Inch	10/1/2009	CAYUCOS
3	19/20	4241	Pacific Avenue	3120	Twentith Street	South Ocean St.	40	5193	207720	89	92	8/8/2013	TIER 1		U	RES	S1	AC/AC	Chip Seal 1/4 Inch	10/1/2009	CAYUCOS
3	19/20	4241	Pacific Avenue	3130	Twenty-Fourth St.	Twentieth Street	40	884	35360	84	87	8/8/2013	TIER 1		U	RES	S1	AC	Chip Seal 1/4 Inch	10/1/2009	CAYUCOS
3	19/20	4411	Park Avenue	3110	Santa Ysabel Dr.	Bakersfield Ave.	22	2046	45012	69	71	8/8/2013	TIER 1	595	U	RES	S1	AC			CAYUCOS
3	19/20	4296	Picachio Road	3110	Cayucos Crk. Rd.	N. End of AC	20	393	7860	90	95	7/2/2013	TIER 1		R	RES	S1	AC			



MAINT. DISTRICT	FY	Street ID	RoadName	Section ID	BegLocation	EndLocation	Width	Length	Area	Current PCI	Inspected PCI	Inspected Date	Tier	ADT	Urban/ Rural	FC	Maint. Area	Surface Type	Maintenance Treatment	Treatment Date	Community
3	19/20	4258	Saint Mary Avenue	3110	Santa Ysabel Drive	Fourth Street	25	1969	49225	70	72	8/8/2013	TIER 1		U	RES	S1	AC			CAYUCOS
3	19/20	4258	Saint Mary Avenue	3120	Park Ave.	E Street	24	1294	31056	70	72	8/8/2013	TIER 1		U	RES	S1	AC			CAYUCOS
3	19/20	4204	Santa Rita Road	3110	Old Creek Rd.	End of Pavement	21	6367	133707	65	70	8/2/2013	TIER 1		R	COL	S1	AC	Chip Seal 1/4 Inch	11/2/2010	
3	19/20	4270	Second StCayucos	3110	Pacific Avenue	South Ocean Ave.	30	400	12000	83	86	8/8/2013	TIER 1		U	RES	S1	AC	Chip Seal 1/4 Inch	10/1/2009	CAYUCOS
3	19/20	4250	Seventeenth Street-Cayucos	3110	Pacific Ave.	Cass Ave.	24	521	12504	86	89	8/14/2013	TIER 1	2846	U	RES	S1	AC	Chip Seal 1/4 Inch	10/1/2009	CAYUCOS
3	19/20	4264	Seventh Street-Cayucos	3110	Pacific Ave.	S. Ocean Ave.	19	642	12198	65	68	8/14/2013	TIER 1		· U	RES	S1	AC	Chip Seal 1/4 Inch	10/1/2009	CAYUCOS
3	19/20	4251	Sixteenth Street-Cayucos	3110	Pacific Avenue	Cass Ave.	22	525	11550	78	81	8/14/2013	TIER 1		U	RES	S1	AC	Chip Seal 1/4 Inch	10/1/2009	CAYUCOS
3	19/20	4265	Sixth Street-Cayucos	3110	Pacific Ave.	North End	23	568	13064	81	84	8/14/2013	TIER 1		U	RES	S1	AC	Chip Seal 1/4 Inch	12/3/2009	CAYUCOS
3	19/20	4261	Tenth Street-Cayucos	3110	Pacific Ave.	South Ocean Ave.	22	849	18678	70	73	8/14/2013	TIER 1		U	RES	S1	AC	Chip Seal 1/4 Inch	10/1/2009	CAYUCOS
3	19/20	4269	Third Street North - Cay.	3110	Pacific Ave.	South Ocean Ave.	34	460	15640	63	65	8/8/2013	TIER 1	5389	U	RES	S1	AC	Chip Seal 1/4 Inch	10/1/2009	CAYUCOS
3	19/20	4268	Third Street South - Cay.	3110	Pacific Ave.	South Ocean Ave.	35	470	16450	63	65	8/8/2013	TIER 1	3438	U	RES	S1	AC	Chip Seal 1/4 Inch	10/1/2009	CAYUCOS
3	19/20	4239	Thirteenth Street	3110	Pacific Ave.	South Ocean Ave.	24	1015	24360	74	77	8/14/2013	TIER 1		U	RES	S1	AC	Chip Seal 1/4 Inch	10/1/2009	CAYUCOS
3	19/20	4001	Toro Creek Road	3110	Highway 1	1 mile E/O Hwy 1	20	5280	105600	72	74	8/15/2013	TIER 1		R	RES	S1	AC	Chip Seal 1/4 Inch	10/28/2010	
3	19/20	4001	Toro Creek Road	3120	1 mile E/O Hwy 1	2 miles E/O Hwy 1	21.5	5280	113520	74	77	8/15/2013	TIER 1		R	RES	S1	AC	Chip Seal 1/4 Inch	10/28/2010	
3	19/20	4001	Toro Creek Road	3130	2 miles E/O Hwy 1	3 miles E/O Hwy 1	21	5297	111237	73	76	8/15/2013	TIER 1		R	RES	S1	AC	Chip Seal 1/4 Inch	10/28/2010	
3	19/20	4001	Toro Creek Road	3140	3 miles E/O Hwy 1	End of Co. Maint. Rd.	21	2645	55545	77	80	8/15/2013	TIER 1		R	RES	S1	AC	Chip Seal 1/4 Inch	10/28/2010	
3	19/20	4259	Twelfth St - Cavucos	3110	Pacific Avenue	South Ocean Ave.	20	985	19700	78	81	8/14/2013	TIER 1		U	RES	S1	AC	Chip Seal 1/4 Inch	10/1/2009	CAYUCOS
3	19/20	4245	Twentieth Street	3110	Pacific Ave.	Cass Ave.	24	486	11664	89	93	8/14/2013	TIER 1		U	RES	S1	AC	Chip Seal 1/4 Inch	10/1/2009	CAYUCOS
3	19/20	4410	Twenty Fourth Street	3110	Pacific Avenue	Cass St.	21	586	12306	89	92	8/14/2013	TIER 1		U	RES	S1	AC	Chip Seal 1/4 Inch	10/1/2009	CAYUCOS
3	19/20	4243	Twenty Second Street	3110	Pacific Avenue	Cass Avenue	20	422	8440	86	89	8/14/2013	TIER 1		U	RES	S1	AC	Chip Seal 1/4 Inch	10/1/2009	CAYUCOS
3		4243		3110	Pacific Ave.	Twenty Fourth St.	29	362	10498	82	85	8/14/2013	TIER 1	1880	U	RES	S1	AC	Chip Seal 1/4 Inch	10/1/2009	CAYUCOS
58.38	19/20 MILES	4242	Twenty Third Street- Cayucos	3110	Facilic Ave.	Twenty Found St.	20	302	10430			0/1-1/2010	11.2.3	1000	_	11120	-		1-		
		5055	Addition Dead	1180	2 miles E/O Adara Rd.	3 miles E/O Adara Rd.	23	5280	121440	70	70	1/8/2016	TIER 1	1122	R	COL	N1	AC/AC	Chip Seal 1/4 Inch	9/25/2009	WEST PASO
1	20/21		Adelaida Road	1110	El Pomar Dr.	Box Culvert # 0.727	. 20	3809	76180	72	72	7/25/2016	TIER 1	2760	R	RES	N5	AC	Chip Seal 5/16 Inch	8/16/2012	S. TEMPLETON
1	20/21	4079	Almond Drive				28	2160	60480	64	64	7/25/2016	TIER 1	1098	R	COL	N2	AC	Chip Seal 5/16 Inch	7/15/2013	N. TEMPLETON
1	20/21	5170	Bethel Road	1110	Santa Rita Road	Vineyard Drive	-	1404	42120		71	7/25/2016	TIER 1	1098	U	COL	N2	AC	Chip Seal 5/16 Inch	7/15/2013	N. TEMPLETON
1	20/21	5170	Bethel Road	1125	Las Tablas Road	Petersen Ranch Rd.	30	121 550 50	111800	71	62	7/25/2016	TIER 1	1098	U	COL	N2	AC	Chip Seal 5/16 Inch	7/15/2013	N. TEMPLETON
1	20/21	5170	Bethel Road	1130	Petersen Ranch Road	Cobble Creek Road	25	4472	100000000	62	60		TIER 1	1098	U	COL	N2	AC	Chip Seal 5/16 Inch	7/15/2013	N. TEMPLETON
1	20/21	5170	Bethel Road	1140	Cobble Creek Road	Highway 46	25	3848	96200	60		7/28/2016	TIER 1	1098					Chip Seal 5/16 Inch	8/21/2012	SHANDON
1	20/21	5396	Calle Arroyo	1110	East Centre St.	Nend	33	882	29106	61	61	8/8/2016	11.	_	R	RES	N3	AC AC			SHANDON
1	20/21	5397	Calle Carmelita	1110	East Centre St.	Calle Arroyo	33	779	25707	64	64	6/29/2016	TIER 1		_	RES	N3	1,000	Chip Seal 5/16 Inch	8/21/2012	
1	20/21	6043	Cross Canyon Road	1150	1 mile E/O Lowes Cyn Rd.	Pleasant Rd.	24	4221	101304	62	62	7/18/2016	TIER 1	688	R	COL	N3	AC/AC	Chip Seal 5/16 Inch	8/22/2011	NORTH PASO
1	20/21	6043	Cross Canyon Road	1160	Pleasant Rd.	Ranchita Cyn. Rd.	25	2595	64875	72	72	1/8/2016	TIER 1	688	R	COL	N4	AC/AC	Chip Seal 5/16 Inch	8/22/2011	NORTH PASO
1	20/21	5323	Escondido Way	1110	Mesa Grande Drive (East)	Mesa Grande Dr. (West)	19	1426	27094	64	64	7/29/2016	TIER 1		U	RES	N3	AC	Chip Seal 5/16 Inch	8/21/2012	SHANDON
1	20/21	5229	Estrella Road	1110	River Road	1 mile E/O River Rd.	20	5280	105600	65	65	7/20/2016	TIER 1	500	R	COL	N4	AC	Chip Seal 5/16 Inch	8/29/2011	EAST PASO
1	20/21	5229	Estrella Road	1120	1 mile E/O River Road	2 miles E/O River Rd.	19	5280	100320	62	62	7/20/2016	TIER 1	500	R	COL	N3	AC	Chip Seal 5/16 Inch	10/11/2011	EAST PASO
1	20/21	5229	Estrella Road	1130	2 miles e/o River Road	3 miles e/o River Road	21	5280	110880	67	67	7/20/2016	TIER 1	500	R	COL	N3	AC	Chip Seal 5/16 Inch	8/29/2011	EAST PASO
1	20/21	5348	Foxtail Lane	1110	End	Petersen Ranch Rd.	23	1461	33603	72	72	7/27/2016	TIER 1		U	RES	N2	AC	Chip Seal 1/4 Inch	11/10/2009	N. TEMPLETON
1	20/21	5518	Hog Canyon Road	1120	1 mile N/O Estrella Rd.	Independence Ranch Pl.	23	1597	36731	64	64	7/15/2016	TIER 1	1016	R	COL	N3	AC/AC	Chip Seal 1/4 Inch	9/15/2009	NORTH PASO
1	20/21	5518	Hog Canyon Road	1140	1 mile N/O Indepenance Ranch	Buckhorn Ridge Pl.	22	1991	43802	68	68	7/15/2016	TIER 1	1016	R	COL	N3	AC/AC	Chip Seal 1/4 Inch	9/15/2009	NORTH PASO
1	20/21	5518	Hog Canyon Road	1150	Buckhorn Ridge Place	Von Dollon Rd.	22	4823	106106	70	70	7/15/2016	TIER 1	1016	R	COL	N3	AC/AC	Chip Seal 1/4 Inch	9/15/2009	NORTH PASO
1	20/21	5209	Hollyhock Lane	1110	El Pomar Dr.	Neal Spring Rd.	21	5208	109368	63	63	7/28/2016	TIER 1		R	RES	N3	AC	Chip Seal 5/16 Inch	8/8/2012	N. TEMPLETON
1	20/21	5190	Horstman Street	1110	Abramson Rd. San Luis Obispo Road	Las Tablas Rd.	38	1328 3569	50464 128484	72 72	72 72	7/28/2016 7/7/2016	TIER 1	1164 839	U	RES	N2 N4	AC/AC	Chip Seal 1/4 Inch Overlay 1 Inch	11/10/2009	N. TEMPLETON NORTH PASO
1	20/21	6023 3100	K Street Las Pilitas Road	1110	6 miles E/O Pozo Road	Park Hill Road	22	5217	114774	71	71	8/8/2016	TIER 1	197	R	RES	N4	AC	Chip Seal 5/15 Inch	10/31/2014	POZO
1	20/21	5210	Lupine Lane	1110	Templeton Rd	1 mile N/O Templeton Rd.	24	5280	126720	68	68	7/28/2016	TIER 1	404	R	RES	N2	AC	Chip Seal 5/16 Inch	8/8/2012	N. TEMPLETON
-	20/21	5373	Marbella Lane	1110	East End	Bethel Road	33	480	15840	67	67	7/26/2016	TIER 1		U	RES	N2	AC	Chip Seal 1/4 Inch	11/10/2009	N. TEMPLETON
11	20/21	5360	Martin Avenue	1110	Horstman Street	West End	33	1197	39501	71	71	7/28/2016	TIER 1		U	RES	N2	AC	Chip Seal 1/4 Inch	11/10/2009	N. TEMPLETON
1	20/21	3092	Park Hill Road	1150	1 mile e/o 7 Oaks Lane	Little Quail Ln.	24	5312	127488	62	62	4/8/2016	TIER 1		R	COL	N4	AC/AC	Overlay 1 Inch	8/18/2012	POZO
1	20/21	5165	Petersen Ranch Road	1110	Bethel Road	Duncan Road	37	3870	143190	65	65	11/7/2016	TIER 1	386	U	RES	N2	AC	Chip Seal 1/4 Inch	11/10/2009	N. TEMPLETON
1	20/21	5252	River Road, North	1170	2 miles N/O Wellsona	Estrella Rd.	21	4560	95760	72	72	7/18/2016	TIER 1	-	R	ART	N4	AC	Chip Seal 5/15 Inch		EAST PASO
1	20/21	5252	River Road, North	1170	2 miles N/O Wellsona	Estrella Rd.	21	4560 1325	95760 33125	72	72	7/18/2016	TIER 1	-	R	ART	N4	AC	Chip Seal 5/15 Inch		NORTH PASO EAST PASO
1	20/21	5252	River Road, North	1180	Estrella Rd.	Magdelena Dr. Magdelena Dr.	25 25	1325	33125 33125	72	72 72	7/18/2016 7/18/2016	TIER 1	 	R	ART	N4 N4	AC AC		-	NORTH PASO
1 1	20/21	5252 5252	River Road, North	1180	Estrella Rd. Magdelena Dr.	Cross Canyon Rd.	22	5603	123266	71	71	7/18/2016	TIER 1	<u> </u>	U	ART	N4	AC	Chip Seal 5/15 Inch	<u> </u>	EAST PASO
1	20/21	5252	River Road, North	1190	Magdelena Dr.	Cross Canyon Rd.	22	5603	123266	71	71	7/18/2016	TIER 1	<u> </u>	U	ART	N4	AC	Chip Seal 5/15 Inch		NORTH PASO
1	20/21	5402	Ruth Way	1110	South End	Cow Meadow Place	38	684	25992	64	64	7/27/2016	TIER 1		R	RES	N2	AC			N. TEMPLETON
	LUILI	5284	San Juan Street	1110	First Street	Second Street	27	370	9990	62	62	8/17/2016	TIER 1	319	U	RES	N3	AC	Chip Seal 5/16 Inch	8/21/2012	SHANDON



MAINT. DISTRICT	FY	Street	RoadName	Section ID	BegLocation	EndLocation	Width	Length	Area	Current PCI	Inspected PCI	Inspected Date	Tier	ADT	Urban/ Rural	FC	Maint. Area	Surface Type	Maintenance Treatment	Treatment Date	Community
1	20/21	6008	San Marcos Road	1110	Naciemento Lake Dr.	1 Mile E/O Naciemento Lk Dr	22	5280	116160	65	65	7/13/2016	TIER 1		R	COL	N5	AC	Chip Seal 5/16 Inch	8/25/2011	NORTH PASO
1	20/21	6008	San Marcos Road	1140	Hop Ranch Rd.	1 Mile E/O Hop Ranch	22	5280	116160	64	64	7/13/2016	TIER 1		U	COL	N5	AC	Chip Seal 5/16 Inch	8/25/2011	NORTH PASO
1	20/21	4413	Shell Creek Road	1120	1 mile N/O Hwy 58	2 miles N/O Hwy 58	21	5280	110880	72	72	9/8/2016	TIER 1		R	COL	N6	AC			CA. VALLEY
1	20/21	1152	Soda Lake Road	1110	Highway 58	1 Mile S/E of Hwy 58	20	5280	105600	68	68	6/28/2016	TIER 1		R	COL	N6	AC/AC	AC Surface Recycling - Hot	7/11/2013	CA. VALLEY
1	20/21	4080	South El Pomar Road	1170	1 mile n/o El Pomar Drive	Creston Road	22	3023	66506	66	66	8/18/2016	TIER-1	2397	R	COL	N5	AC	Chip Seal 5/16 Inch	8/12/2012	S. TEMPLETON
1	20/21	4373	Suncrest Drive	1110	Peacock Court	Petersen Ranch Rd.	33	535	17655	72	72	7/26/2016	TIER 1	-	U	RES	N2	AC	Chip Seal 1/4 Inch	11/10/2009	N. TEMPLETON
1	20/21	5205	Vaguero Road	1120	Begin pavement	Neal Spring Rd.	21	1419	29799	69	69	7/22/2016	TIER 1		R	RES	N2	AC	Chip Seal 5/16 Inch	8/5/2012	S. TEMPLETON
1	20/21	5389	Ventana Del Robles	1110	Lincoln Avenue	End	33	394	13002	60	60	7/27/2016	TIER 1	158	U	RES	N2	AC			N. TEMPLETON
1	20/21	5352	Viborg Road	1110	Woodland Road	Wellsona Rd.	19	2087	39653	63	63	1/8/2016	TIER 1		R	RES	N4	AC	Chip Seal 5/16 Inch	7/11/2013	EAST PASO
1	20/21	5257	Villa Lots Road	1110	Paso Robles C L, 38th St	Wild Rose Lane	20	3441	68820	66	66	1/8/2016	TIER 1		U	COL	N5	AC	Chip Seal 5/16 Inch	7/11/2013	NORTH PASO
1	20/21	5257	Villa Lots Road	1120	Wild Rose Lane	Begin Gravel	19	1740	33060	72	72	1/8/2016	TIER 1		R	COL	N5	AC	Chip Seal 5/16 Inch	7/18/2013	NORTH PASO
1	20/21	5156	Vineyard Drive	1140	Oak View Road	Winery Road	25	3265	81625	67	67	8/7/2016	TIER 1		R	ART	N2	AC	Chip Seal 5/16 Inch	7/15/2013	WEST PASO
1	20/21	5156	Vineyard Drive	1150	Winery Road	Highway 46	24	3335	80040	61	61	8/7/2016	TIER 1		R	ART	N2	AC	Chip Seal 5/16 Inch	7/15/2013	WEST PASO
1	20/21	6067	Von Dollen Road	1120	1 mile W/O Ranchita Cyn.	2 miles W/O Ranchita Cyn.	22	5280	116160	61	61	7/15/2016	TIER 1		R	COL	N3	AC/AC	Chip Seal 1/4 Inch	9/15/2007	NORTH PASO
1	20/21	5353	Woodland Road	1110	Viborg Road	Stockdale Road	19	1176	22344	67	67	1/7/2016	TIER 1		R	RES	N4	AC	Chip Seal 5/16 Inch	7/11/2013	NORTH PASO
3	20/21	1477	Adina Way	4110	Margie Place	Division St.	33	512	16896	63	63	12/7/2016	TIER 1		U	RES	S3	AC			S. NIPOMO
3	20/21	1087	Aloha Place	4110	Lakeside Avenue	Security	21	402	8442	63	63	6/22/2016	TIER 1		U	RES	S4	AC			OCEANO
3	20/21	3175	Avon Avenue	3110	Norwich Avenue	Ardath Drive	30	2031	60930	64	64	6/21/2016	TIER 1	235	U	RES	S5	AC			CAMBRIA
, 3	20/21	5079	Banbury Road	3110	Malvern Avenue	End	31	999	30969	67	67	6/22/2016	TIER 1		U	RES	S5	AC	Micro Surfacing	11/5/2013	CAMBRIA
3	20/21	2209	Bear Canyon Lane	4110	North End	Royal Oak Pl.	22	2562	56364	66	66	7/25/2016	TIER 1		R	RES	S2	AC	SLURRY SEAL	9/5/2003	AG
3	20/21	5092	Burton Drive	3140	Highway 1	Main Street	32	5458	174656	68	68	6/30/2016	TIER 1	3682	U	COL	S5	AC/AC	Overlay 1 Inch	6/18/2007	CAMBRIA
3	20/21	5356	Cambria Pines Road	3120	Hwy 1	MP 0.301	24	1588	38112	67	67	7/26/2016	TIER 1	366	U	RES	S5	AC			CAMBRIA
3	20/21	1292	Cameo Way	4110	Halcyon Rd.	End	22	1175	25850	67	67	6/23/2016	TIER 1		R	RES	S4	AC	7		AG
3	20/21	1253	Camino Caballo	4120	Waypoint Dr.	Pomeroy Rd.	26	5865	152490	64	64	5/7/2016	TIER 1	2760	U	RES	S3	AC	Cape Seal	8/10/2003	NIPOMO
3	20/21	3123	Canet Road	3110	Highway 1	End End	19	2260	42940	65	65	6/20/2016	TIER 1	98	R	RES	S1	AC	Chip Seal 5/16 Inch	8/15/2011	CAYUCOS
3		3147	Coneio Court	3110	Tierra Drive	End	43	97	4171	62	62	8/15/2016	TIER 1		U	RES	S5	AC/AC		4/1/2015	LOS OSOS
	20/21	(500)00		4140	Verde Canyon	1 mile n/o Verde Canvon	23	5280	121440	68	68	7/20/2016	TIER 1	1720	R	ART	S2	AC	RECONSTRUCT STRUCTURE (AC)	4/3/2003	EAST A.G.
3	20/21	2014	Corbett Canyon Road	4110	Sandydale Dr.	End End	25	646	16150	66	66	7/15/2016	TIER 1	1120	U	RES	S3	AC			NIPOMO
		1239	Cory Way	4170	South Las Flores Dr.	Orchard Ave.	33	4469	147477	66	66	7/15/2016	TIER 1	4635	U	COL	S3	AC	RECONSTRUCT STRUCTURE (AC)	4/25/2005	S. NIPOMO
3	20/21	1002	Division Street	3110	Pacific Ave.	Cass Ave.	21	450	9450	66	66	2/8/2016	TIER 1	4000	U	RES	S1	AC	Chip Seal 1/4 Inch	10/1/2009	CAYUCOS
3		0.000000	Eighteenth Street-Cayucos	3110	S. Ocean Ave.	N. E. End	23	385	8855	63	63	2/8/2016	TIER 1	-	U	RES		AC	Chip Seal 1/4 Inch	10/1/2009	CAYUCOS
3	20/21	4263	Eighth Street		Pierce Avenue	Pineridge Drive	19	390	7410	60	60	6/22/2016	TIER 1	-	U	RES		AC	Olip Seal 1/4 Hell	10/112000	CAMBRIA
3	20/21	5074	Ernest Place	3110	1.151552.1111111	S. Ocean Ave.	22	484	10648	63	63	2/8/2016	TIER 1	-	U	RES		AC	Chip Seal 1/4 Inch	10/1/2009	CAYUCOS
3	20/21	4266	Fifth Street	3110	Pacfic Ave.	San Rafael St.	40	1916	76640	61	61	7/27/2016	TIER 1	-	U	RES	200	AC/AC	Overlay 2 Inch	7/2/2002	AVILA BEACH
3	20/21	2075	First Street - Avila	3110	Avila Beach Dr.	San Francisco St.	55	363	19965	63	63	7/27/2016	TIER 1	4402	U	RES		AC	Orenay E nen	772202	AVILA BEACH
3	20/21	2076	Front Street	3110	San Juan Street	San Rafael St.	62	1081	67022	61	61	7/27/2016	TIER 1	5781	U	RES		AC/AC	Overlay 2 Inch	7/2/2002	AVILA BEACH
3	20/21	2076	Front Street	3120	San Miguel St.		20	1964	39280	68	68	7/21/2016	TIER 1	3/61	R	RES		ACAC	Chip Seal 5/16 Inch	8/25/2012	SLO
3	20/21	2096	Hansen Lane	3110	Orcutt Rd.	East End of pavement		261	8874	68	68	6/7/2016	TIER 1	-	U	RES		AC	Crap Sear & To rich	0232012	OCEANO
3	20/21	1269	Henderson Lane	4110	Highway 1		34	-35.0			67	7/26/2016	TIER 1	-	R	RES	249.6	AC	Cape Seal	8/10/2003	AG
3	20/21	2109	Heritage Lane	4110	La Teena Pl.	East End	29	1555	45095	67				550		RES		AC	Cape Seal	8102003	EAST A.G.
3	20/21	2034	Hi Mountain Road	4160	1 Mile E/O Big Baldy Way	2 Miles E/O Big Baldy Way	21	5280	110880	61	61	7/21/2016 5/7/2016	TIER 1	559	R	RES	S2 S3	AC	-	-	NIPOMO
3	20/21	1425	High Meadow Road	4110	Lassen Drive	Humbolt	22	915	20130	63			_		U	RES	_	AC			CAMBRIA
3	20/21	5142	Hillcrest Drive	3110	Cornwall St.	Pinewood Dr.	26	3726	96876	60	60	5/7/2016 7/18/2016	TIER 1	891	R	COL	S5 S2	AC	RECONSTRUCT STRUCTURE (AC)	7/9/2007	EAST A.G.
3	20/21	2023	Huasna Road	4140	3 miles E/O Lopez Dr.	4 miles E/O Lopez Dr.	21	5280	110000	65						_		AC AC	RECONSTRUCT STRUCTURE (AC)	7/9/2007	EAST A.G.
3	20/21	2023	Huasna Road	4210	10 miles E/O Lopez	Huasna Townsite	23	1489	34247	63	63	7/22/2016	TIER 1	891	R	COL	S3	7.10		445	
3	20/21	5076	Leona Drive	3110	Ross Road	Ardath Drive	22.6	376	8497.6	64	64	6/22/2016	TIER 1	_	U	RES	_	AC	Micro Surfacing	11/5/2013	CAMBRIA
3	20/21	1305	Live Oak Ridge Road	4110	Pomeroy Rd.	Hetrick Ave.	18	3606	64908	69	69	7/7/2016	TIER 1	973	U	RES	S3	AC			NIPOMO
3	20/21	1061	Los Berros Road	4120	Falcon Crest Dr.	El Campo Rd.	29	4293	124497	68	68	1/7/2016	TIER 1	4450	R	COL	S4	AC/AC	Overlay 2 Inch	10/15/2002	MESA
3	20/21	1478	Margie Place	4110	Adina Way	S. Frontage Rd	33	314	10362	63	63	6/23/2016	TIER 1	-	U	RES		AC			S. NIPOMO
3	20/21	1194	Matilija Lane	4110	Idylwild Pl.	Callender Road	26	1978	51428	63	63	1/7/2016	TIER 1		R	RES		AC		10000000	NIPOMO
3	20/21	5085	McCabe Drive	3110	Ardath Dr.	Orion PI.	20	1371	27420	63	63	6/23/2016	TIER 1		U	RES	Charles Co.	AC	Micro Surfacing	11/10/2013	CAMBRIA
3	20/21	5040	Melrose Avenue	3120	Begin Pavement	Berwick Dr.	19	215	4085	64	64	6/29/2016	TIER 1	-	U	RES	S5	AC			CAMBRIA
3	20/21	1226	Mona Lei Court	4110	W. End *	Scott Lee Drive	37	193	7141	63	63	6/27/2016	TIER 1	_	U	RES		AC			OCEANO
3	20/21	2037	Morretti Canyon Road	3110	Orcutt Rd.	End (Cattle Guard)	13	3854	50102	62	62	7/26/2016	TIER 1	_	R	RES		AC	Chip Seal 5/16 Inch	8/23/2012	SLO
3	20/21	2003	Noyes Road	4110	Old Oak Park Rd.	La Teena Place	40	5283	211320	68	68	6/24/2016	TIER 1	141	R	COL	S2	AC		1	AG



MAINT. DISTRICT	FY	Street ID	RoadName	Section ID	BegLocation	EndLocation	Width	Length	Area	Current PCI	Inspected PCI	Inspected Date	Tier	ADT	Urban/ Rural	FC	Maint. Area	Surface Type	Maintenance Treatment	Treatment Date	Community
3	20/21	2003	Noyes Road	4120	La Teena Place	East Ormande Road	27	3286	88722	65	65	6/24/2016	TIER 1	141	R	COL	S2	AC			AG
3	20/21	2003	Noyes Road	4130	East Ormande Road	Hwy 227	31	3845	119195	63	63	6/24/2016	TIER 1	141	R	COL	S2	AC/AC	Overlay 1 Inch	5/2/2000	AG
3	20/21	2307	Oak Park Boulevard	4110	P B City Limits	Old Oak Park Rd.	47	2566	120602	64	64	1/8/2016	TIER 1	1053	U	ART	S2	AC	RECONSTRUCT STRUCTURE (AC)	4/14/2006	AG
3	20/21	3084	O'Connor Way	3120	Big Culverts	MP 1.677	32.6	5280	172128	67	67	7/29/2016	TIER 1	687	R	COL	S2	AC	Chip Seal 5/16 Inch	8/15/2011	sLO
3	20/21	3084	of sonnor	3130	MP 1.677	MP 2.677	33	5280	174240	68	68	7/29/2016	TIER 1	687	R	COL	S2	AC/AC	Chip Seal 5/16 Inch	8/15/2011	SLO
3	20/21	2002	OLDOAR PARK	4120	Vetter Lane	Ormonde Road	22	5128	112816	68	68	6/24/2016	TIER 1		R	ART	S2	AC			AG
3	20/21	2066	Ontario Road	3110	Avila Beach Drive	San Luis Bay Dr.	30	5637	169110	66	66	7/28/2016	TIER 1	5263	U	RES	S5	AC			AVILA BEACH
3	20/21	2039	Orcutt Road	3110	Lopez Dr.	1 Mile N/O Lopez Dr.	28	5280	147840	67	67	7/25/2016	TIER 1	3100	R	COL	S2	AC	Chip Seal 5/16 Inch	8/23/2012	SLO
3	20/21	3007	Pecho Road	3110	Los Osos Valley Road	Binscarth Road	23	2083	47909	64	64	10/8/2016	TIER 1	2342	U	COL	S2	AC/AC	Micro Surfacing	4/1/2015	LOS OSOS
3	20/21	3007	Pecho Road	3120	Binscarth Road	End	15	72	1080	64	64	10/8/2016	TIER 1	2342	U	COL	S2	AC/AC	Micro Surfacing	4/1/2015	LOS OSOS
3	20/21	2084	Prefumo Canyon Road	3120	Serpintine Ln.	1 Mile W/O Serpintine Ln.	16	5280	84480	60	60	7/29/2016	TIER 1	200	R	COL	S2	AC			SLO
3	20/21	5063	Preston St	3110	Spencer St.	End of Pavement	19.4	240	4656	68	68	6/21/2016	TIER 1		U	RES	S5	AC			CAMBRIA
3	20/21	1320	Quarterhorse Way	4110	S. End	Shetland Pl.	30	1170	35100	60	60	6/23/2016	TIER 1		R	RES	S4	AC			AG
3	20/21	2078	San Antonio Street	3110	Front St.	San Luis St.	41	783	32103	60	60	7/28/2016	TIER 1	242	U	RES	S2	AC			AVILA BEACH
3	20/21	2082	San Francisco Street	3110	Front Street	First St.	55	295	16225	64	64	7/27/2016	TIER 1		U	RES	S2	AC			AVILA BEACH
3	20/21	2081	San Miguel Street	3110	Front Street	Avila Beach Dr.	38	1251	47538	61	61	7/27/2016	TIER 1		U	RES	S2	AC			AVILA BEACH
3	20/21	2077	San Rafael Street	3110	Front St.	San Luis St.	25	1227	30675	62	62	7/27/2016	TIER 1		U	RES	S2	AC			AVILA BEACH
3	20/21	4204	Santa Rita Road	3110	Old Creek Rd.	End of Pavement	21	6367	133707	62	62	7/14/2016	TIER 1		R	COL	S1	AC	Chip Seal 1/4 Inch	11/2/2010	N. TEMPLETON
3	20/21	5086	Santa Rosa Creek Road	3190	3 miles' n/o Curti Creek Rd	4 miles n/oCurti CreekRd	16	5280	84480	67	67	6/23/2016	TIER 1	2966	R	COL	S1	AC/AC	Overlay 1 Inch	6/25/2013	CAMBRIA
3	20/21	2027	School Road	4110	Branch Mill Rd.	Huasna Rd.	22	2862	62964	69	69	7/22/2016	TIER 1	- 3	R	RES	S2	AC	RECONSTRUCT STRUCTURE (AC)	7/28/2005	CAMBRIA
		Total and		4110	Branch Mill Rd.	Huasna Rd.	22	2862	62964	69	69	7/22/2016	TIER 1		R	RES	S2	AC	RECONSTRUCT STRUCTURE (AC)	7/28/2005	EAST A.G.
3	20/21	2027	School Road	10.110		Hacienda Dr.	23	2680	61640	67	67	3/8/2016	TIER 1	1689	U	RES	S1	AC/AC	SURFACE TREATMENT	8/31/2014	CAYUCOS
3	20/21	4218	Shearer Avenue	3110	Chaney Drive	End	25	545	13625	65	65	6/7/2016	TIER 1	1009	U	RES	S3	AC	SURPACE TREATMENT	431/2014	NIPOMO
3	20/21	1316	Silver Dollar Lane	4110	Camino Caballo			0.10				18 SECTION SECTION	TIER 1		U	RES	S1	AC	Chip Seal 1/4 Inch	10/1/2009	CAYUCOS
3	20/21	4251	Sixteenth Street-Cayucos	3110	Pacific Avenue	Cass Ave.	22	525	11550	69	69	2/8/2016	-		_				Chip Seal 1/4 Inch	10/1/2009	CAYUCUS
3	20/21	5274	SLO San Simeon Road	3110	Highway 1 (North)	Highway 1 (South)	27	3140	84780	61	61	6/28/2016	TIER 1		R	RES	S6	AC			
3	20/21	3125	South Bay Blvd	. 3140	Santa Ysabel Road	Turri Road	39	2412	94068	68	68	8/15/2016	TIER 1	14000		ART	S5	AC/AC	OVERLAY	4/1/2015	LOS OSOS
3	20/21	2302	Vachell Lane	3110	Buckley Rd.	SLOCL	29	598	17342	65	65	1/8/2016	TIER 1		R	COL	S5	AC			SLO
3	20/21	3135	Vallejo Road	3110	Rodman Drive	N. End	33	170	5610	63	63	10/8/2016	TIER 1		U	RES	S2	AC/AC			LOS OSOS
3	20/21	1279	Verano Way	4110	Primavera Lane	High Meadow Dr.	21	1641	34461	64	64	8/7/2016	TIER 1		U	RES	S3	AC			S. NIPOMO
3	20/21	5115	Wallbridge Drive	3110	Windsor Blvd.	End	33	128	4224	60	60	5/7/2016	TIER 1		U	RES	S5	AC	Micro Surfacing	11/10/2013	CAMBRIA
3	20/21	1323	Welsh Lane	4110	Thoroughbred PI.	End	30	381	11430	68	68	6/7/2016	TIER 1		R	RES	S4	AC			AG
3	20/21	3152	Yama Lane	3110	South End	North End	18.6	354	6584.4	64	64	8/15/2016	TIER 1		U	RES	S5	AC/AC	OVERLAY	4/1/2015	LOS OSOS
60.21	MILES									,			,		,				·		,
1	21/22	5255	Adelaida Road	1150	1 mile E/O Vinyard Dr.	Adara Rd.	22	3264	71808	73	73	1/8/2016	TIER 1	1122	R	COL	N1	AC/AC	Chip Seal 1/4 Inch	9/25/2009	WEST PASO
1	21/22	5255	Adelaida Road	1160	Adara Rd.	1 mile E/O Adara Rd.	22	5280	116160	77	77	1/8/2016	TIER 1	1122	R	COL	N1	AC/AC	Chip Seal 1/4 Inch	9/25/2009	WEST PASO
1	21/22	5255	Adelaida Road	1230	Vine Hill Ln	Nacimiento Lake Dr.	23	5283	121509	79	79	1/8/2016	TIER 1	1122	R	COL	N1	AC/AC	Chip Seal 1/4 Inch	9/25/2009	WEST PASO
1	21/22	6069	Aldo Way	1110	16th Street	Armand Avenue (north)	33	802	26466	78	78	7/7/2016	TIER 1		U	RES	N4	AC			NORTH PASO
1	21/22	4079	Almond Drive	1120	Box Culvert # 0.727	S. El Pomar Rd.	22	5226	114972	74	74	7/25/2016	TIER 1	2760	R	RES	N5	AC	Chip Seal 5/16 Inch	8/16/2012	S. TEMPLETON
1	21/22	6070	Armand Avenue	1110	Aldo Way	East End	33	507	16731	77	77	7/7/2016	TIER 1		U	RES	N4	AC			NORTH PASO
1	21/22	4374	Aurora Way	1110	Peterson Ranch Road	Peacock Court	33	569	18777	78	78	7/26/2016	TIER 1		U	RES	N2	AC	Chip Seal 1/4 Inch	11/10/2009	N. TEMPLETON
1	21/22	5192	Brewer Street	1110	2nd St.	Gibson Rd.	33	1532	50556	74	74	7/28/2016	TIER 1		U	RES	N2	AC	Chip Seal 1/4 Inch	11/10/2009	N. TEMPLETON
1	21/22	4317	Carmel Road	1140	new Pvm't 7,788' N/O San Anton	Santa Barbara Rd.	22	3067	67474	76	76	5/8/2016	TIER 1	572	R	RES	N4	AC			S. TEMPLETON
1	21/22	5391	Cattail Road	1110	South End	Whitewater Road	33	1340	44220	76	76	7/27/2016	TIER 1		U	RES	N2	AC	Chip Seal 1/4 Inch	11/10/2009	N. TEMPLETON
1	21/22	5390	Creekside Ranch Road	1120	RR Xing	East End	24	525	12600	75	75	7/27/2016	TIER 1		U	RES	N2	AC	Chip Seal 1/4 Inch	11/10/2009	N. TEMPLETON
1	21/22	4078	Cripple Creek Road	1120	El Pomar Dr.	1 mile N/O El Pomar Dr	20	5280	105600	76	76	7/21/2016	TIER 1	709	R	COL	N5	AC/AC	Overlay 1 Inch	11/20/2011	EAST PASO
1	21/22	4078	Cripple Creek Road	1130	1 mile N/O El Pomar Dr.	Creston Rd.	22	3402	74844	74	74	7/25/2016	TIER 1	709	R	COL	N5	AC/AC	Overlay 1 Inch	11/20/2011	EAST PASO
1	21/22	4372	Dolores Lane	1110	Templeton Hills Rd.	Elizabeth Court	26	1191	30966	75	75	7/26/2016	TIER 1	1	R	RES	N2	AC	Chip Seal 1/4 Inch	11/10/2009	N. TEMPLETON
1	21/22	5551	East Centre St.	1120	Toby Way	End of Co. Maint. Rd.	24.5	4672	114464	79	79	7/14/2016	TIER 1		U	COL	N1	AC/AC	Overlay 2 Inch	8/15/2010	SHANDON
1	21/22	5322	El Portal Drive	1110	West Centre St.	Escondido Way	20	524	10480	74	74	8/8/2016	TIER 1	\vdash	U	RES	N3	AC	Chip Seal 5/16 Inch	8/21/2012	SHANDON
	_			1240	3 miles e/o Martingale Cir	Hwy 46	22	3687	81114	76	76	7/20/2016	TIER 1	500	R	COL	N3	AC/AC	Overlay 2 Inch	9/25/2007	EAST PASO
1	21/22	5229 4336	Estrella Road Fisher Court	1110	Brewer Street	West End	36	136	4896	78	78	7/20/2016	TIER 1	300	U	RES	N2	ACAC	Chip Seal 1/4 Inch	12/7/2009	N. TEMPLETON
1	21/22	4342	Gibson Road	1110	End	Main Street	38	826	31388	73	73	7/26/2016	TIER 1		U	RES	N2	AC	Chip Seal 1/4 Inch	11/10/2009	N. TEMPLETON
1	21/22	5188	Hawley Street	1110	Salinas Ave.	Abramson Rd.	33	2596	85668	74	74	7/28/2016	TIER 1		U	RES	N2	AC	Chip Seal 1/4 Inch	11/10/2009	N. TEMPLETON
1	21/22	4376	Headwaters Road	1110	Creekside Ranch Road	River Run Road	33	668	22044	76	76	7/27/2016	TIER 1		U	RES	N2	AC	Chip Seal 1/4 Inch	11/10/2009	N. TEMPLETON
1	21/22	4082	Homestead Road	1110	Highway 41	South El Pomar Road	22	5360	117920	75	75	7/28/2016	TIER 1	1455	R	RES	N2	AC	Chip Seal 5/16 Inch	8/12/2012	N. TEMPLETON



MAINT. DISTRICT	FY	Street	RoadName	Section ID	BegLocation	EndLocation	Width	Length	Area	Current PCI	Inspected PCI	Inspected Date	Tier	ADT	Urban/ Rural	FC	Maint. Area	Surface Type	Maintenance Treatment	Treatment Date	Community
1	21/22	5362	Honey Way	1110	Las Tables Rd.	Hawley St.	33	1180	38940	74	74	7/28/2016	TIER 1		U	RES	N2	AC	Chip Seal 1/4 Inch	11/10/2009	N. TEMPLETON
1	21/22	5361	Julie Lane	1110	S. End	Abramson Rd.	34	1146	38964	79	79	7/28/2016	TIER 1		U	RES	N2	AC	Chip Seal 1/4 Inch	11/10/2009	N. TEMPLETON
1	21/22	6021	L Street	1120	South End	20th St	33	1199	39567	77	77	7/7/2016	TIER 1		U	RES	N4	AC			NORTH PASO
1	21/22	4402	La Panza Road	1160	Stage Springs	1 mile E/O Stage Springs	23	5280	121440	75	75	4/8/2016	TIER 1	759	R	RES	N2	AC	RECONSTRUCT STRUCTURE (AC)	4/3/2003	EAST PASO
. 1	21/22	6078	La Purisima Court	1110	S. End	Ladrillos Way	33	337	11121	77	77	7/7/2016	TIER 1		U	RES	N4	AC			NORTH PASO
1	21/22	6079	Ladrillos Way	1110	L Street	San Juan Batista	33	490	16170	77	77	7/7/2016	TIER 1	_	U	RES	N4	AC			NORTH PASO
1	21/22	5519	Lampton Street	3110	Sherwood Dr.	Marlborough Lane	21	868	18228	77	77	11/7/2016	TIER 1		U	RES	N2	AC			CAMBRIA
1	21/22	4339	Laura Court	1110	West End	East End	33	921	30393	76	76	7/26/2016	TIER 1		U	RES	N2	AC	Chip Seal 1/4 Inch	10/20/2009	N. TEMPLETON
1	21/22	4343	Lone Oak Way	1110	Peterson Ranch Road	Terebinth Lane	33	553	18249	78	78	7/26/2016	TIER 1		U	RES	N2	AC	Chip Seal 1/4 Inch	11/10/2009	N. TEMPLETON
1	21/22	5210	Lupine Lane	1130	2 miles N/O Templeton Rd.	El Pomar Dr.	24	3610	86640	76	76	7/27/2016	TIER 1	404	R	RES	N3	AC	Chip Seal 5/16 Inch	8/8/2012	N. TEMPLETON
1	21/22	6100	Lynch Canyon Road	1120	1 mile from begin AC	Interlake Road	25	3466	86650	73	73	7/13/2016	TIER 1	635	R	RES	N5	AC	Chip Seal 1/4 Inch	9/12/2009	NORTH PASO
1	21/22	4340	Margetts Avenue	1110	Godell Street	Templeton Hills Road	33	800	26400	78	78	7/27/2016	TIER 1		U	RES	N2	AC	Chip Seal 1/4 Inch	10/20/2009	S. TEMPLETON
1	21/22	5277	Nacimiento Lake Drive	1140	Oak Flat Road (East)	Mustard Creek Road	33	3438	113454	76	76	7/13/2016	TIER 1	4500	R	ART	N5	AC	Chip Seal 1/4 Inch	9/25/2009	NORTH PASO
1	21/22	5277	Nacimiento Lake Drive	1150	Mustard Creek Road	Oak Flat Road (West)	40	4349	173960	78	78	7/13/2016	TIER 1	4500	R	ART	N5	AC	Chip Seal 1/4 Inch	9/25/2009	NORTH PASO
1	21/22	6077	Pala Mission Way	1110	L Street	Juan Bautista St.	33	448	14784	77	77	7/7/2016	TIER 1	894	U	RES	N4	AC			NORTH PASO
1	21/22	3092	Park Hill Road	1120	1 mile e/o Highway 58	2 miles e/o Highway 58	22	5280	116160	77	77	4/8/2016	TIER 1		R	COL	N4	AC	Chip Seal 5/15 Inch		POZO
1	21/22	3092	Park Hill Road	1170	1 mile e/o Little Quail Ln.	2 miles e/o Little Quail Ln.	20	5280	105600	76	76	4/8/2016	TIER 1		R	COL	N4	AC/AC	Overlay 1 Inch	8/18/2012	POZO
1	21/22	6051	Pleasant Road	1110	Estrella Rd.	1 mile N/O Estrella Rd.	21.4	5280	112992	76	76	7/19/2016	TIER 1	246	R	RES	N3	AC			EAST PASO
1	21/22	6051	Pleasant Road	1120	1 mile N/O Estrella Rd.	2 miles N/O Estrella Rd.	22	5280	116160	75	75	7/19/2016	TIER 1	246	R	RES	N3	AC			EAST PASO
1	21/22	3089	Pozo Road	1110	Highway 58	1 mile E/O Hwy. 58	33	5280	174240	75	75	2/8/2016	TIER 1	1070	R	COL	N4	AC	RECONSTRUCT STRUCTURE (AC)	5/1/2006	POZO
1	21/22	3089	Pozo Road	1120	1 mile E/O Hwy. 58	2 miles E/O Hwy. 58	35	5280	184800	76	76	2/8/2016	TIER 1	1070	R R	COL	N4	AC	Chip Seal 5/15 Inch	5/1/2006	POZO
1	21/22	3089 4058	Pozo Road San Antonio Road	1140	3 miles E/O Hwy. 58 Carmel Rd.	Las Pilitas Road N. Santa Margarita Rd.	29	2753 5265	85343 152685	73 75	73 75	2/8/2016 5/8/2016	TIER 1	1070	R	COL	N4 N4	AC AC	RECONSTRUCT STRUCTURE (AC) Chip Seal 5/15 Inch	5/1/2006	POZO S. TEMPLETON
1	21/22	6080	San Juan Bautista Street	1110	Ladrillos Way	Pale Mission Way	33	531	17523	77	77	7/7/2016	TIER 1		U	RES	N4	AC	Chip Seal 5/15 Inch		NORTH PASO
1	21/22	6008	San Marcos Road	1120	1 Mile E/O Naciemento Lk Dr	Mahoney Road	22	3190	70180	74	74	7/13/2016	TIER 1		R	COL	N5	AC	Chin Seal 5/16 Inch	8/25/2011	NORTH PASO
1	21/22	4381	Santa Ysabel Road	1110	South End	River Road	28	4019	112532	75	75	1/8/2016	TIER 1		R	RES	N2	AC			N. TEMPLETON
1	21/22	1152	Soda Lake Road	1120	1 Mile S/E of Hwy 58	2 Miles S/E of Hwy 58	20	5280	105600	77	77	6/28/2016	TIER 1		R	COL	N6	AC/AC	AC Surface Recycling - Hot	7/11/2013	CA. VALLEY
1	21/22	4080	South El Pomar Road	1130	1 mile e/o Homestead Road	Rancho Road	21	3622	76062	77	77	7/22/2016	TIER 1	2397	R	COL	N5	AC/AC	Chip Seal 5/16 Inch	8/10/2012	S. TEMPLETON
1	21/22	4080	South El Pomar Road	1140	Rancho Road	Almond Road	21	3805	79905	77	77	7/22/2016	TIER 1	2397	R	COL	N5	AC	Chip Seal 5/16 Inch	8/12/2012	S. TEMPLETON
1	21/22	5307	Spanish Camp Road	1110	River Road (south)	Beaver Creek Road	24	1976	47424	74	74	7/29/2016	TIER 1		R	RES	N2	AC			N. TEMPLETON
1	21/22	6074	St. Francis Way	1110	San Buenaventura Way	L Street	33	227	7491	77	77	7/7/2016	TIER 1		U	RES	N4	AC			NORTH PASO
1	21/22	5205	Vaquero Road	1110	El Pomar Dr.	Begin gravel	21	3535	74235	79	79	1/8/2016	TIER 1		R	RES	N3	AC	Chip Seal 5/16 Inch	8/5/2012	S. TEMPLETON
1	21/22	6039	Verde Place	1210	Crispin Avenue	Tielo Street	33	242	7986	78	78	7/7/2016	TIER 1		U	RES	N4	AC			NORTH PASO
1	21/22	4383	Via Rojas	1110	Malvasia Ct.	Bethal Rd.	33	2408	79464	79	79	7/25/2016	TIER 1		U	RES	N2	AC			N. TEMPLETON
1	21/22	5156	Vineyard Drive	1170	Jack Creek Road	1 mile E/O Jack Crk. Rd.	22	5280	116160	78	78	8/7/2016	TIER 1		R	ART	N2	AC/AC	Chip Seal 1/4 Inch	9/28/2009	WEST PASO
1	21/22	4377	Waterfall Road	1110	River Run Road	Creekside Ranch Road	33	635	20955	76	76	7/27/2016	TIER 1		U	RES	N2	AC	Chip Seal 1/4 Inch	11/10/2009	N. TEMPLETON
1	21/22	5394	Whitewater Road	1110	Cattail Road	Granite Road	33	372	12276	75	75	8/17/2016	TIER 1	871	U	RES	N2	AC	Chip Seal 1/4 Inch	11/10/2009	N. TEMPLETON
3	21/22	2029	Alisos Rd.	4110	Huasna Rd.	Begin Gravel	18	3437	61866	73	73	1/7/2016	TIER 1	300.00	R	RES	S2	AC			FAST A G
3	21/22	1241	Avenida de Socios	4110	Division Street	N End	37	350	12950	74	74	12/7/2016	TIER 1		u	RES	S3	AC	Cape Seal	8/10/2003	S. NIPOMO
3	21/22	1053	Avocado Street	4110	Branch Street	Tefft St.	22	394	8668	72	72	11/7/2016	TIER 1		U	RES	S3	AC	Cupt ocu	0102000	S. NIPOMO
3	21/22	1273	Basin Street	4110	West End	Elm St.	33	536	17688	73	73	5/7/2016	TIER 1	_	U	RES	S4	AC	Cape Seal	8/10/2003	OCEANO
3	21/22	3063	Bay Vista Lane	3110	Bayview Heights Drive	End	33.5	612	20502		70	- 1000 00000000000000000000000000000000	TIER 1	_	U	-		AC/AC	OVERLAY	100000000	
3	21/22	3095	Bayview Heights Drive	3110	Calle Cordoniz	East end	22	3148	69256	70	74	8/15/2016 6/30/2016	TIER 1	1730	U	RES	S5 S5	ACIAC	OVERLAT	4/1/2015	LOS OSOS
3	2000	10001000				and the second s	-	77.55000000	1 // // AND	A1175	9000	Contract Contract		1/30				200000000000000000000000000000000000000		4/1/2015	
	21/22	3136	Bowie Drive	3110	Rodman Drive	End Bi	27	370	9990	71	71	10/8/2016	TIER 1		U	RES	S2	AC/AC			LOS OSOS
3	21/22	5058	Bradford Road	3120	Richard Ave.	Bradford PI.	20	2016	40320	69	69	6/29/2016	TIER 1		R	RES	S5	AC			CAMBRIA
3	21/22	2020	Branch Mill Road	4130	Huasna Rd.	School Rd.	24	4525	108600	74	74	7/22/2016	TIER 1	823	R	RES	S2	AC			EAST A.G.
3	21/22	5505	Brighton Lane	3110	Wellington Dr.	N. End	21	734	15414	70	70	1/7/2016	TIER 1		U	RES	S5	AC			CAMBRIA
3	21/22	2089	Buckley Road	3120	Jespersen Road	Hoover Ave.	27	3777	101979	69	69	7/26/2016	TIER 1	4854	U	COL	S5	AC			SLO
3	21/22	2219	Burkhill Lane	4110	W. End	Noyes Road	22	952	20944	72	72	6/24/2016	TIER 1		R	RES	S2	AC			AG
3	21/22	5052	Camborne Place	3110	Newport Ave.	Fern Dr.	22	626	13772	72	72	6/27/2016	TIER 1		U	RES	S5	AC			CAMBRIA
3	21/22	1466	Cascade Ln., Nipomo	4110	Lassen Dr.	Humboldt Dr.	26	700	18200	74	74	8/7/2016	TIER 1		U	RES	S3	AC			NIPOMO
3	21/22	2026	Cecchetti Road	4110	Branch Mill Rd.	Lopez Dr.	19	2545	48355	74	74	7/22/2016	TIER 1	794	R	RES	S2	AC/AC	Overlay 1 Inch	8/12/2013	EAST A.G.
3	21/22	1187	Chamisal Lane	4110	Arabian Way(end)	El Campo Rd.	24	3737	89688	71	71	6/22/2016	TIER 1		R	RES	S4	AC			AG
3	21/22	4249	Circle Drive	3110	Cass Ave,	East End	22	784	17248	74	74	2/8/2016	TIER 1		U	RES	S1	AC	Chip Seal 1/4 Inch	10/1/2009	CAYUCOS
3	21/22	2014	Corbett Canyon Road	4170	Camino Edna	Highway 227 (N)	22	5615	123530	71	71	6/24/2016	TIER 1	1720	R	ART	S2	AC	Chip Seal 5/16 Inch	8/23/2012	EAST A.G.
3	21/22	2104	Corral De Piedra Road	4110	Price Canyon Rd.	North End	20	1351	27020	71	71	7/22/2016	TIER 1		R	RES	S2	AC			SLO
3	21/22	5135	Coventry Lane	3110	South End	140' N/O Weymouth St.	20	893	17860	74	74	1/7/2016	TIER 1		U	RES	S5	AC			CAMBRIA
		2,00		1 31.10								1	1			1		,,,,	1		Or MIDRIA



MAINT. DISTRICT	FY	Street ID	RoadName	Section ID	BegLocation	EndLocation	Width	Length	Area	Current PCI	Inspected PCI	Inspected Date	Tier	ADT	Urban/ Rural	FC	Maint. Area	Surface Type	Maintenance Treatment	Treatment Date	Community
3	21/22	1492	Dahlia Street	4110	North Beechnut Ave.	North Cedarwood Ave.	33	610	20130	73	73	11/7/2016	TIER 1		U	RES	S3	AC			S. NIPOMO
3	21/22	4223	Del Mar Avenue	3110	W. End	Ocean Boulevard	20	165	3300	71	71	3/8/2016	TIER 1		U	RES	S1	AC	SURFACE TREATMENT	8/31/2014	CAYUCOS
3	21/22	1002	Division Street	4150	Bonita School Road	Riverside Road	26.7	6263	167222.1	74	74	7/15/2016	TIER 1	4635	R	COL	S3	AC			S. NIPOMO
3	21/22	4272	E Street	3110	Ocean Front Ave.	N. Ocean Ave.	34	150	5100	72	72	2/8/2016	TIER 1		U	RES	S1	AC			CAYUCOS
3	21/22	5074	Ernest Place	3120	Begin AC	Malvern Dr.	17	119	2023	72	72	6/22/2016	TIER 1		U	RES	S5	AC			CAMBRIA
3	21/22	2126	Fern Canyon Ln.	3110	S. End	Squire Cyn. Rd.	18	496	8928	73	73	7/29/2016	TIER 1		R	RES	S5	AC	SURFACE TREATMENT	12/31/2013	SLO
3	21/22	4252	Fifteenth Street-Cayucos	3110	Pacific Avenue	Cass Ave.	22	485	10670	73	73	2/8/2016	TIER 1		U	RES	S1	AC	Chip Seal 1/4 Inch	10/1/2009	CAYUCOS
3	21/22	1035	Frontage Road	4120	Division St.	Tefft St.	26	3219	83694	71	71	7/14/2016	TIER 1	2957	U	COL	S3	AC/AC	1" OVERLAY	12/31/2014	S. NIPOMO
3	21/22	2058	Hacienda Avenue	3110	Caballeros Ave.	Machado Lane	32	3432	109824	75	75	7/26/2016	TIER 1		U	RES	S2	AC/AC	Overlay 1 Inch	11/25/2008	SLO
3	21/22	4227	Hacienda Drive	3110	End	Ocean Boulevard	23	1271	29233	74	74	3/8/2016	TIER 1		U	RES	S1	AC	SURFACE TREATMENT	8/31/2014	CAYUCOS
3	21/22	1483	Harvest Place	4110	S. End	Primrose Lane	33	304	10032	71	71	6/7/2016	TIER 1		U	RES	S3	AC	OUT NOT THE ATMENT	05//2014	NIPOMO
3	21/22	2092	Higuera Street	3110	Begin Co. Maint Rd.	Hwy 101 N/B On ramp	32	2092	66944	73	73	1/8/2016	TIER 1	5116	U	ART	S5	AC	SURFACE TREATMENT	12/31/2013	SLO
3	21/22	2023	Huasna Road	4150	4 miles E/O Lopez Dr.	5 miles E/O Lopez Dr.	22	5280	116160	70	70	7/18/2016	TIER 1	891	R	COL	S2	AC	RECONSTRUCT STRUCTURE (AC)	7/9/2007	
3	21/22	2023	Huasna Road	4190	8 miles E/O Lopez Dr.	9 miles E/O Lopez Dr.	21	5280	110880	70	70	7/19/2016	TIER 1	891		COL	S3	AC	RECONSTRUCT STRUCTURE (AC)	7/9/2007	EAST A.G.
					Branch and State of State of			BODGS.	0.1000000	1792		The same of the sa	1000000000	35,000	R		2000	10.000			EAST A.G.
3	21/22	1514	Hutton Road	4120	Cuyama Lane	Vista Del Rio	33	3758	124014	73	73	7/15/2016	TIER 1	4618	R	COL	S3	AC/AC	AC Surface Recycling - Hot	1/10/2011	S. NIPOMO
3	21/22	1331	La Vida Lane	4110	Hwy 227	North End	22	942	20724	74	74	7/7/2016	TIER 1		R	RES	S2	AC	SLURRY SEAL	9/5/2003	AG
3	21/22	3144	Las Encinas Drive	3110	West End	East End	33.4	1518	50701.2	72	72	8/15/2016	TIER 1		U	RES	S5	AC/AC		4/1/2015	LOS OSOS
3	21/22	2054	Lewis Lane	3110	Country Club Drive	End	37	2675	98975	74	74	7/26/2016	TIER 1		U	RES	S2	AC	SURFACE TREATMENT	8/31/2014	SLO
3	21/22	3132	Little Morro Creek Road	3120	1 Mile N/O MBCL	2 Miles N/O MBCL	21	5280	110880	71	71	6/21/2016	TIER 1		R	RES	S1	AC	Chip Seal 5/16 Inch	8/5/2011	CAYUCOS
3	21/22	2019	Lopez Drive	4170	1 mile e/o Biddle Park	2 miles e/o Biddle Park	32	5280	168960	71	71	7/20/2016	TIER 1	2901	R	COL	S2	AC			EAST A.G.
3	21/22	1061	Los Berros Road	4110	Valley Rd.	Falcon Crest Dr.	29	2540	73660	- 74	74	1/7/2016	TIER 1	4450	R	COL	S4	AC/AC	Overlay 2 Inch	10/15/2002	MESA
3	21/22	2088	Los Osos Valley Road	3130	South Bay Blvd.	Center of Bridge	76	4390	333640	74	74	1/8/2016	TIER 1	8038	U	ART	S5	AC/AC		4/1/2015	LOS OSOS
3	21/22	1340	Martita Place	4110	Feilcity Way	Frontage Rd.	33	360	11880	72	72	12/7/2016	TIER 1		U	RES	S3	AC			S. NIPOMO
3	21/22	1426	Meadow Oak Drive	4110	South End	Halcyon Rd.	19	1006	19114	74	74	5/7/2016	TIER 1		R	RES	S4	AC			AG
3	21/22		Oak Ridge Drive	3110	Las Encinas Drive	Los Osos Valley Road	37	1506	55722	71	71	8/15/2016	TIER 1	15	U	RES	S5	AC/AC		4/1/2015	LOS OSOS
3	21/22	2039	Orcutt Road Otono Lane	3130 4110	Varian Circle	Tiffinay Ranch Rd.	28	5600	156800	75	75	7/25/2016	TIER 1	3100	R	COL	S2	AC	Chip Seal 5/16 Inch	8/23/2012	SLO
3	21/22	1278 4241	Pacific Avenue	3130	Twenty-Fourth St.	Verano Lane Twentieth Street	19	615 884	11685 35360	70 72	70 72	12/7/2016 2/8/2016	TIER 1		U	RES	S3 S1	AC AC	Chip Seal 1/4 Inch	10/1/2009	S. NIPOMO CAYUCOS
3	21/22	2047	Peters Place	3110	Charles Lane	End	36	152	5472	72	72	7/26/2016	TIER 1	998	U	RES	S2	AC	SURFACE TREATMENT	8/31/2014	SLO
3	21/22	2120	Plancha Way	4110	Acero Place	East End	33	1592	52536	71	71	6/27/2016	TIER 1	459	R	RES	S2	AC	SURPACE TREATMENT	831/2014	
3	21/22	2001	Price Canyon Road	4110	PB City Limits	1 mile N/O PB City Limits	41	5280	216480	71	71	1/8/2016	TIER 1	6000	R	COL	S2 S2	AC	DESCRIPTION STRUCTURE U.S.		EAST A.G.
3	21/22	2004	Printz Road	4110		East End, Hwy 227	24	5334			20.00	0.0000000000000000000000000000000000000		6000		-	12000	at the	RECONSTRUCT STRUCTURE (AC)	6/8/2007	SLO
3	21/22	3209	San Bernardo Creek Road	3120	Windemere Ln.				128016	71	71	6/24/2016	TIER 1		R	RES	S2	AC	Chip Seal 1/4 Inch	9/5/2003	AG
	_			_	1 mile N/O Hwy 1	2 miles' N/O Hwy 1	22	5280	116160	72	72	10/8/2016	TIER 1		R	RES	S1	AC	Chip Seal 5/16 Inch	8/15/2011	CAYUCOS
3	21/22	5267	San Simeon Creek Road	3110	Hwy. 1	Van Gordon Creek Rd.	28	1643	46004	70	70	6/28/2016	TIER 1			RES	S5	AC	Chip Seal 5/16 Inch	7/18/2013	CAMBRIA
3	21/22	5267	San Simeon Creek Road	3150	1 Mile W/O Red Mountain Rd.	2 Miles W/O Red Mountain Rd.	20	5280	105600	74	74	6/28/2016	TIER 1			RES	S5	AC	Chip Seal 5/16 Inch	7/18/2013	CAMBRIA
3	21/22	5267	San Simeon Creek Road	3180	6.353 - Begin AC	End of AC	15	3234	48510	74	74	6/28/2016	TIER 1			RES	S5	AC	Chip Seal 5/16 Inch	7/18/2013	CAMBRIA
3	21/22	4250	Seventeenth Street-Cayucos	3110	Pacific Ave.	Cass Ave.	24	521	12504	72	72	2/8/2016	TIER 1	2846	U	RES	S1	AC	Chip Seal 1/4 Inch	10/1/2009	CAYUCOS
3	21/22	1504	Silva Place	4110	Country Hill Rd.	Kirby Way	30	773	23190	69	69	8/7/2016	TIER 1		U	RES	S3	AC			NIPOMO
3	21/22	3125	South Bay Blvd	3150	Turri Road	Morro Bay CL	39	4721	184119	74	74	11/8/2016	TIER 1	14000	R	ART	S5	AC			LOS OSOS
3	21/22	2022	Stagecoach Road	4120	Paloma Place	El Sueno Way	33	753	24849	70	70	7/18/2016	TIER 1	1172	R	RES	S2	AC	Cape Seal	8/10/2003	EAST A.G.
3	21/22	1140	Valley Road	4110	Highway 1	A.G. City Limit (by bridge)	33	2058	67914	72	72	6/23/2016	TIER 1	6000	R	ART	S4	AC/AC	Overlay 1 Inch	5/2/2000	AG
3	21/22	1325	Via Maxwell	4110	Eucalyptus Rd.	N. End	29	370	10730	73	73	5/7/2016	TIER 1		U	RES	S3	AC			NIPOMO
3	21/22	1286	Via Mira Valle	4110	West End	East End	30	947	28410	71	71	5/7/2016	TIER 1		U	RES	S3	AC	4.00		NIPOMO
3	21/22	2055	White Oak Lane	3110	Country Club Dr.	Countryside Lane	38	313	11894	73	73	7/26/2016	TIER 1		U	RES	S2	AC	SURFACE TREATMENT	8/31/2014	SLO
3	21/22	5077	Wilcombe Road	3120	Ardath Drive	Pineridge Drive	20	2057	41140	70	70	6/22/2016	TIER 1		U	RES	S5	AC	Micro Surfacing	11/10/2013	CAMBRIA
3	21/22	1073	Willow Road	4120	Via Concha	Black Lake Canyon Dr.	34	4597	156298	88	88	7/1/2016	TIER 1		R	COL	S3	AC		100000000000000000000000000000000000000	MESA
3	21/22	1073	Willow Road	4130	Black Canyon Rd	Pomeroy Rd	37	3331	123247	84	84	7/1/2016	TIER 1		U	COL	S3	AC			MESA
3	21/22	1073	Willow Road	4140	Pomeroy Rd.	Hetrick Ave.	24.5	3435	84157.5	84	84	7/1/2016	TIER 1		U	ART	S3	AC			MESA
3	21/22	1073	Willow Road	4150	Hetrick Ave.	Center of Hwy. 101	42	4443	186606	84	84	7/1/2016	TIER 1		R	ART	S3	AC			MESA
3	21/22	1073	Willow Road	4160	Center of Hwy 101	Thompson Rd.	42	2648	111216	84	84	7/1/2016	TIER 1		R	ART	S3	AC			MESA
3	21/22	5102	WILTON DR	3110	Burton Dr.	Newton Rd.	21	2910	61110	73	73	6/30/2016	TIER 1	681	U	RES	S5	147000	Micro Curfoeina	11/10/2010	
61.16	MILES	0.02	WILLIAM	1 5110	J	1	21	2010	01710	13	13	0/30/2010	I uek I	001	U	KES	33	AC	Micro Surfacing	11/10/2013	CAMBRIA

SXISTING PROPOSED