FINAL

BIOLOGICAL RESOURCES ASSESSMENT

FOR

THE COTTAGES AT POINT SAN LUIS PROJECT
SAN LUIS OBISPO COUNTY, CALIFORNIA

APNS: 076-174-009, 076-171-026, 076-174-007, AND 076-174-008

MASTER DEVELOPMENT PLAN AMENDMENT PERMIT APPLICATION



Prepared for: SCM Avila Beach Partners, LLC

115 W. Canon Perdido Street Santa Barbara, California 93101

Prepared by: LSA Associates, Inc.

285 South Street, Suite P

San Luis Obispo, California 93401

LSA

March 2018

Reporting Biologist: Bo Gould, Biologist LSA Associates, Inc. (805) 782-0745

As a County-approved biologist, I hereby certify that this Biological Resources Assessment was prepared according to the Guidelines established by the County of San Luis Obispo Department of Planning and Building and that the statements furnished in the assessment and associated maps are true and correct to the best of my knowledge and belief. I further certify that I was present during one or more of the site surveys associated with this report.

Bo-2-	March 7. 2018	
Signature	Date	

EXECUTIVE SUMMARY/SYNOPSIS

LSA Associates, Inc. (LSA) prepared this biological resources assessment (BRA) as part of the Master Development Plan (MDP) Amendment Application process regarding the proposed development of The Cottages at Avila Project (proposed project). The project area includes an approximately 22-acre undeveloped parcel between Ana Bay Drive and Wild Cherry Canyon Road, near the Community of Avila Beach on the southern coast of San Luis Obispo County, California.

Within the approximately 22-acre project parcel, the approximate development envelope is 6.78 acres and includes the main lodge and associated amenities (e.g., pool and restaurant), cottages, surface and underground parking, and landscaping. The proposed access road improvements encompass another 1.65 acres. This assessment focuses on the biological resources (e.g., habitats, special-status species) occurring within a defined survey area of approximately 35.7 acres, which includes the project parcel and a 100-foot corridor along the existing access road and a dirt road through Wild Cherry Canyon. This survey area was determined adequate to address all potential biological constraints for the proposed project during the planning process. The survey area is mostly undeveloped, with the exception of portions of the San Luis Bay Inn development, Ana Bay Road, the Point San Luis Lighthouse Tour parking area at Wild Cherry Canyon Road, and an existing network of dirt access roads. Much of the survey area is highly disturbed from ongoing livestock grazing, existing roadways, and developments. The survey area is immediately surrounded by commercial, residential, and recreational uses, including the San Luis Bay Inn, the Avila Beach Golf Resort, public beaches, the community of Avila Beach, and Port San Luis. Therefore, the survey area and surrounding areas experience a high level of human disturbance.

LSA biologists conducted a total of five botanical and wildlife surveys between January 28 and July 29, 2015, as well as one wildlife survey on January 29, 2018. A tree inventory and assessment was also conducted in May 2015 and a jurisdictional delineation was conducted in August 2017. The survey efforts included focused botanical surveys, vegetation community mapping, wildlife surveys, and a habitat assessment for California red-legged frog (CRLF; Rana draytonii), a federally listed threatened species and California species of special concern. Four natural vegetation communities and three anthropogenic areas were documented within the survey area. The survey area is flanked by two jurisdictional waterways: the mouth of San Luis Obispo Creek to the east and the creek associated with Wild Cherry Canyon Creek to the west. One potentially state-jurisdictional feature occurs along the southern portion of the project area, but no wetland or riparian habitat is present within the development limits and the United States Army Corps of Engineers (Corps) has confirmed that no waters of the United States occur on the project site. Based on direct observation, no special-status natural communities occur within the survey area. One special-status plant, chaparral ragwort (Senecio aphanactis; California Rare Plant Rank 2B.2), was observed along the southern portion of the survey area. Although no special-status animal species were observed, the survey area has the potential to support dispersing CRLF.

An impact analysis and subsequent mitigation discussion are provided in this report to help reduce the proposed project's potential impact on environmental resources on the project site. Native vegetation and individual coast live oak trees removed or damaged by the development should be replaced at a minimum 1:1 ratio, or other ratio determined during local and county permit application processes. No protocol-level surveys for any species or formal consultation with resource agencies are expected to be needed. However, it is recommended that ground and vegetation disturbance activities occur outside the bird nesting season (i.e., September through January) to avoid potential impacts to nesting birds. Should work occur during the nesting bird season (i.e., February 1 through August 15), a qualified biologist should conduct preconstruction surveys to determine whether active nests are present within the work area. If active nests are located, appropriate buffers should be established until the nest is no longer active to ensure project-related activities do not jeopardize bird reproduction. A qualified biological monitor should be present during initial clearing and grading activities and should conduct a preconstruction survey for special-status plants or animals. Appropriate best management practices (BMPs) should be implemented to prevent sediment and debris from entering waterways. The BMPs, such as a silt fence, would have the added benefit of acting as a barrier fence to minimize CRLF from entering work areas during construction. With implementation of the described mitigation measures, there would be no direct or indirect impacts to special-status biological resources resulting from the proposed project.

TABLE OF CONTENTS

EXE	ECUT.	IVE SU	MMARY	i
1.0	INT	_	CTION	
	1.1	PROJ	ECT DESCRIPTION	1-1
	1.2	EXIST	FING CONDITIONS	1-2
2.0	ME	ΓHODS) 	2-1
	2.1	LITE	RATURE REVIEW	2-2
	2.2	FOCU	JSED BOTANICAL SURVEYS AND VEGETATION MAPPING	2-3
	2.3		LIFE SURVEYS	
	2.4		FORNIA RED-LEGGED FROG HABITAT ASSESSMENT	
	2.5		TREE INVENTORY AND TREE ASSESSMENT	
	2.6		SDICTIONAL DELINEATION	
3.0				
	3.1		ETATION COMMUNITIES	3-1
		3.1.1	Annual Brome Grassland (Bromus Diandrus-Brachypodium	
			distachyon Semi-Natural Herbaceous Stands)	3-5
		3.1.2	California Sagebrush Scrub (Artemisia californica Shrubland	
			Alliance)	
		3.1.3	Coast Live Oak Woodland (Quercus agrifolia Woodland Alliance)	3-6
		3.1.4	Coast Live Oak Riparian Woodland (Quercus agrifolia Woodland	
			Alliance, Quercus agrifolia/Toxicodendron diversilobum Riparian	
			Association)	
		3.1.5	Developed Areas and Roads	
		3.1.6	Ornamental Landscape	
		3.1.7	Bare Ground / Bluff Slope	
	3.2		S	3-8
		3.2.1	149—Lodo Clay Loam, 30 to 50 Percent Slopes, MLRA 15 (15.2	2.0
		222	Acres)	
		3.2.2	160—Los Osos Loam, 15 to 30 Percent Slopes (11.7 Acres)	
		3.2.3	161—Los Osos Loam, 30 to 50 Percent Slopes (1.4 Acres)	
		3.2.4	194—Riverwash (<0.01 acre)	3-9
		3.2.5	210—Still Gravelly Sandy Clay Loam, 2 to 9 Percent Slopes (5.3	2.0
		226	Acres)	
	2.2	3.2.6	223—Xerorthents, Escarpment (2.1 Acres)	
	3.3		IAL-STATUS BIOLOGICAL RESOURCES	
		3.3.1	Special-Status Natural Communities	
		3.3.3	*	
		3.3.4	Special-Status Animals California Red-Legged Frog	
		3.3.5	Critical Habitat	
		3.3.6	Potentially Jurisdictional Features	
	3.4		TAT CONNECTIVITY	
4.0			SSESSMENT AND MITIGATION	
∓. ∪	4.1		ICIENCY OF BIOLOGICAL DATA	
	4.2		CTS	
	4.3		OMMENDED MITIGATION MEASURES	
	1.5	·····	ATTACK TO THE TOTAL TOTAL TOTAL TO CONTROL TO THE TACK	7

5.0	CONCLUSION	5-1
	REFERENCES	
FIC	GURES	
Figu	ure 1: Project Location	1-5
	ure 2: Project Overview Map	
	ure 3: Vegetation Community Map	
	ure 4: Soils Map	
	ure 5: USFWS Wetlands Inventory Map	
TA	BLES	
Tab	le A: LSA Personnel and Field Survey Schedule	2-1
	le B: Vegetation Community Acreages Within the Survey Area	
AP	PENDICES	
A: I	REPRESENTATIVE PHOTOGRAPHS	
B: I	REGIONALLY OCCURRING SPECIAL-STATUS SPECIES AND NATURAL	
(COMMUNITIES	
C: I	FLORAL AND FAUNAL COMPENDIA	

D: CNDDB ONLINE FIELD SURVEY FORM REPORT

F: JURISDICTIONAL DELINEATION REPORT

E: TREE INVENTORY REPORT

1.0 INTRODUCTION

This biological resources assessment (BRA) summarizes the results of a series of surveys conducted by LSA Associates, Inc. (LSA) of the habitat features within and adjacent to the proposed Cottages at Point San Luis Project (proposed project) near Avila Beach, California. This report is intended to provide a comprehensive review of the existing biological resources within and surrounding the survey area, and determine whether the construction and operation of the proposed project could potentially impact special-status biological resources. This assessment will be utilized to assist the applicant (SCM Avila Beach Partners, LLC.) with its Master Development Plan (MDP) Amendment Application to be submitted and approved by San Luis Obispo County (County).

The purpose of this BRA is to report the results of the biological surveys conducted within the survey area, which includes the following:

- Reviewing existing relevant scientific literature and other pertinent information related to the survey area;
- Creating a list of regionally occurring special-status species determined to have the potential to occur within the habitat communities identified within the survey area;
- Characterizing the vegetation communities present within the survey area;
- Evaluating the potential for the occurrence of special-status plant and wildlife species within the survey area;
- Assessing the potential for proposed activities to adversely impact existing biological resources; and
- Recommending mitigation measures to avoid or minimize any potential impacts to biological resources.

1.1 PROJECT DESCRIPTION

The proposed project involves an approximately 22-acre parcel located north of Avila Beach Road, west of the community of Avila. It is located on top of a slightly sloping hill above Avila Beach Road, with access from Ana Bay Road (east) and Wild Cherry Canyon Road (west). Currently, Ana Bay Road intersects with Avila Beach Road and will provide site access near the San Luis Bay Inn via an existing ranch road that will be improved as part of the proposed project. Wild Cherry Canyon Road was included in the survey area for this biological resources assessment, but current site plans do not propose any changes to this area.

The proposed development includes 50 individual cottage-style rental units (460 to 833 square feet each), a main lodge/restaurant (dining area, bar, and kitchen), guest and employee parking (both surface and subsurface lots), and other resort amenities (e.g., a pool and spas, a patio area, lawns, and landscaping). Approximately 8.43 acres of the 22-acre parcel will be permanently developed or improved by the proposed project. This approximate development envelope

includes all proposed structures and landscaping within the western portion of the 22-acre parcel, as well as the primary access road improvements and landscaping that will approach the lodge and cottages from Ana Bay Road to the east. A 230-foot bridge is proposed to be constructed in the central portion of the site over an erosion gully on the hillside along the access road.

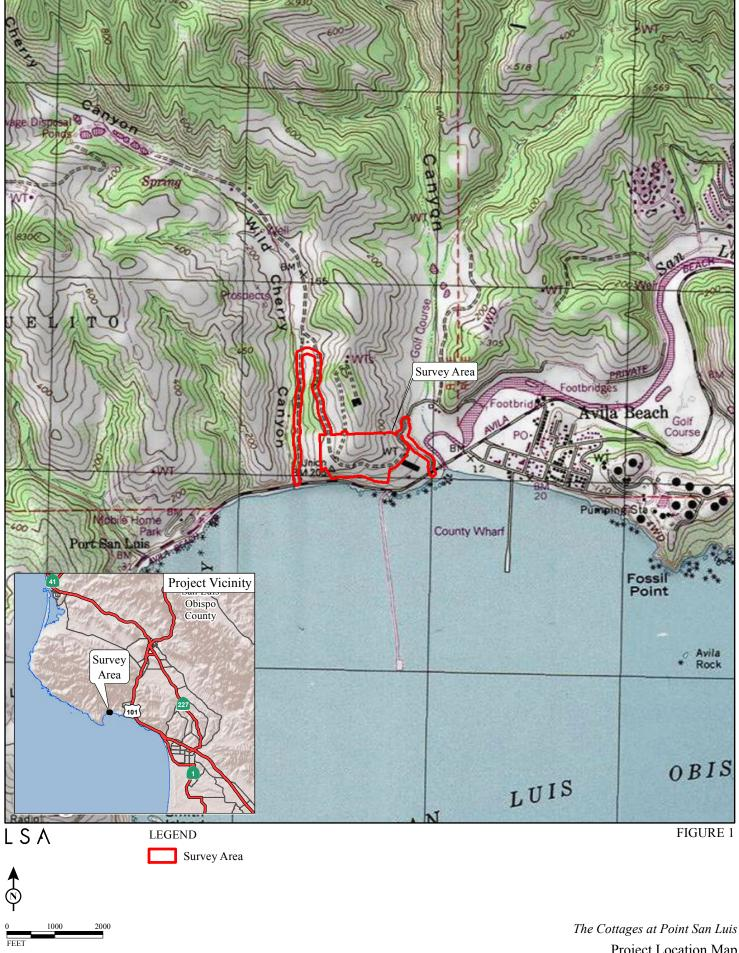
1.2 EXISTING CONDITIONS

The project area is situated on privately owned, unincorporated County land in the Irish Hills area near the coastal community of Avila Beach. Specifically, the project area is located on the San Miguelito Land Grant in the southeast quarter of the United States Geological Survey (USGS) *Pismo Beach, California*, 7.5-minute topographic quadrangle map (refer to Figure 1). Due to its proximity to the coast, this area receives regular coastal fog and experiences a strong maritime influence. The project site and surrounding areas support several plant communities, all of which are subject to a longstanding livestock (cattle and horse) ranching operation.

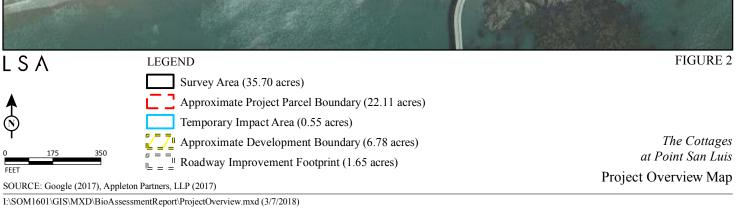
The "project area" discussed in this report refers to all areas within the 22-acre property where temporary and permanent ground disturbance will occur, including an approximately 6.78-acre "development boundary" in which the cottages and lodge will be located, a 1.65-acre "roadway improvement footprint," and a 0.55-acre "temporary impact area" (refer to Figure 2). The "project area" does not include additional areas that were surveyed outside of the 22-acre property. The project area is situated on a moderately steep, southwest-facing hillside between Wild Cherry Canyon and the bluffs above the mouth of San Luis Obispo Creek. The project area is a parcel of undeveloped open space along the coastal bluffs overlooking the Pacific Ocean. The area is inland and uphill from (north of) the ocean and Avila Beach Drive, and south of the existing Marre residence. Ana Bay Drive forms the eastern boundary and will be the primary access road to the development; this road currently provides access to the adjacent San Luis Bay Inn and the Avila Beach Golf Resort. Unpaved Wild Cherry Canyon Road forms the western boundary and currently provides access to local utility operations, rural residences, and a parking area for recreation and tourism. Wild Cherry Canyon Road was initially studied as a secondary access route; however, this route is no longer part of the proposed project and current site plans do not include any improvements in this area. Elevations within the project area range from 190 to 350 feet above mean sea level (amsl). Soils within the project area are composed of Los Osos loam, 15 to 30 percent slopes; Lodo clay loam, 30 to 50 percent slopes, Major Land Resource Area (MLRA) 15; and Xerorthents, escarpment.

For the purposes of this proposed project, the "survey area" covers an approximately 35.7-acre area. This area was defined by the approximately 22-acre project area and a 100-foot corridor (50 feet on either side of the centerline) along the existing access roads (Ana Bay Drive, Wild Cherry Canyon Road, and the network of existing dirt roads). This survey area was determined adequate to address all potential biological constraints for the proposed project during the planning process. San Luis Obispo Creek was determined to be outside the survey area because it is farther than 50 feet from the centerline of Ana Bay Drive. Similarly, the ephemeral creek associated with Wild Cherry Canyon will not be affected by the proposed project (this area was initially surveyed in the event that secondary, emergency access would be provided through Wild Cherry Canyon, but this route is not included in the current design). Elevations within the survey area range from approximately 30 to 350 feet amsl. Soils within the survey include: Lodo clay loam, 30 to 50 percent slopes, MLRA 15; and Los Osos loam, 15 to 30 percent slopes, with smaller portions of

Los Osos loam, 30 to 50 percent slopes; Riverwash; Still gravelly sandy clay loam, 2 to 9 percent slopes; and Xerorthents, escarpment.







2.0 METHODS

The biological resources assessment conducted within the survey area included focused botanical surveys, vegetation community mapping, wildlife inventory surveys, and a habitat assessment for CRLF (*Rana draytonii*), a federally listed threatened species and California species of special concern. Details regarding the methodology employed for each of the survey efforts are summarized below. A total of five wildlife and botanical surveys were conducted between January 28 and July 29, 2015, and one wildlife survey was conducted on January 29, 2018. A tree inventory was conducted in May 2015 and a jurisdictional delineation was conducted in August 2017. Refer to Table A below for all survey dates, times, surveyors, and weather conditions. All plant and wildlife species encountered during survey efforts were noted to the lowest possible taxonomic level, which is required for accurate identification and reporting. Refer to Appendix A for representative photographs taken during the surveys of the project area and notable features.

Table A: LSA Personnel and Field Survey Schedule

LSA Personnel	Date and Time	Weather Conditions	Survey Focus
Matthew Willis	January 28, 2015	55 to 65°F, 0 to 10 mph	Botanical survey
	0900 to 1600 hours	wind, overcast skies	
Matthew Willis	April 23, 2015	55 to 60°F, 2 to 10 mph	Botanical survey
Tim Milliken	1430 to 1900 hours	wind, overcast to mostly	
		clear skies	
Matthew Willis	April 24, 2015	65 to 70°F, 2 to 15 mph	Botanical survey
Tim Milliken	0930 to 1300 hours	wind, overcast to mostly	
		clear skies	
Matthew Willis	May 11, 2015	60 to 65°F, 2 to 8 mph	Wildlife survey, botanical
Eric Lichtwardt	1000 to 1700 hours	wind, overcast to clear	check, and California red-
		skies	legged frog habitat
			assessment
Tim Milliken	May 25, 2015	55 to 60°F, 0 to 5 mph	Oak Tree Inventory and Tree
	0930 to 1430 hours	wind, partly cloudy	Assessment
Matthew Willis	July 29, 2015	70 to 75°F, 2 to 5 mph	Botanical check for late-
	0900 to 1200 hours	wind, clear skies	blooming plants
Matthew Willis	August 3, 2017	65 to 75°F, 0 to 5 mph	Jurisdictional delineation
Lauren Brown	0900 to 1400 hours	wind, foggy to clear skies	
Bo Gould	January 29, 2018	60 to 70°F, 0 to 5 mph	Wildlife survey and
	0930 to 1330 hours	wind, clear skies	jurisdictional delineation
			verification

°F = degrees Fahrenheit mph = miles per hour

2.1 LITERATURE REVIEW

A desktop analysis, including review of resource databases and existing literature, was conducted prior to commencing fieldwork to determine which regionally occurring special-status species may have the potential to occur within the survey area. These species served as the target species for the survey efforts, and surveys were planned accordingly. A list of species identified during the literature review is included in Appendix B.

In summary, LSA reviewed the following resources:

- Aerial imagery of the survey area
- The USGS Pismo Beach, California 7.5-minute topographic quad
- The California Department of Fish and Wildlife's (CDFW) California Natural Diversity Database (CNDDB) for a list of State and federally protected special-status biological resources within the *Pismo Beach* quad and the surrounding six quads (proximity to the Pacific Ocean precludes additional quads), including *Port San Luis, Morro Bay South, San Luis Obispo, Lopez Mtn., Arroyo Grande NE*, and *Oceano* (CDFW 2015). This search was repeated in March 2018 to verify the latest occurrence records.
- A CNDDB map of State and federally listed special-status species that have been documented within a 10-mile radius of the survey area (CDFW 2015). This search was repeated in March 2018 to verify the latest occurrence records.
- The California Native Plant Society (CNPS) online inventory list of special-status plant species occurring within the *Pismo Beach* and surrounding quads (CNPS 2015). This search was repeated in March 2018 to verify the latest occurrence records.
- The United States Fish and Wildlife Service (USFWS) Critical Habitat Mapper (USFWS 2015) to determine whether critical habitat has been designated within or in the vicinity of the survey area. This search was repeated in March 2018 to verify the current extent of designated critical habitat.
- The Online Soil Survey of San Luis Obispo County, California Avila Beach area (Natural Resources Conservation Service [NRCS] 2015)
- Botanical specimens and records at the Robert F. Hoover Herbarium at California Polytechnic State University, San Luis Obispo

A seven-quad search area results in a large and variable geographic and topographic search area containing several biological hotspots such as the Morro Bay Estuary, the Santa Lucia Mountains, and Oso Flaco Lake, with habitat types not found within or around the survey area. Therefore, the focus of the database query and the subsequent surveys was reduced to a 10-mile radius around the survey area. This was deemed a sufficient search area to identify special-status species potentially occurring in the vicinity of the survey area for inclusion in the study, since the larger seven-quad search radius elicits a number of plants and animals known from higher elevations in the Santa Lucia Mountains, the marshes of the Morro Bay Estuary, and dune complexes associated with Morro Bay to the northwest and Oceano to the southeast.

For the purpose of this report, special-status species are those plants and animals listed, proposed for listing, or candidate for listing as threatened or endangered under the Federal Endangered Species Act (FESA); those listed or proposed for listing as rare, threatened, or endangered by the California Endangered Species Act (CESA); animals designated as State Species of Special Concern (SSC) or State fully protected (FP); and plants with California Rare Plant Ranks (CRPRs) of 1, 2, 3, or 4 as designated by CDFW and CNPS.

2.2 FOCUSED BOTANICAL SURVEYS AND VEGETATION MAPPING

The list of regionally occurring special-status species (Appendix B) was used to determine which botanical species' habitat requirements were similar to those expected within the survey area, and the blooming periods for these "target species" determined the timing of the botanical surveys.

Three botanical surveys were conducted within the survey area on January 28 and April 23–24, 2015. Botanical resources were also surveyed for concurrent with the wildlife survey conducted on May 11, 2015, and a botanical check for late-blooming species within the survey area was conducted on July 29, 2015. The surveys were conducted to coincide with the blooming periods (the ideal survey time when plants are most identifiable) of the target plant species. These blooming periods also applied to other special-status (and non-special-status) plant species that may occur in the region.

The entire survey area was inspected, with a focus on the approximate development envelope and access roads. The biologist(s) conducting the botanical surveys walked meandering transects to achieve even and adequate coverage. The surveys were floristic in nature and consistent with protocols provided by the CNPS (CNPS 2001), CDFW (CDFG 2009), and USFWS (USFWS 1996). All plant species observed during the surveys are documented in Appendix C, Floral and Faunal Compendia. During the surveys, the vegetation communities in the survey area were classified, mapped on aerial photographs, and further evaluated for the occurrence of and overall potential to support special-status plant and wildlife species. Vegetation community characterization was based on the classification systems presented in *A Manual of California Vegetation* (MCV) (Sawyer et al. 2009). Plant species identification, nomenclature, and taxonomy followed *The Jepson Manual: Vascular Plants of California* (Baldwin et al. 2012).

Several species that could not be identified in the field were taken to the Hoover Herbarium. Botanical experts David Keil, Ph.D, and Jenn Yost, Ph.D, provided definitive identification for several species, including the one special-status plant observed within the survey area, chaparral ragwort (*Senecio aphanactis*; CRPR 2B.2). Appendix D contains the CNDDB Online Field Survey Form Report that was submitted to the CDFW for this population. Dr. Keil and Dr. Yost also provided additional local knowledge regarding other regional special-status plant species and their likelihood to occur within the survey area.

The habitat requirements for each regionally occurring special-status plant species described in Appendix B were compared to the type and quality of habitats observed within the survey area during the field surveys to determine whether each special-status plant species is expected to occur within the survey area. This analysis was based on LSA's field observations, review of resource agency materials and pertinent scientific literature, LSA staff members' knowledge of the area, and other local information. Several species were eliminated from consideration due to a lack of suitable habitat within the survey area, elevation, range, lack of soils/substrate, and/or

distribution. Special-status plant species determined to have the potential to occur within the survey area are discussed later in this report; special-status plant species that were not determined to have the potential to occur within the survey area are not discussed further in this report.

2.3 WILDLIFE SURVEYS

Focused wildlife surveys were conducted within the survey area on May 11, 2015 and January 29, 2018. Additionally, all incidental sightings, tracks, scat, or other sign of wildlife within and adjacent to the survey area were noted during all survey efforts. Binoculars (8 x 42 power) were used to aid in the identification of wildlife species. Wildlife identification, nomenclature, and taxonomy followed standard reference texts, including Crother (2012) and online updates for amphibians and reptiles, the American Ornithologists' Union (AOU) Checklist of North American Birds (AOU 1998) and supplements for birds, and Baker et al. (2014) and Reid (2006) for mammals. A complete list of all wildlife species detected within the survey area is found in Appendix C.

The habitat requirements for each regionally occurring special-status animal species listed in Appendix B were compared to the type and quality of habitats observed within the survey area during the field surveys to determine whether each special-status animal species is expected to occur within the survey area. Definitive surveys for the presence or absence of the special-status animal species that may be present were not conducted as they generally require specific survey protocols with extensive field survey time and can only be conducted at certain times of the year. Instead, this analysis was based on LSA's field observations, review of resource agency materials and pertinent scientific literature, LSA staff members' knowledge of the area and previous LSA biological investigations conducted in the Avila Beach area, and other local information. Several species were eliminated from consideration due to a lack of suitable habitat within the survey area, elevation, range, lack of soils/substrate, and/or distribution. Special-status animal species determined to have the potential to occur within the survey area are discussed later in this report; special-status animal species that were not determined to have the potential to occur within the survey area are not discussed further in this report.

2.4 CALIFORNIA RED-LEGGED FROG HABITAT ASSESSMENT

LSA conducted a focused habitat assessment for CRLF within the survey area. This was not a USFWS protocol-level survey, but rather an assessment of the habitats within and around the survey area to determine the potential for CRLF to occur and whether further study is needed.

Prior to initiating a field survey, a desktop analysis was completed utilizing CNDDB to identify known CRLF occurrences within a 2-mile radius of the survey area. Research of the scientific literature and regional documents was also conducted to gather information regarding CRLF occurrences in the vicinity of the survey area.

Following background research, a daytime field survey was performed concurrent with the wildlife survey on May 11, 2015, to identify suitable habitat within the survey area. The survey was timed appropriately to occur during the breeding season and under appropriate weather conditions to maximize the potential for observing CRLF. The accessible aquatic habitat and immediately surrounding riparian habitat areas within the survey area were assessed. The survey focused on the areas around the ephemeral creek associated with Wild Cherry Canyon. Aquatic

habitat associated with San Luis Obispo Creek was not surveyed as it is outside the survey area, no impacts are anticipated to occur to that waterway, and LSA did not have access to the property.

Two biologists listened for CRLF vocalizations before initiating pedestrian surveys. The length of the ephemeral creek associated with Wild Cherry Canyon was then walked and searched for adult CRLF as well as larvae, metamorphs, and egg masses. Daytime visual-encounter survey techniques were employed, such as scanning (with and without using binoculars) the open water of the creek and along its banks, and investigating habitat features (e.g., overhanging banks and vegetation) that may provide refugia for CRLF. Other non-aquatic, more upland portions of the survey area were assessed for their potential to provide temporary refugia for dispersing CRLF.

2.5 OAK TREE INVENTORY AND TREE ASSESSMENT

LSA certified arborist, Timothy Milliken (International Society of Arboriculture Certification #WE5539A), conducted a tree inventory survey on May 25, 2015. Trees were mapped and assessed in the field. Trees within the access road portion of the study area (access road) were individually assessed regarding species, trunk diameter at breast height (in inches as measured 4.5 feet above natural grade), and condition. If an individual tree had multiple trunks, the diameters of all the trunks were totaled. The health and structural condition of each tree was assessed. Please refer to Appendix E for the full Tree Inventory Plan.

2.6 JURISDICTIONAL DELINEATION

LSA Senior Biologists Matthew Willis and Lauren Brown conducted a jurisdictional delineation of site drainage features on August 3, 2017. The delineation studied the area of hillside erosion along the main access road and the series of roadside drainage ditches. The entire study area was surveyed on foot for potential wetland and non-wetland jurisdictional waters as well as streambed and adjacent riparian resources. Areas supporting species of plant life potentially indicative of wetlands were searched for and general site characteristics were noted. Areas exhibiting a bed and bank, and/or an Ordinary High Water Mark were evaluated according to routine streambed and wetland delineation procedures. LSA Biologist Bo Gould met with United States Army Corps of Engineers (Corps) Los Angeles District North Coast Branch Project Manager Gerardo Hidalgo on January 29, 2018 to verify the results of the jurisdictional delineation. Please refer to Appendix F for the full Jurisdictional Delineation Report and Corps Approved Jurisdictional Determination.

3.0 RESULTS

This section summarizes the results of the surveys and provides further analysis of the data collected in the field. Discussions regarding the existing survey area conditions, soils, vegetation communities identified on site, observed and potentially occurring special-status biological resources, and habitat connectivity are presented below.

The survey area consists of a mixture of exposed rolling hills, flats, wooded canyons, and coastal bluffs situated on a hillside between Wild Cherry Canyon and the bluffs above the mouth of San Luis Obispo Creek. This area is located immediately west of the existing San Luis Bay Inn and east of the multi-use operations along Wild Cherry Canyon Road. The survey area is behind closed gates to limit public access and contain the long-running livestock ranching operation that occurs throughout the survey area. There are existing paved and unpaved roads and some barbedwire fencing along the southern perimeter. Much of the survey area is highly disturbed from ongoing livestock grazing, existing roadways, and developments. While undeveloped, the development envelope is heavily grazed and primarily composed of weedy vegetation. Besides the ephemeral creek associated with Wild Cherry Canyon, there are no special habitat features (e.g., waterfalls, rock outcrops, caves) within the survey area.

3.1 VEGETATION COMMUNITIES

Four distinct natural vegetation communities and three anthropogenic areas were documented within the survey area (Figure 3). The identification and characterizations of these vegetation communities generally follow the plant community descriptions in the MCV (2009). Natural vegetation communities identified include: Annual Brome Grassland, California Sagebrush Scrub, Coast Live Oak Woodland, and Coast Live Oak Riparian Woodland. Anthropogenic areas are those areas that have been converted from their natural habitat to one that is subject to consistent human maintenance and disturbance; these areas included developed areas and roads, ornamental landscape, and bare ground. The acreages for each vegetation community and anthropogenic area are shown in Table B, below. Representative photographs of the vegetation communities are presented in Appendix A.

Table B: Vegetation Community Acreages Within the Survey Area

Vegetation Community	Acreage
Annual Brome Grassland	14.84
California Sagebrush Scrub	8.60
Coast Live Oak Woodland	4.88
Coast Live Oak Riparian Woodland	1.28
Developed Areas and Roads	4.25
Ornamental Landscape	0.70
Bare Ground / Bluff Slope	1.15
Total	35.70



A total of 18 non-vascular plant species (lichens) and 147 vascular plant species were identified within the survey area during appropriately timed surveys. Vascular plants observed consisted of 69 (47 percent) native taxa, accounting for approximately 25 percent cover of the survey area, and 78 (53 percent) nonnative taxa, accounting for approximately 75 percent cover of the survey area. The percentage of nonnative taxa and cover is more than that of native taxa, reflecting a high level of disturbance within the survey area. Appendix C lists all plant species observed during the course of botanical surveys.

Six sensitive vegetation communities were identified by CNDDB as occurring within 10 miles of the survey area; however, none of these communities occur within the survey area.

3.1.1 Annual Brome Grassland (*Bromus Diandrus-Brachypodium distachyon* Semi-Natural Herbaceous Stands)

Grassland habitat comprised the majority of the survey area as well as the approximate development envelope. The plant composition found in the grassland habitat within the survey area best corresponds to the annual brome grassland described in the MCV (2009). Annual brome grasslands are often found in rangelands, waste areas, and openings of oak woodlands and coastal scrub. The annual brome grassland observed in the survey area was a mixture of nonnative weeds and grasses dominated by red-stemmed filaree (*Erodium cicutarium*), purple false brome (*Brachypodium distachyon*), wild oats (*Avena barbata*), and other bromes (*Bromus* spp.). Interspersed with the nonnative grasses and weeds were patches of onionweed (*Asphodelus fistulosus*) along with native plants such as red maids (*Calandrinia ciliata*) and doveweed (*Croton setigerus*). Some sparse patches of purple needlegrass (*Stipa pulchra*) were also present but not in high enough quantities to warrant membership of Valley needlegrass grassland (a special-status natural vegetation community). The dominance of nonnative weedy species such as red-stemmed filaree is indicative of the adverse effects to the native plant composition due to the long-term management of the area for livestock ranching.

Large tracts of grassland habitat provide foraging and/or breeding habitat and movement corridors for many wildlife species. The extensive rangeland within and surrounding the survey area provides suitable habitat for numerous invertebrate species (such as insects), many of which provide a food source for animals such as lizards, birds, and small mammals, which in turn serve as a prey base for larger predator animals, including snakes, raptors, and coyotes. Small mammals such as Botta's pocket gopher (*Thomomys bottae*) and California ground squirrel (*Spermophilus beecheyi*) were observed within the grassland habitats in the survey area. Due to the relatively small size and extensive weed coverage of the annual brome grassland within the survey area, it is not expected to provide high-quality foraging or nesting habitat for common or special-status wildlife species known to occur in the region. Most of the development envelope is composed of annual brome grassland. Therefore, impacts to annual brome grassland will occur in all but the southeastern portion of the development envelope. The vegetation described above within the approximate development envelope will be removed.

3.1.2 California Sagebrush Scrub (Artemisia californica Shrubland Alliance)

After grassland habitat, coastal scrub habitat comprised the next-highest acreage within the survey area; however, most of the coastal scrub habitat occurs outside the approximate development envelope. The plant composition found in the coastal scrub habitat within the survey

area best corresponds to the California sagebrush scrub described in the MCV (2009). California sagebrush scrub is often associated with rarely flooded coastal slopes with shallow soils. The California sagebrush scrub observed in the survey area is dominated by California sagebrush (*Artemisia californica*), coastal goldenbush (*Isocoma menziesii* var. *vernonioides*), and coyote brush (*Baccharis pilularis*). Also included in this shrub community are occurrences of seacliff wild buckwheat (*Eriogonum parvifolium*), deerweed (*Acmispon glaber*), and bush monkey flower (*Mimulus aurantiacus* var. *aurantiacus*). This type of low-diversity coastal scrub is typical of early seral stages transitioning from the past disturbances that occurred within the area to a shrub-dominated plant community. The herb layer observed in the California sagebrush scrub community generally consists of scattered occurrences of exotic herbs such as onionweed and shortpod mustard (*Hirschfeldia incana*), and nonnative grasses such as various bromes and fescues (*Festuca* spp.). These species grow in the interstitial spaces between the shrubs and along the transitional areas into the annual brome grassland described above.

One special-status plant, chaparral ragwort (CRPR 2B.2), was observed along the southern portion of the survey area. The population that was discovered contained approximately 30–40 individuals. Although chaparral ragwort was not found within the development envelope, similar habitat and growing conditions occur in the California sagebrush scrub within the development envelope. Appendix D contains the CNDDB Online Field Survey Form Report that was submitted to the CDFW for this population.

An erosion feature (described in Section 3.3.5, Potentially Jurisdictional Features) occurs along the southern portion of the survey area within the California sagebrush scrub community. The vegetation within and around the erosion feature functions as California sagebrush scrub.

Native, intact California sagebrush scrub communities provide cover and nesting habitat for a variety of animals, such as lizards, snakes, songbirds, and small mammals. The field surveys indicate the presence of these types of animals as well as larger species such as mule deer (*Odocoileus hemionus*). However, due to the relatively small patch size of the California sagebrush scrub within the development limits, it is not expected to provide high-quality foraging or nesting habitat for common or special-status wildlife species known to occur in the region. Ongoing livestock grazing operations were also observed in these areas during multiple surveys. While most of the California sagebrush scrub habitat occurs outside the development envelope, potential impacts to California sagebrush scrub will primarily occur in the southeastern to eastern portion of the development envelope. The vegetation described above within the development envelope will be removed.

3.1.3 Coast Live Oak Woodland (*Quercus agrifolia* Woodland Alliance)

Oak woodland habitat comprised the third-highest acreage within the survey area; however, most of the oak woodland habitat occurs outside the development limits. Coast live oak woodland within the survey area occurs along the eastern boundary (along Ana Bay Drive), along the western boundary (along Wild Cherry Canyon), and in two isolated patches within the central and northern portions of the survey area. The plant composition found in the oak woodland habitat within the survey area best corresponds to the coast live oak woodland described in the MCV (2009). Coast live oak woodland is often associated with deep soils with high organic matter on slopes, flats, canyon bottoms, streambanks, and alluvial terraces. The coast live oak woodland observed in the survey area is dominated exclusively by coast live oak (*Quercus agrifolia* var.

agrifolia). Also included in this woodland community are occurrences of toyon (*Heteromeles arbutifolia*), poison oak (*Toxicodendron diversilobum*), California sagebrush, and bush monkey flower. Leaf litter and other organic debris form the primary ground cover beneath the tree canopy. Where present, scattered patches of exotic herbs such as Italian thistle (*Carduus pycnocephalus*) and nonnative grasses such as various bromes and fescues form the vegetative understory. Several coast live oak trees are very large, indicating their presence within the area for many years.

Coast live oak woodland communities provide cover, foraging, and nesting habitat for a variety of animals, such as lizards, songbirds, raptors, and mammals. The field surveys indicate the presence of these types of animals. Ongoing livestock grazing operations were also observed in these areas during multiple surveys. While most of the coast live oak woodland habitat occurs outside the development envelope, potential impacts to coast live oak woodland will primarily occur along the proposed access road due to fire apparatus clearance and other road improvements. Specifically, coast live oak trees and large toyon shrubs that overhang or encroach upon the existing roads or development envelope will be trimmed or removed.

3.1.4 Coast Live Oak Riparian Woodland (*Quercus agrifolia* Woodland Alliance, *Quercus agrifolia/Toxicodendron diversilobum* Riparian Association)

Riparian oak woodland habitat comprised the remaining acreage of the natural plant communities found within the survey area. However, none of the riparian oak woodland habitat occurs within the development limits; all is found along Wild Cherry Canyon which will not be affected by the proposed project. The vegetation composition found in the riparian oak woodland habitat within the survey area best corresponds to the coast live oak riparian woodland association described in the MCV (2009). Coast live oak riparian woodland is associated with deep soils with high organic matter in canyon bottoms and streambanks. Though similar to the coast live oak woodland community described above, coast live oak riparian woodland is associated with the ephemeral creek associated with Wild Cherry Canyon along the western edge of the survey area. The coast live oak riparian woodland observed in the survey area is dominated by coast live oak, with occurrences of poison oak, arroyo willow (Salix lasiolepis), and nonnative sticky snakeroot (Ageratina adenophora). Leaf litter and other organic debris form the primary ground cover beneath the tree canopy. Where present, scattered patches of exotic herbs, such as Italian thistle, and nonnative grasses, such as various bromes and fescues, form the vegetative understory. Several coast live oak trees are very large, indicating their presence within the area for many years.

Coast live oak riparian woodland functions much the same as coast live oak woodland, providing cover, foraging, and nesting habitat for a variety of animals. The field surveys reflected this, as this community supported high levels of bird activity (although no active nests were observed). None of the surveyed coast live oak riparian woodland habitat occurs inside the proposed development limits, and no riparian habitat will be directly impacted by the proposed project.

3.1.5 Developed Areas and Roads

Ana Bay Drive, Wild Cherry Canyon Road, and the network of existing unpaved access roads, as well as areas associated with the San Luis Bay Inn, were mapped as developed or roads. While these areas do not contain natural plant communities, they are mapped on Figure 3 to show their

location within the survey area. Developed areas are primarily unvegetated and refer to the parking lots and buildings associated with the San Luis Bay Inn. Roads (both paved and unpaved) refer to the primary access route along the eastern portion of the survey area, Ana Bay Drive; the access route along the western portion of the survey area, Wild Cherry Canyon Road; and the network of existing unpaved access roads emanating from the aforementioned roads and traversing the survey area. Because of the highly disturbed nature of this land cover type, it is of little to no value to wildlife.

3.1.6 Ornamental Landscape

Found adjacent to the developed areas along Ana Bay Drive and in two patches within the annual brome grassland community in the north-central portion of the survey area, a mixture of landscaped vegetation and escaped horticultural cultivars was mapped as ornamental landscape. This is not a natural plant community; however, it is mapped on Figure 3 to show its location within the survey area. Landscaped species associated with the San Luis Bay Inn include African daisy (*Osteospermum* sp.), sage (*Salvia* sp.), queen palm (*Syagrus romanzoffiana*), Monterey cypress (*Hesperocyparis macrocarpa*), and Monterey pine (*Pinus radiata*). A patch of glandular cassia (*Senna multiglandulosa*) occurs along an existing dirt access road in the north-central portion of the approximate development envelope. A stand of American century plant (*Agave americana*) occurs along the northern boundary of the survey area; these plants will likely be removed due to road improvements. Because of the highly disturbed nature of this community, it is of little to no value to wildlife, although some tree and large shrubs may support nesting birds during the nesting season and ornamental flowering plants may support pollinators. Impacts to these ornamental plants during construction would be offset by new landscaping throughout the proposed development limits.

3.1.7 Bare Ground / Bluff Slope

Bare ground refers to the unpaved area devoid of vegetation near the intersection of Wild Cherry Canyon Road and Avila Beach Drive. This area is currently used as a parking lot and staging area for Point San Luis Lighthouse recreation and tourism. The steep bluff slopes located near the southeastern survey area are also mostly unvegetated. No impacts to this area are anticipated.

3.2 SOILS

According to the NRCS online soil survey of San Luis Obispo County, six soil units occur within the survey area (NRCS 2015) (Figure 4). These include: Lodo clay loam, 30 to 50 percent slopes, MLRA 15; Los Osos loam, 15 to 30 percent slopes; Los Osos loam, 30 to 50 percent slopes; Riverwash; Still gravelly sandy clay loam, 2 to 9 percent slopes; and Xerorthents, escarpment, and are discussed in greater detail below.

3.2.1 149—Lodo Clay Loam, 30 to 50 Percent Slopes, MLRA 15 (15.2 Acres)

The parent material of this soil type is residuum weathered from sandstone and shale. The drainage class of this soil type is somewhat excessively drained, and it is typically composed of clay loam and unweathered bedrock. Lodo clay loam usually occurs on hillslopes, mountain slopes, and ridges. This soil type occurs in the survey area along a portion of Wild Cherry Canyon Road and also the eastern half of the approximate project parcel boundary.

3.2.2 160—Los Osos Loam, 15 to 30 Percent Slopes (11.7 Acres)

The parent material of this soil type is residuum weathered from sandstone and shale. The drainage class of this soil type is well drained, and it is typically composed of loam, clay, sandy loam, and weathered bedrock. Los Osos loam usually occurs on hills and ridges. This soil type composes the western half of the approximate project parcel boundary and a portion of Wild Cherry Canyon Road just north of the development limits.

3.2.3 161—Los Osos Loam, 30 to 50 Percent Slopes (1.4 Acres)

The parent material of this soil type is residuum weathered from sandstone and shale. The drainage class of this soil type is well drained, and it is typically composed of loam, clay, sandy loam, and weathered bedrock. Los Osos loam usually occurs on hills and ridges. This soil type occurs in the survey area along a portion of Wild Cherry Canyon Road and also along the northeastern section of the project parcel boundary.

3.2.4 194—Riverwash (<0.01 acre)

The drainage class of this soil type is excessively drained, and it is typically composed of sand and stratified course sand to sandy loam. Riverwash usually occurs in channels. This soil type occurs in a very small area along the eastern extent of the survey area.

3.2.5 210—Still Gravelly Sandy Clay Loam, 2 to 9 Percent Slopes (5.3 Acres)

The parent material of this soil type is alluvium derived from sedimentary rock. The drainage class of this soil type is well drained, and it is typically composed of gravelly sandy clay loam and stratified gravelly loam to gravelly clay loam. Still gravelly sandy clay loam usually occurs in alluvial flats and terraces. This soil type occurs along Wild Cherry Canyon Road in the western extent of the survey area.

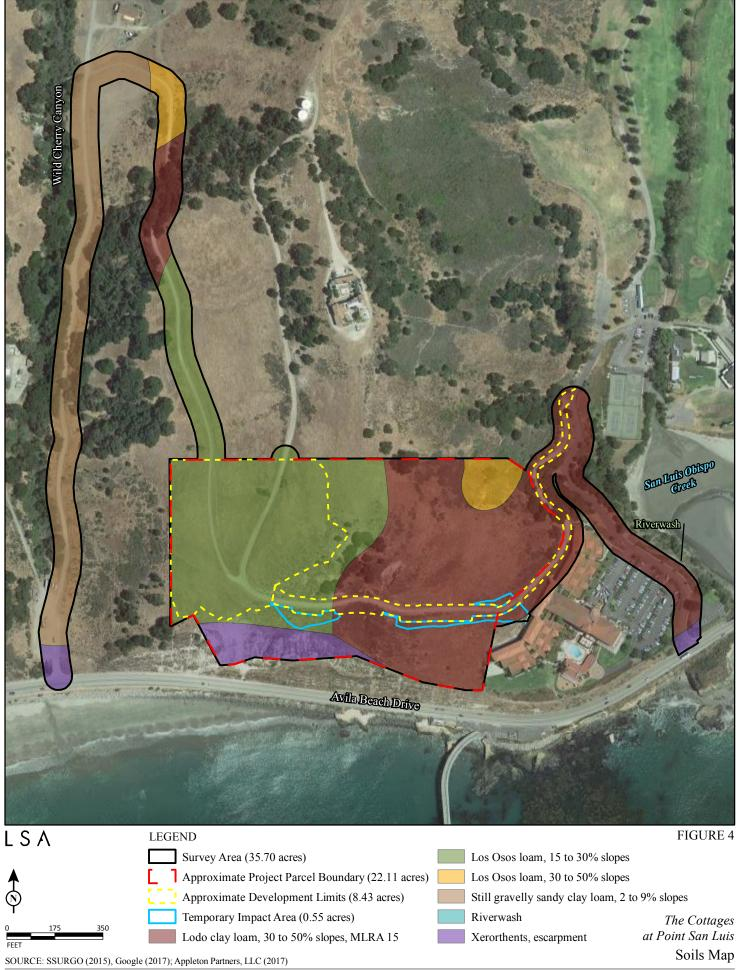
3.2.6 223—Xerorthents, Escarpment (2.1 Acres)

The parent material of this soil type is alluvium derived from mixed sources. This soil contains variable materials and occurs along escarpments. This soil type occurs on the steep coastal bluffs along the southern extent of the survey area, just north of Avila Beach Drive.

3.3 SPECIAL-STATUS BIOLOGICAL RESOURCES

The Avila Beach region supports numerous special-status natural communities, plants, and animals. Appendix B provides a list of species identified during the literature review within a 10-mile search radius of the survey area. As stated in the methodology section above, our background research started with a search of the *Pismo Beach*, *California* and surrounding six USGS topographic quadrangles. This search area was then reduced to a 10-mile search radius of the survey area to identify special-status resources from the area, and to minimize the extraneous data resulting from the larger, standard CNDDB search radius.

One special-status plant, chaparral ragwort, was identified within the survey area; however, it is located outside of the development limits. No other special-status species were observed during the field surveys. Based on LSA's field observations during the botanical surveys, special-status



plants are not expected to occur within the development limits primarily due to the long-term disturbance associated with ongoing livestock ranching. Furthermore, the extensive weed growth and disturbed soils preclude the potential for special-status plants known to occur in grassland habitats from growing within the survey area. Special-status animals are also not expected to occur within the survey area based on the lack of suitable habitat, nor are any expected to be adversely affected by the proposed project.

3.3.1 Special-Status Natural Communities

The CNDDB search identified occurrences of six special-status natural (i.e., plant) communities within the 10-mile search area: central dune scrub, central foredunes, central maritime chaparral, coastal and valley freshwater marsh, serpentine bunchgrass, and valley needlegrass grassland. None of these special-status natural communities were observed within the survey area, and they are not expected to occur there. Some of these natural communities are associated with estuarine or coastal dune habitat, which do not occur within the survey area. Central maritime chaparral, serpentine bunchgrass, and valley needlegrass grassland are found growing in foothill locations similar to this project area. However, the dominant species in the central maritime chaparral habitat are typically manzanita (Arctostaphylos spp.) and chamise (Adenostoma fasciculatum), neither of which were found within the survey area. Purple needlegrass is the main species characterizing serpentine bunchgrass and valley needlegrass. The survey area does not contain serpentine soils, and although purple needlegrass is found within the survey area, it represents less than 1 percent of the cover, therefore not occurring in high enough quantities (at least 10 percent cover) to warrant membership for valley needlegrass grassland. Also, needlegrass must cover a minimum mapping unit of 0.5 acre to meet the special-status natural community definition used by CDFW.

No special-status natural communities were observed on site, and the proposed project will not result in adverse effects to special-status natural communities.

3.3.2 Special-Status Plants

The CNDDB contains records of 54 special-status non-vascular and vascular plant species that are known to occur within a 10-mile radius of the survey area (refer to Appendix B). For the purpose of this report, special-status plants are those listed, proposed for listing, or candidates for listing as rare, threatened, or endangered under FESA or CESA, and plants with CRPR of 1, 2, 3, or 4 as designated by CDFW and CNPS. The majority of the rare plant species that were identified in the database have specialized habitat requirements (e.g., they occur on serpentine rock outcrops and soils, in active and stabilized coastal dunes, brackish/freshwater marsh habitats, maritime chaparral, heavy clay soils, etc.) that do not occur within the survey area. While serpentine outcrops are present in the general area, there are no serpentine rock or soils present within the survey area. Therefore, species identified in the CNDDB as occurring on serpentinebased soils and rock outcrops in the area, such as San Luis mariposa lily (Calochortus obispoensis), Brewer's spineflower (Chorizanthe breweri), Chorro Creek bog thistle (Cirsium fontinale ssp. obispoense), Eastwood's larkspur (Delphinium parryi ssp. eastwoodiae), dudleyas (Dudleya spp.), Jones' layia (Layia jonesii), and most beautiful jewel flower (Streptanthus albidus ssp. peramoenus), are not expected to occur within the survey area due to the lack of suitable substrate. Similarly, special-status plants known to occur in coastal dune systems, such as Surf thistle (Cirsium rhothophilum), beach spectaclepod (Dithyrea maritima), and San Luis

Obispo monardella (*Monardella undulata* ssp. *undulata*), are also not expected to occur within the survey area due to lack of suitable habitat.

The survey area is located at a lower elevation along the coast rather than a more inland geographic setting in the foothills or mountains. Therefore, several species identified in the database search occur at higher elevations in the Santa Lucia Mountains, such as the San Benito fritillary (*Fritillaria viridea*). While elevation alone is not sufficient to rule out a species from a particular study area, this species is only found on serpentine soils and was also not observed during the field surveys. Therefore, it is not expected to occur within the survey area. Additionally, special-status shrubs, such as several species of manzanita and Indian Knob mountainbalm (*Eriodictyon altissimum*), are not expected to occur within the survey area as they are perennial and were not observed during the field surveys.

Nineteen special-status plant species known to occur in grassland, coastal scrub, or oak woodland habitats were identified during the literature review and have the potential to occur within the survey area. These species include, but are not limited to, Hoover's bent grass (*Agrostis hooveri*), San Luis Obispo County morning-glory (*Calystegia subacaulis* ssp. *episcopalis*), San Luis Obispo owl's clover (*Castilleja densiflora* ssp. *obsipoensis*), Pismo clarkia (*Clarkia speciosa* ssp. *immaculata*), umbrella larkspur (*Delphinium umbraculorum*), woodland woollythreads (*Monolopia gracilens*), and black-flowered figwort (*Scrophularia atrata*). Surveys were scheduled as such to overlap with the blooming periods for each of the 19 species. Since the survey area was thoroughly inspected and all plants observed were inventoried (see Appendix C), and because none of these species were observed during appropriately timed surveys, they are not expected to occur within the survey area.

A small population of approximately 30–40 chaparral ragwort individuals was observed within the California sagebrush scrub vegetation community along the southern edge of the survey area, approximately 200 feet from the development envelope. Somewhat similar growing conditions (California sagebrush scrub, but with more open spaces occupied by nonnative grasses and weeds, and slightly different slope aspect) occur within the approximate development limits; however, no chaparral ragwort was observed in those areas. This population was not previously recorded, and the species did not have an occurrence record within 5 miles of the survey area. Per focused botanical survey protocols, a CNDDB survey form for chaparral ragwort was completed and submitted to CDFW (see Appendix D). The March 2018 record search included this population, but no additional recent records of special-status plant species in the project vicinity were identified. No other special-status plant species were observed within the survey area.

Local reference sites for populations of several of the special-status plant species were visited. A reference site containing Jones' layia, dudleyas, Cambria morning-glory, and San Luis Obispo owl's clover was checked immediately following the botanical survey on April 24, 2015. Each of these species was observed at the reference site but not within the survey area. Additional reference sites for Pismo clarkia, San Luis Obispo mariposa-lily, and Congdon's tarplant (*Centromadia parryi* ssp. *congdonii*) were visited on July 29, 2015, where each of these species was observed. The survey area was checked later that day for the presence of these species; none were found.

The 2014–2015 rain season proved to be the fourth consecutive year with below-average rainfall totals and sporadic rain events. Some of the annual vegetation growth patterns within the survey area may have been affected by early and shortened growing seasons and blooming periods (some annual or bulbiferous species may not have emerged at all). Additionally, the long history of livestock ranching within the survey area has created an abundance of weedy species and has altered the native vegetation composition. Therefore, based on site observations coupled with the habitat suitability analysis, special-status plant species, with the exception of chaparral ragwort, are not expected to occur within the survey area. No special-status plant species are anticipated to be adversely affected by the proposed project.

3.3.3 Special-Status Animals

The CNDDB contains records of 22 special-status animal species known to occur within a 10-mile radius of the survey area (refer to Appendix B). One additional bird species, American peregrine falcon (*Falco peregrinus anatum*) was added to Appendix B based on previous personal observations within 1 mile of the survey area. For the purpose of this report, special-status animals are those listed, proposed for listing, or candidates for listing as threatened or endangered under FESA or CESA, and animals designated as SSC or FP. Eleven special-status animal species known to occur in grassland, coastal scrub, or oak woodland habitats were identified during the literature review and have the potential to occur within the survey area. These species include, but are not limited to, CRLF, western pond turtle (*Emys marmorata*), white-tailed kite (*Elanus leucurus*), and American badger (*Taxidea taxus*). The survey area was thoroughly inspected, and all animal species observed were inventoried (refer to Appendix C). None of these species were observed during the surveys, and none are expected to be adversely affected by the proposed project.

Similar to the special-status plant evaluation above, many of these special-status animal species are not expected to occur within the survey area due to the lack of suitable habitat. Species such as western snowy plover (Charadrius alexandrinus nivosus) require coastal dune habitats that are not present within the survey area. All occurrences of Morro shoulderband snail (Helminthoglypta walkeriana) and Morro Bay kangaroo rat (Dipodomys heermanni morroensis) are found in areas with sandy soils in the Los Osos or Morro Strand region, roughly 10 miles northwest of the survey area. No vernal pool complexes occur within the survey area, thus negating the potential for vernal pool fairy shrimp (Branchinecta lynchi) to occur. Bat species such as pallid bat (Antrozous pallidus), Townsend's big-eared bat (Corynorhinus townsendii), and western mastiff bat (Eumops perotis californicus) may forage over and around the survey area, but there is no suitable roosting habitat within the survey area due to the lack of vertical structure (man-made or natural). Similarly, the Monarch butterfly (*Danaus plexippus*) is frequently seen in the region (an individual was observed flying over the survey area during a field survey) but would not be expected to roost or overwinter within the project site due to the lack of suitable habitat structure, such as tall, protected stands (not isolated landscaped individuals) of eucalyptus (Eucalyptus spp.), Monterey pine, or Monterey cypress.

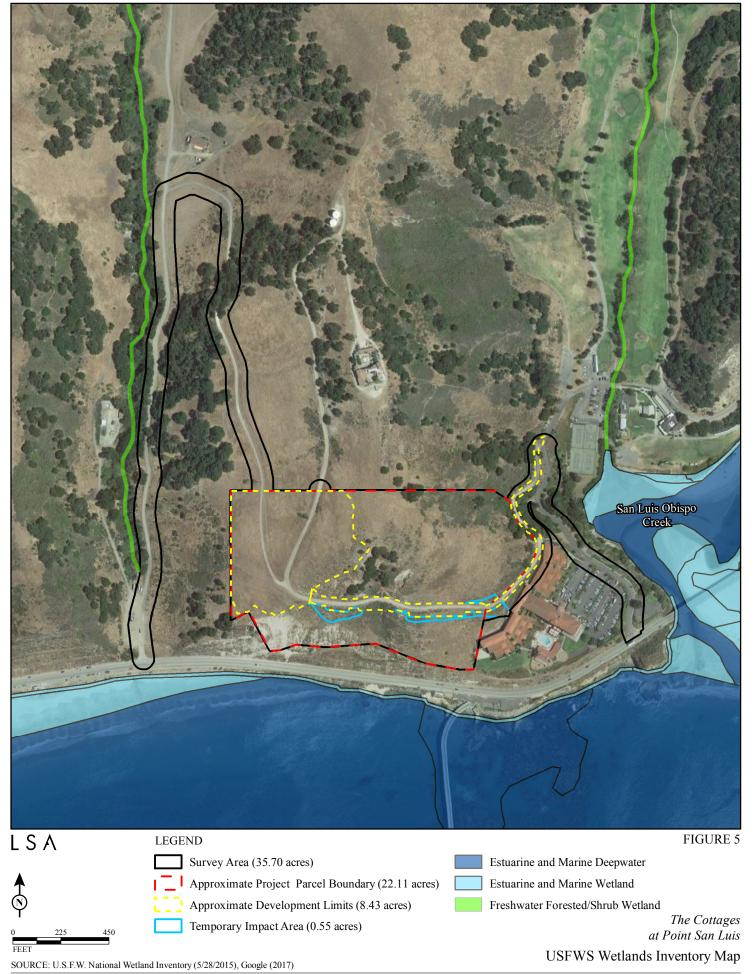
While the project site supports elements of coastal scrub habitat with sandy soil, the soils are too dry and compact to provide preferred conditions for special-status fossorial reptiles such as legless lizards (*Anniella* spp.). Coast horned lizard (*Phrynosoma blainvillii*) is another special-status reptile that occurs in coastal scrub habitat but requires loose, friable soil for burial and an abundant supply of harvester ants (*Pogonomyrmex* sp.), its primary food source. These conditions

were not observed within the survey area; therefore, legless lizards and coast horned lizard are not expected to occur within the survey area.

The survey area is flanked by the bluffs above the mouth of San Luis Obispo Creek to the east and the ephemeral creek associated with Wild Cherry Canyon to the west. San Luis Obispo Creek is considered to be outside the survey area, while portions of the ephemeral creek associated with Wild Cherry Canyon are within the survey area. No aquatic habitat is found elsewhere within the survey area. See Figure 5, the USFWS Wetlands Inventory Map, for an overview of the drainage features within and around the survey area. Suitable habitat to support highly aquatic species such as foothill yellow-legged frog (Rana boylii), CRLF, Coast Range newt (Taricha torosa), and western pond turtle occurs in portions of the ephemeral creek associated with Wild Cherry Canyon. Potentially regulated by the wastewater treatment facility within Wild Cherry Canyon, the drainage was flowing during all field surveys, but prolonged periods of no water flows or pools would lower the expectation that the aforementioned species could occur here. None of these species were observed during the surveys. Tidewater goby (Eucyclogobius newberryi), steelhead (south/central California coast Distinct Population Segment [DPS]; Oncorhynchus mykiss irideus), and CRLF are all known to occur within or adjacent to San Luis Obispo Creek. USFWS-Designated Critical Habitat for tidewater goby and steelhead occurs within San Luis Obispo Creek. Because this area is outside the survey area and proposed project-related activities are not expected to impact this area, it was not assessed, and tidewater goby and steelhead are considered absent from the survey area. The riparian woodland associated with San Luis Obispo Creek and the occurrence record for western yellow-billed cuckoo (Coccyzus americanus occidentalis) is well outside of the survey area, and similar habitat does not occur within the survey area.

The Avila Beach region provides foraging and nesting habitat for diverse populations of birds, some of which are associated with the large expanses of open grasslands and mixed shrub/ woodlands similar to those within the survey area. Special-status bird species identified in the CNDDB or personal observation as occurring in the general area include white-tailed kite, American peregrine falcon, and loggerhead shrike (*Lanius ludovicianus*). Although none of these species were observed within the survey area, they could use the survey area as foraging habitat but would not be expected to nest within the survey area due to the lack of suitable trees, shrubs, cliffs, large rock outcrops, or buildings. Larger raptors are more likely to occur to the north, east, and west of the survey area, such as the backcountry of the Irish Hills and along the San Luis Obispo Creek corridor that supports riparian and oak woodlands comingling with the open grasslands in the adjacent hills. The natural and anthropogenic vegetation communities within the survey area provide nesting habitat for other birds protected under the Migratory Bird Treaty Act and the California Fish and Game Code.

The Avila Beach region provides foraging and nesting habitat for diverse populations of birds, some of which are associated with the large expanses of open grasslands and mixed shrub/ woodlands similar to those within the survey area. Special-status bird species identified in the CNDDB or personal observation as occurring in the general area include white-tailed kite, American peregrine falcon, and loggerhead shrike (*Lanius ludovicianus*). Although none of these species were observed within the survey area, they could use the survey area as foraging habitat but would not be expected to nest within the survey area due to the lack of suitable trees, shrubs, cliffs, large rock outcrops, or buildings. Larger raptors are more likely to occur to the north, east,



and west of the survey area, such as the backcountry of the Irish Hills and along the San Luis Obispo Creek corridor that supports riparian and oak woodlands comingling with the open grasslands in the adjacent hills. The natural and anthropogenic vegetation communities within the survey area provide nesting habitat for other birds protected under the Migratory Bird Treaty Act and the California Fish and Game Code.

According to Patton et al (2007), San Diego desert woodrat (*Neotoma lepida intermedia*) is now considered a separate species, *Neotoma bryanti*, which is the correct name for woodrats occurring along the southern coast of California southward to Baja California. Marginally suitable habitat for *N. bryanti* is present within the survey area, but there are no rocky outcrops, cliffs, or slopes, which are the preferred nest locations. A woodrat midden belonging to *Neotoma macrotis* was observed in coast live oak woodland near the eastern portion of the survey area. It could not be determined whether the subspecies is *N.macrotis* ssp. *luciana* (SSC), known from the Coast Ranges to the north, or *N.macrotis* ssp. *macrotis* (a non-special-status species), known from areas to the south; both subspecies occur within San Luis Obispo County. Regardless, this midden is not anticipated to be affected by the project.

The survey area provides suitable habitat for larger animals, including special-status mammals such as American badger. The compacted loamy soils within the survey area (and especially within the approximate development envelope) and the adequate prey base increase the likelihood that badgers would attempt to use the survey area for foraging and/or denning activities. However, no badgers or suitable badger burrows were observed, and there are no recorded occurrences of American badger within 5 miles of the survey area. American badger is not expected to occur within the survey area.

As stated above, the evaluation of special-status animal species occurrence within the survey area was based on a habitat suitability analysis. It did not include exhaustive surveys to determine their presence or absence, but did include direct observation of on-site and off-site conditions and a review of the CNDDB records documenting recorded occurrence data from the area to conclude whether or not a particular species could be expected to occur. Based on this analysis, it is unlikely that special-status wildlife species, with the exception of nesting birds, occur within the survey area. Adverse impacts to special-status wildlife species are not anticipated with the implementation of the recommended mitigation measures described in Section 4.3.

3.3.4 California Red-Legged Frog

The CRLF is listed as a threatened species under FESA and is an SSC. This amphibian has declined in, or disappeared from, large portions of its former range in California (Stebbins 2003) but is still relatively common along the central coast of California, including portions of San Luis Obispo County (USFWS 2002). CRLF is known to occur in San Luis Obispo Creek; however, the only CNDDB occurrence (CNDDB #303) within 2 miles of the survey area is a 1998 observation at the Avila Beach Golf Resort, approximately 700 feet northeast of the survey area. No documented occurrences of CRLF were identified within Wild Cherry Canyon during LSA's literature review. CRLF occurs in aquatic habitats such as creeks, ponds, and marshes. Suitable breeding habitat usually includes a minimum water depth of 10 to 20 inches and must contain water during the entire development period for eggs and tadpoles. During wet weather, CRLF often occurs in upland habitats near aquatic sites, and these frogs can disperse widely over upland habitats during wet weather. For example, in Santa Cruz County, CRLF were documented to

move through upland habitats for distances of over 2 miles, and these movements appear to be without regard to topographic features, vegetation communities, or riparian corridors (USFWS 2002).

Under FESA, the USFWS is required to designate critical habitat for listed species, and USFWS made the final designation of critical habitat for CRLF in 2010 (USFWS 2010). USFWS identified four habitat components, termed physical and biological features, to define critical habitat for CRLF (USFWS 2010). Although the survey area is not within designated critical habitat for this species, the habitat features used to define critical habitat are useful in evaluating CRLF habitat in areas outside critical habitat. Descriptions of these physical and biological features and their application to the survey area are provided below.

- 1. **Aquatic Breeding Habitat:** Standing bodies of fresh water, including natural and human constructed ponds, slow-flowing streams or pools within streams, and other ephemeral or permanent water bodies that become inundated during winter rains and hold water for a minimum of 20 weeks in all but the driest years. Suitable waterbodies for breeding are generally 10 to 20 inches in depth.
 - There is no suitable aquatic breeding habitat on or adjacent to the survey area. The ephemeral creek associated with Wild Cherry Canyon, just west Wild Cherry Canyon Road, is very shallow (less than 2 inches) and lacks pools (e.g., 10 to 20 inches in depth). Permanent water within the creek is not expected, although flow may be regulated by the wastewater treatment facility that utilizes this area. The closest potential breeding habitat for CRLF is in the lagoon-type portions of San Luis Obispo Creek approximately 0.25 mile east of the approximate development envelope and several hundred feet east of the survey area. CRLF would not occur in the brackish portions of the San Luis Obispo Creek, which are more proximate to the survey area. Other waterbodies in the general area include several constructed ponds associated with the wastewater treatment facility in Wild Cherry Canyon approximately 0.8 stream miles upstream of the survey area. Although some of the ponds contained water at the time of the survey, these ponds are active wastewater facilities that appear to be actively maintained, lack emergent or bankside vegetation, and are surrounded by open graded areas and roads. Active management of agricultural ponds reduces the potential for aquatic species such as CRLF to successfully maintain a breeding population that could be a source of migrating individuals. Based on these features, the wastewater ponds are not likely to provide quality aquatic breeding habitat for CRLF.
- 2. Non-Breeding Aquatic Habitat: Freshwater and wetted riparian habitats, as described above, that may not hold water long enough for CRLF eggs to hatch and complete their aquatic lifecycle, but that do provide for shelter, foraging, predator avoidance, and aquatic dispersal for juvenile and adult frogs. Other wetland habitats that would be considered to meet these elements include, but are not limited to, pools in intermittent streams and seeps and springs of sufficient flow to withstand the summer dry period.
 - The ephemeral creek associated with Wild Cherry Canyon provides potential non-breeding aquatic habitat. Dispersing frogs could use the creek as a foraging and hydrating area.
- 3. **Upland Habitat:** Habitat adjacent to breeding and non-breeding aquatic habitat up to a distance of 1 mile away in most cases and consisting of various vegetation types, such as grassland, scrublands, woodlands, and riparian areas that provide for CRLF shelter, foraging,

and predator avoidance. Upland habitat should include structural features such as boulders, rocks, organic debris such as logs and/or moist leaf litter, and small mammal burrows.

The survey area provides limited upland habitat for CRLF. Most of the survey area is sparsely vegetated annual brome grassland with little cover suitable for amphibians, the exceptions being small areas of coast live oak woodland with some organic debris. The small mammal burrows within the survey area are primarily those of Botta's pocket gopher, which do not provide adequate upland refugia for CRLF.

4. **Dispersal Habitat:** Accessible upland or riparian dispersal habitat within designated units and between occupied locations within a minimum of 1 mile of each other and allowing for movement between such sites. Dispersal habitat includes various natural and altered habitats such as agricultural fields and vineyards that do not contain barriers (such as heavily traveled roads without bridges or culverts).

The survey area provides dispersal habitat between potential breeding habitat in San Luis Obispo Creek and potential non-breeding aquatic habitat along the ephemeral creek associated with Wild Cherry Canyon. During wet weather, frogs could disperse through the survey area between these two waterways.

Since CRLF may move long distances from breeding habitat (not present within the survey area) to forage and find suitable habitat to colonize, there is a chance, albeit unlikely, that foraging or dispersing CRLF could utilize portions of the survey area. Given that (1) no suitable breeding habitat is present on the project site, (2) the only occurrence record within 2 miles of the survey area is approximately 20 years old, and (3) there is a very low likelihood that CRLF would occur within the project disturbance limits, USFWS protocol-level surveys or agency consultation for CRLF are not necessary for this proposed project; no adverse effects are anticipated. Nevertheless, best management practices and the proposed mitigation measures discussed in Section 4.3 would further reduce the likelihood of adverse effects to this species.

3.3.5 Critical Habitat

USFWS-Designated Final Critical Habitat (January 2, 2006) for steelhead (South/Central California Coast DPS [#2662]) occurs approximately 0.75 mile east of the approximate development envelope and approximately 0.5 mile east of the survey area along San Luis Obispo Creek. Designated Re-Proposed Critical Habitat (October 19, 2011) for tidewater goby (#4735) occurs approximately 0.25 mile east of the approximate development envelope and immediately east of the survey area boundary in the mouth of San Luis Obispo Creek. No other critical habitat occurs within 5 miles of the survey area. The survey area is not located within designated critical habitat for any species and the project is not expected to adversely affect any designated critical habitat or primary constituent elements of critical habitat for tidewater goby or steelhead.

3.3.6 Potentially Jurisdictional Features

A formal jurisdictional delineation report was prepared for the proposed project and is included in Appendix F. There are no wetlands or aquatic habitats present on the proposed project site. Along the southern portion of the survey area, an erosion feature originates along the north side of the primary access road and conveys flow under the unpaved road via metal pipe culverts. Flow continues downslope, following topographical folds in the slope before flowing into another metal culvert that presumably connects to the Pacific Ocean, which is less than 200 feet from the

edge of the survey area (refer to Appendix F). Although dry during every field survey, this feature is fed (and possibly created) by runoff from the existing road, resulting in an incised erosion channel of varying widths and depths. The vegetation within and around the feature functions more as California sagebrush scrub than riparian habitat; there is no hydrophytic vegetation and any storm water flows are ephemeral in nature. Additionally, the area is not shown as a blue line stream on topographic maps.

Pursuant to USACE Regulatory Guidance Letter (RGL) 16-01 (USACE 2016), the results of the jurisdictional delineation were submitted in a request to the USACE for an Approved Jurisdictional Determination in September 2017. A field verification survey was conducted by Corps Regulatory Division (North Coast Branch) Project Manager Gerardo Hidalgo and LSA Biologist Bo Gould on January 29, 2018. The Corps issued an Approved Jurisdictional Determination for the project on February 7, 2018 (Attachment C of Appendix F). The USACE Approved Jurisdictional Determination for the project concludes that there are no waters of the United States within Clean Water Act (CWA) jurisdiction present on the project site.

Although CWA jurisdiction has been determined to be absent by the USACE, the Regional Water Quality Control Board may assert authority over waters of the State pursuant to the Porter-Cologne Water Quality Control Act, which would require compliance with applicable waste discharge requirements. The project may also require a California Fish and Game Code Section 1602 Streambed Alteration Agreement from the CDFW, although the delineated erosion features do not support riparian vegetation or resources typically associated with rivers or streams. The CDFW may choose not to assert jurisdiction due to the ecological similarities of the erosional features with their immediately surrounding upland habitat and lack of importance to fish and wildlife resources that are normally associated with streams. The submission of a Notification of Streambed Alteration to the CDFW is recommended to determine whether a Streambed Alteration Agreement is required for the proposed project.

San Luis Obispo Creek, a jurisdictional waterway, was determined to be outside the survey area, and the development limits of the proposed project. The ephemeral creek associated with Wild Cherry Canyon would also be considered a jurisdictional waterway. Although portions of the creek are located within the survey area, as with San Luis Obispo Creek, Wild Cherry Canyon is outside the development limits of the proposed project and would not be affected.

3.4 HABITAT CONNECTIVITY

The survey area is essentially a hillside directly north of the Pacific Ocean between Wild Cherry Canyon to the west and the bluffs above the mouth of San Luis Obispo Creek to the east. While subject to more human and livestock disturbance, portions of the survey area are similar to those found deeper into the Irish Hills, which extend from the west to northeast of the survey area. Wild Cherry Canyon Road is a private road that is not heavily traveled. Connectivity between habitat on either side of the road is not hindered by the presence of the road, and the coast live oak riparian woodland extends far to the north of the survey area. Ana Bay Drive, along the eastern boundary of the survey area, is heavily traveled as it provides access to the San Luis Bay Inn, the Avila Beach Golf Resort, and private residences. The community of Avila Beach is located further to the east. Also east of the survey area (and outside the survey area), the mouth of San Luis Obispo Creek is the terminus of a large network of creeks and streams comprising the San

Luis Obispo Creek Watershed. Avila Beach Drive is the main roadway of the area and is located south of the survey area.

Avila Beach Drive and the Pacific Ocean limit habitat connectivity south of the survey area. Heavily traveled Ana Bay Drive and the existing developments associated with the community of Avila Beach limit habitat connectivity east of the survey area. However, there is no physical or natural barrier that limits habitat connectivity west and north of the survey area. The proposed development will not further limit wildlife movement, as no permanent barriers to wildlife movement would be placed within any known wildlife movement corridor.

4.0 IMPACT ASSESSMENT AND MITIGATION

The following impact assessment and recommended mitigation measures are intended to support the California Environmental Quality Act (CEQA) review process conducted by the County, which is acting as the lead agency. The project as proposed by the applicant, coupled with LSA's survey results and review of biological literature, provided the basis for this analysis. The impact discussion below addresses the range of impacts that would result from the proposed project.

4.1 SUFFICIENCY OF BIOLOGICAL DATA

The field surveys conducted by LSA were of sufficient technical detail and biological and botanical expertise. The survey efforts occurred during the appropriate bloom periods for special-status plant species and were both adequate and satisfactory for the purpose of determining special-status plant and animal species expected to occur within the survey area.

4.2 IMPACTS

As discussed above, the survey area encompasses a hillside between Wild Cherry Canyon and the bluffs above the mouth of San Luis Obispo Creek. The field surveys yielded the discovery of one special-status plant, chaparral ragwort, although this species was not found within the proposed development limits. No other special-status species were observed during appropriately timed surveys for botanical resources. The survey area does not support any special-status natural communities or wetlands. The survey area provides some suitable habitat for several special-status plant and animal species evaluated in this biological resources assessment, none of which are expected to occur within the survey area and especially not within the proposed development limits.

Although CRLF dispersal within the survey area is unlikely, the survey area provides suitable upland/dispersal habitat for this species. However, CRLF is not known to occur on the project site and no adverse effects are anticipated for this species. Best management practices (BMPs) and implementation of recommended mitigation measures BIO-5 and BIO-6 (discussed in Section 4.3, below) would further reduce the likelihood of adverse effects to special-status wildlife species. The proposed project will not adversely affect any designated critical habitat or the physical or biological features within any designated critical habitat for special-status wildlife species. Formal consultation with resource agencies regarding incidental take of rare, threatened, or endangered species is not expected.

The proposed project will result in permanent and temporary impacts to native and nonnative vegetation communities. Impacts will be limited to the approximately 6.78-acre footprint of the proposed structures and associated landscaping, the 1.65-acre access road improvement limits, and the 0.55-acre temporary impact area needed for construction access and staging. Permanent impacts would result from grading, constructing the cottage hotel complex and landscaping, and

maintaining and operating the facility. Vegetation for landscaping will be planted as part of the proposed project, thus potentially increasing the amount of nonnative vegetation within the survey area. However, no invasive plant species, as identified by the California Invasive Plant Council's Inventory for the Central Coast Region, will be used in any of the landscaping palettes.

Permanent impacts to vegetation will include approximately 5.53 acres of annual brome grassland, 1.33 acres of California sagebrush scrub, 0.16 acre of coast live oak woodland, and 0.07 acre of ornamental landscape vegetation, for a total of approximately 7.09 acres; existing dirt roads comprise the remaining 1.34 acre within the permanent disturbance area). In addition, up to approximately 0.14 acre of annual brome grassland and 0.38 acre of California sagebrush scrub vegetation will be temporarily impacted during project grading. Additional temporary indirect impacts may include noise, vibration, light, and dust created by construction-related activities. Mitigation measures BIO-1, BIO-2, and BIO-3 (discussed in Section 4.3, below) are recommended to avoid, minimize, and compensate for impacts to native vegetation communities. Implementation of these measures will ensure that there is no net loss of native vegetation communities, including California sagebrush scrub and coast live oak woodland, associated with the proposed project.

The proposed project is adjacent to an existing hotel development and a golf course, which are adjacent to the community and recreational beach areas of Avila Beach and Port San Luis. Therefore, the proposed project will be an extension of the existing developed areas of the Avila Beach community. The rural landscape within and around the survey area will be integrated into the design of the cottage hotel development. Most of the coast live oak trees within the survey area will not be impacted or removed; only those necessary to achieve adequate road widths, clearances, and fuel modification areas as required by the California Department of Forestry and Fire Protection (CALFIRE) will be impacted. Refer to Appendix E for additional information pertaining to potential project impacts to individual oak trees.

Birds may nest in the vegetation that is planned for removal or trimming within the development area and along the eastern access road. Potential impacts to nesting birds will be avoided with implementation of recommended mitigation measure BIO-4 (discussed in Section 4.3, below).

Direct impacts to the creek running through Wild Cherry Canyon and San Luis Obispo Creek, along with associated riparian vegetation, are not anticipated. Potential temporary indirect impacts may include noise, vibration, light, erosion, and dust created by construction-related activities. In accordance with recommended mitigation measure BIO-6 (described below), appropriate BMPs such as silt fencing should be implemented to prevent debris and sediment from entering nearby jurisdictional waterways located outside of the project development limits.

No waters of the United States occur on the project site; therefore, no Clean Water Act (CWA) Section 401 or 404 permits will be required. However, erosional features, which are described

_

¹ Oak tree canopies that overlap with the disturbance limits were included in this figure (0.16 acre) for the purpose of quantifying all impacts. While several individual coast live oak trees within the development limits may experience disturbance due to the trimming of overhanging vegetation, coast live oak woodland habitat will be preserved to the maximum extent feasible.

more fully in the Jurisdictional Delineation Report provided in Appendix F, were identified on the project site and work within them may require authorization from the CDFW or RWQCB. Regulatory compliance for impacts to any feature(s) deemed to be jurisdictional by the applicable state resource agencies within the development envelope should be achieved through full compliance with all relevant terms and conditions contained in applicable regulatory agency permits, including any Coastal Development Permit, RWQCB Waste Discharge Requirement, and/or CDFW 1600 Streambed Alteration Agreement.

4.3 RECOMMENDED MITIGATION MEASURES

The following section provides a summary of project impacts on biological resources, as well as recommended mitigation measures that would avoid, reduce, or compensate for such impacts.

Impact BIO-1:

The proposed project will clear and grub existing vegetation and grade the area to the engineered design. This will result in permanent impacts to approximately 7.09 acres of annual brome grassland, California sagebrush scrub, ornamental landscaping, and individual coast live oak trees.

Mitigation Measure BIO-1. Revegetation Plan. Prior to issuance of a grading permit, the Project Applicant shall submit a revegation plan, consistent with the County of San Luis Obispo's Coastal Zone Land Use Ordinance and Local Coastal Program, to the County for review and approval. The following measures shall be included in the revegetation plan and implemented prior to occupancy of any buildings:

- Native vegetation within California sagebrush scrub and coast live oak woodland removed or damaged by project activities shall be replaced by planting and/or seeding likekind native vegetation at a minimum 1:1 ratio in areas adjacent to existing similar habitats outside the project grading limits.
- Coast live oak trees removed or damaged by project activities shall be replaced at a minimum 1:1 ratio in areas adjacent to existing similar habitats outside the project grading limits. Replacement coast live oak trees shall be grown from locally collected acorns.

Impact BIO-2:

The proposed project will involve construction activities adjacent to coast live oak trees that shall be protected in place.

Mitigation Measure BIO-2.

Tree Protection Measures. Prior to the start of construction, the project contractor shall ensure that the following tree protection measures, consistent with the recommendations outlined in the

Tree Inventory Report, are implemented during the construction period.

Tree Avoidance. The project should avoid impacts to as many trees as feasible. The proposed project plans should incorporate placement of tree protection fencing outside of the drip line of protected trees (as depicted on Figure 3E). Preserved trees on the project site should be avoided during the construction phase by following best management practices as outlined in the following paragraphs.

Tree Maintenance during Construction. Tree roots often extend far beyond the canopy dripline. Excavation work within the dripline of avoided trees shall not be allowed.

Tree Protection Fencing. Prior to the start of construction, Tree Protection Fencing (TPF) should be installed around the stand of coast live oak woodland located in the central survey area and shown on Figure 3E and other oak trees to be protected along the access road. The TPF should be maintained during the entire development process to prevent direct damage to trees and their growing environment. The TPF should consist of blaze orange barrier fencing supported by metal "T rail" fence posts. The TPF should be placed at a distance that is at or outside of the drip lines of avoided trees. The TPF should be installed as part of the site preparation before construction or tree removal/trimming begins and should be installed under the supervision of a qualified arborist. The TPF should not be altered in any way that would increase the encroachment on the avoided trees during construction activities.

Use of Heavy Equipment. Heavy machinery should not be allowed to operate (excavation, grading, drainage and leveling) or park within the drip line of avoided trees unless approved by a qualified arborist.

Storage of Construction Materials and Debris. Fill materials should not be placed against the trunks of avoided trees. Disposal or depositing of oil, gasoline, chemicals or other harmful materials within the drip line is prohibited. Fueling should also take place outside of and away from the TPF.

Incidental Damage to Protected Trees. The attachment of wires, signs, and ropes to any protected tree is strictly prohibited. Workers may be allowed to rest under trees, but they must not injure trees by any means.

Trimming. All pruning of protected trees shall be performed by a licensed contractor familiar with International Society of Arboriculture pruning guidelines and shall comply with the guidelines established by the International Society of Arboriculture; Best Management Practices; Tree Pruning and any special conditions as determined by a certified arborist. A certified arborist shall coordinate all activities involving protected trees.

Impact BIO-3:

The proposed project will result in temporary disturbance of up to 0.38 acres of California sagebrush scrub within the temporary impact area associated with the access road improvements.

Mitigation Measure BIO-3.

Restoration of Native Vegetation Temporarily Impacted.Following the completion of project construction, the Project

Contractor shall ensure that all California sagebrush scrub vegetation temporarily impacted during project construction shall be restored in-place at a 1:1 ratio by planting or seeding the area with native vegetation consisting of the same species components.

Impact BIO-4:

The proposed project could adversely affect nesting birds protected under the California Fish and Game Code.

Mitigation Measure BIO-4.

Nesting Birds. To avoid impacts to native bird species that may utilize the survey area, all work (at a minimum, vegetation removal or trimming and initial site grading) shall take place outside the typical nesting bird season (August 16 through January 31). If any construction activities are scheduled to occur during the bird nesting season (February 1 through August 15), a qualified biologist shall conduct preconstruction surveys for active bird nests within 300 feet of the work area within 3 calendar days of the scheduled construction activity. If no active nests are located, ground-disturbing/construction activities can proceed. If active nests are located, then construction work shall be conducted outside an exclusion zone to be developed by the qualified biologist in coordination with the appropriate regulatory agency, as applicable, based on the geographic setting of the nest and the species (i.e., 50 feet for common species and upwards of 300 feet for special-status or raptor species). Construction activities shall avoid the exclusion zones until the qualified biologist determines that the young have successfully fledged or the nest is no longer considered active. A qualified biologist shall conduct regular site inspections while the nest is active to ensure that the exclusion zone is maintained and to monitor the nesting progression.

Impact BIO-5:

The proposed project has potential to affect suitable habitat for several special-status plant and animal species.

Mitigation Measure BIO-5. Preconstruction Survey, Compliance Monitoring, and

Reporting. Within 3 days prior to initiation of grading activities, a qualified biologist shall conduct a preconstruction survey to ascertain the presence or absence of special-status species. If a listed species is observed on the project site, work activities with potential to directly or indirectly disturb the plant or animal shall not occur until the appropriate regulatory agency (California Department of Fish and Wildlife and/or United States Fish and Wildlife Service) has authorized the work to proceed. A qualified biological monitor should be present during vegetation clearing and grading activities.

The work areas should be clearly marked (i.e., with stakes, flagging, fencing, and/or temporary signage) to ensure that no work occurs outside the approved limits of disturbance. The qualified biologist will receive project-specific approvals from the resource agencies prior to handling any special-status wildlife species. Speed limits shall be restricted to 15 miles per hour, and work shall be limited to daylight hours. The results of all preconstruction surveys and compliance monitoring shall be documented by the qualified biologist and the documentation shall be available upon request throughout the duration of construction activities.

Impact BIO-6:

During temporary construction activities, the proposed project could indirectly affect riparian areas and potentially jurisdictional aquatic resources that contain suitable habitat for CRLF.

Mitigation Measure BIO-6. Erosion Control and California Red Legged Frog **Exclusionary Fencing.** To avoid erosion and sedimentation impacts to nearby creeks and water quality, grading and construction resulting in ground disturbance should be limited to the typical dry season (April 15 through October 15). Additionally, prior to ground disturbance, the Project Contractor shall install adequate erosion and sedimentation barriers (e.g., silt fencing, as described below) to prevent any sediment-laden runoff or debris from adjacent waterways or the Pacific Ocean. This silt fencing will also serve as a temporary barrier to minimize the potential for California red legged frog (CRLF) to enter work areas during construction. The barriers shall consist of 3-foot-tall silt fencing buried to a depth of at least 6 inches below the soil surface along the outer limits of all work areas. These barriers shall be inspected daily by construction personnel and maintained and repaired as necessary for the duration of construction to ensure that they are functional and are not a hazard to CRLF on the outer side of the fence. A qualified biologist shall monitor the fence

installation. All barriers shall be removed following completion of construction.

5.0 CONCLUSION

The survey area consists of a mixture of native and nonnative vegetation within four natural plant communities and other anthropogenic areas. The field surveys identified and located various natural communities, plants, and animals, and other biological resources within the survey area that have potential to be affected by the proposed project. However, based on field observations coupled with the habitat suitability analysis conducted for this assessment, and fact that much of the survey area is highly altered from its natural state, special-status biological resources are not likely to occur within the survey area. Still, a portion of the survey area contained one special-status plant species, chaparral ragwort, and the survey area could potentially support nesting birds during the spring and summer months (i.e., February through August) as well as dispersing CRLF.

The proposed project will result in permanent and temporary impacts within the 8.98-acre development limits. By conducting vegetation removal or trimming and initial site grading outside the nesting bird season and having a qualified biologist conduct a preconstruction survey and monitor these activities (at a minimum), the proposed project is not expected to have an adverse effect on special-status plants or animals. By implementing BMPs such as a silt fence along the disturbance limits, erosion and off-site sedimentation will be kept out of nearby riparian areas. Additionally, the fence will act as a barrier for CRLF, minimizing the potential for CRLF to enter work areas during construction. With implementation of Mitigation Measures BIO-1 through BIO-6, the proposed project will result in no direct or indirect impacts to special-status plant or wildlife species and potential impacts to other biological and aquatic resources will be effectively minimized or avoided.

6.0 REFERENCES

- American Ornithologists' Union (AOU). 1998. A.O.U. Checklist of North American Birds, Seventh Edition. American Ornithologists' Union, Washington, D.C.
- Baker, R.J. 2014. *Revised checklist of North American mammals north of Mexico*. Museum of Texas Tech University Occasional Papers 327.
- Baldwin, Bruce G. (Convening Editor). 2012. *The Jepson Manual: Vascular Plants of California, Second Edition*. Berkeley, CA. University of California Press.
- Brodo, I.M., S.D. Sharnoff and, S. Sharnoff. 2001. *Lichens of North America*. Yale University Press, New Haven, Connecticut.
- California Department of Fish and Wildlife (Game) (CDFW). 2009. Protocols for Surveying and Evaluating Impacts to Special Status Native Plant Populations and Natural Communities. California Native Plant Society (CNPS), Sacramento, CA.
- _____2015. RareFind 5: CDFW Natural Diversity Database. Available at:
 http://www.dfg.ca.gov/biogeodata/cnddb/mapsanddata.asp. CDFW, Sacramento, CA.
 Last accessed March 2018.
- California Native Plant Society (CNPS). 2015. *Inventory of Rare and Endangered Plants (online edition v7-15)*. Available at: http://cnps.org/cnps/rareplants/inventory/. Last accessed March 2018 (online edition v8-03 0.39).
- 2001. CNPS botanical survey guidelines. CNPS, Sacramento, CA.
- County of San Luis Obispo. 2014. Coastal Zone Land Use Ordinance. Title 23 of the San Luis Obispo County Code. Adopted March 1, 1988. Revised December 2014.
- Crother, B.I., ed. 2012. Scientific and Standard English Names of Amphibians and Reptiles of North America North of Mexico. Society for the Study of Amphibians and Reptiles (SSAR) Herpetological Circular 39. (http://ssarherps.org/wp-content/uploads/2014/07/HC_39_7thEd.pdf).
- Esslinger, T.L. 2014. A cumulative checklist for the lichen-forming, lichenicolous and allied fungi of the continental United States and Canada. North Dakota State University: http://www.ndsu.edu/pubweb/~esslinge/chcklst/chcklst7.htm (first posted December 1, 1997; most recent version (#19) posted March 23, 2014), Fargo, ND.
- Hale, M.E., and M. Cole. 1988. *Lichens of California*. University of California Press, Berkeley and Los Angeles, California, University of California Press, LTD., London, England.

- LSA Associates, Inc. 2018. Jurisdictional Delineation for The Cottages at Port San Luis Project. March.
- Natural Resource Conservation Service (NRCS). 2015. Web Soil Survey. Available at http://websoilsurvey.nrcs.usda.gov/app/WebSoilSurvey.aspx.
- Patton, J.L., D.G. Huckaby, and S.T. Alvarez-Castañeda. 2007. The evolutionary history and a systematic revision of woodrats of the *Neotoma lepida* group. University of California Publications in Zoology, Vol. 135, University of California Press, Berkeley. xx+411 pp.
- Reid, F.A. 2006. *Mammals of North America*. Fourth Edition. Houghton Mifflin Co., Boston, MA.
- Sawyer, J.O., T. Keeler-Wolf, and J. Evens. 2009. *A Manual of California Vegetation, Second Edition*. CNPS, Sacramento, CA.
- Stebbins, R.C. and S.M. McGinnis. 2012. Field Guide to Amphibians and Reptiles of California, Revised Edition. University of California Press, Berkeley, CA.
- _____2003. A Field Guide to Western Reptiles and Amphibians. Third Edition. Houghton Mifflin Co., Boston, MA.
- SWCA Environmental Consultants. 2015. Port San Luis Harbor Terrace Development Plan. Final Environmental Impact Report, SCH No. 2014031024.
- United States Army Corps of Engineers (USACE). 2016. Regulatory Guidance Letter No. 16-01: Jurisdictional Determinations. October 31.
- United States Fish and Wildlife Service (USFWS). 2015. USFWS Critical Habitat Mapper. Available at: http://ecos.fws.gov/crithab/. Last accessed March 2018
- _____2010. Revised Designation of Critical Habitat for the California Red-legged Frog Final Rule. Federal Register 7 (1): 12816-12959.
- _____2005. USFWS Revised Guidance on Site Assessments and Field Surveys for the California Red-legged Frog. Sacramento, CA.
- _____2002. Recovery Plan for the California Red-legged Frog (*Rana aurora draytonii*). Portland, Oregon.
- _____1996. USFWS Guidelines for conducting and reporting botanical inventories for federally listed, proposed, and candidate plants. Sacramento, CA.
- Wetland Training Institute, Inc. 2012. Nationwide Permits Complete: 2012 Edition. Robert J. Pierce and Sam Collinson, eds., David E. Dearing, contributing author.

APPENDIX A REPRESENTATIVE PHOTOGRAPHS



Photo 1. Overall view of the approximate development envelope from the northern boundary of the survey area, facing southwest. This photograph also shows the annual brome grassland community.



Photo 2. Overall view of the approximate development envelope from the northeastern boundary of the survey area, facing west. This photograph also shows the annual brome grassland community.



Photo 3. Representative photograph of the annual brome grassland community within the approximate development envelope and survey area, facing northeast.




Photo 4. Representative photograph of the California sagebrush scrub community within the survey area, facing east. Avila Beach Drive is shown for reference.




Photo 5. The erosion feature potentially subject to state jurisdiction within California sagebrush scrub along the southern boundary of the survey area, facing north.



Photo 6. The erosion feature and a corrugated metal pipe culvert within California sagebrush scrub along the southern boundary of the survey area, facing south.



Photo 7. Representative photograph of the coast live oak woodland community near the central portion of the survey area, facing north.



Photo 8. Representative photograph of the coast live oak riparian woodland community along the ephemeral creek associated with Wild Cherry Canyon, facing northwest.



Photo 9. Representative photograph of the developed areas along Ana Bay Drive and ornamental landscape vegetation associated with the San Luis Bay Inn, facing southeast.



Photo 10. The primary access road emanating from behind the San Luis Bay Inn, facing east. The photograph also shows a portion of the annual brome grassland community inundated with onionweed.



Photo 11. Coast live oak woodland along and overhanging the access road heading towards Wild Cherry Canyon, facing north. This area is outside of the proposed disturbance limits of the project.



Photo 12. California sagebrush scrub along the access road heading toward Wild Cherry Canyon, facing northwest. This area is outside of the proposed disturbance limits of the project.



Photo 13. Annual brome grassland, California sagebrush scrub, coast live oak woodland, and coast live oak riparian woodland along Wild Cherry Canyon Road, facing south. This area is outside of the proposed disturbance limits of the project.



Photo 14. Chaparral ragwort (*Senecio aphanactis*) as found within California sagebrush scrub along the southern boundary of the survey area (outside of the approximate development envelope).

APPENDIX B

REGIONALLY OCCURRING SPECIAL-STATUS SPECIES AND NATURAL COMMUNITIES

Appendix B: Regionally Occurring Special-Status Species, and Critical Habitat Within 10 Miles of the Survey Area

Scientific Name	Common Name	Status Federal/State/ Other†	General Habitat Description	Habitat: Present/ Absent	Rationale
PLANTS					
Agrostis hooveri	Hoover's bent grass	//1B.2	Sandy sites within chaparral, cismontane woodland, closed-cone coniferous forest, and valley and foothill grassland. Elevation: 60–610 meters Blooming period: April–July	Present	Suitable habitat within the survey area. Not observed during appropriately timed surveys.
Arctostaphylos cruzensis	Arroyo de la Cruz manzanita	//1B.2	Sandy soils in habitats ranging from chaparral to coastal scrub to woodland. Elevation: 60–310 meters Blooming period: December–March	Present	Suitable habitat within the survey area. Closest CNDDB occurrence record more than 5 miles away. Not observed during appropriately timed surveys.
Arctostaphylos luciana	Santa Lucia manzanita	//1B.2	Shale outcrops on slopes, in chaparral and cismontane woodland. Elevation: 350–850 meters Blooming period February–March	Absent	No suitable habitat within the survey area. Outside elevation range. Closest CNDDB occurrence record more than 5 miles away. Not observed during appropriately timed surveys.
Arctostaphylos morroensis	Morro manzanita	FT//1B.1	Baywood sands, usually within chaparral, cismontane woodland, coastal dunes, and coastal scrub. Elevation: 5–205 meters Blooming period: December–March	Absent	No suitable habitat within the survey area. Closest CNDDB occurrence record more than 5 miles away. Not observed during appropriately timed surveys.
Arctostaphylos pechoensis	Pecho manzanita	//1B.2	Siliceous shale soils within chaparral, closed- cone coniferous forest, and coastal scrub. Elevation: 125–850 meters Blooming period: November–March	Present	Suitable habitat within the survey area. Not observed during appropriately timed surveys.
Arctostaphylos pilosula	Santa Margarita manzanita	//1B.2	Shale outcrops and slopes within closed-cone coniferous forest and chaparral; reported growing on decomposed granite or sandstone in San Luis Obispo. Elevation: 170–1100 meters Blooming period: December–March	Absent	No suitable habitat within the survey area. Outside elevation range. Not observed during appropriately timed surveys.
Arenaria paludicola	Marsh sandwort	FE/SE/1B.1	Freshwater wetlands, marshes, and swamps. Elevation: 5–250 meters Blooming period: May–August	Absent	No suitable habitat within the survey area. Not observed during appropriately timed surveys.

Appendix B: Regionally Occurring Special-Status Species, and Critical Habitat Within 10 Miles of the Survey Area

Scientific Name	Common Name	Status Federal/State/ Other†	General Habitat Description	Habitat: Present/ Absent	Rationale
Astragalus didymocarpus var. milesianus	Miles' milk- vetch	//1B.2	Coastal scrub and grassy areas near the coast. Elevation: 20–90 meters Blooming period: March–June	Present	Suitable habitat within the survey area. Closest CNDDB occurrence record more than 5 miles away. Not observed during appropriately timed surveys.
Atriplex coulteri	Coulter's saltbush	//1B.2	Ocean bluffs, ridgetops, as well as alkaline low places within coastal dunes, coastal scrub, and valley and foothill grassland. Elevation: 10–440 meters Blooming period: March–October	Present	Suitable habitat and elevation range within the survey area. Closest CNDDB occurrence record more than 5 miles away. Not observed during appropriately timed surveys.
Bryoria spiralifera	Twisted horsehair lichen	//1B.1	Usually on conifers in north coast coniferous forest. Elevation: 0–30 meters	Absent	No suitable habitat within the survey area. Closest CNDDB occurrence record more than 5 miles away. Not observed during surveys.
Calochortus obispoensis	San Luis mariposa-lily	//1B.2	Serpentine soils within chaparral, coastal scrub, and valley and foothill grassland. Elevation: 50–730 meters Blooming period: May–July	Absent	No suitable habitat within the survey area and no serpentine soils. Observed at local reference population but not within survey area during appropriately timed surveys.
Calochortus simulans	La Panza mariposa-lily	//1B.3	Decomposed granite, serpentine, or sandy soil within in valley and foothill grassland, cismontane woodland, chaparral, lower montane coniferous forest. Elevation: 395–1,100 meters Blooming period: April–May.	Present	Marginally suitable habitat within the survey area. No decomposed granite or serpentine substrate. Outside elevation range. Not observed during appropriately timed surveys.
Calystegia subacaulis ssp. episcopalis	Cambria morning-glory	//4.2	Dry, open scrub, woodland, or grasslands. Elevation: 60–500 meters Blooming period: April–June	Present	Suitable habitat within the survey area. Observed at local reference population but not within survey area during appropriately timed surveys.
Camissoniopsis hardhamiae	Hardham's evening- primrose	//1B.2	Decomposed carbonate in chaparral or cismontane woodland. Elevation: 330–500 meters Blooming period: April–May	Absent	No suitable habitat within the survey area. Closest CNDDB occurrence record more than 5 miles away. Not observed during appropriately timed surveys.

Appendix B: Regionally Occurring Special-Status Species, and Critical Habitat Within 10 Miles of the Survey Area

Scientific Name	Common Name	Status Federal/State/ Other†	General Habitat Description	Habitat: Present/ Absent	Rationale
Carex obispoensis	San Luis Obispo sedge	//1B.2	Usually in transition zone on sand, clay, or serpentine within closed-cone coniferous forest, chaparral, coastal prairie, coastal scrub, valley and foothill grassland, and seeps. Elevation: 10–820 meters Blooming period: April–June	Present	Suitable habitat within the survey area. Closest CNDDB occurrence record more than 5 miles away. Not observed during appropriately timed surveys.
Castilleja densiflora var. obispoensis	San Luis Obispo owl's- clover	//1B.2	Valley and foothill grasslands, meadows, and seeps. Often associated with serpentine soils. Elevation: 10–400 meters Blooming period: March–June	Present	Marginally suitable habitat within the survey area - no serpentine soils. Observed at local reference population, but not within survey area during appropriately timed surveys.
Centromadia parryi ssp. congdonii	Congdon's tarplant	//1B.1	Alkaline soils within valley and foothill grassland. Elevation: 1–230 meters Blooming period: June–November	Present	Suitable habitat within the survey area, but marginally suitable soils. Closest CNDDB occurrence record more than 5 miles away. Observed at local reference population, but not within survey area during appropriately timed surveys.
Chenopodium littoreum	Coastal goosefoot	//1B.2	Sandy soils in coastal dunes. Elevation: 10–30 meters Blooming period: April–August	Absent	No suitable habitat within the survey area. Closest CNDDB occurrence record more than 5 miles away. Not observed during appropriately timed surveys.
Chorizanthe breweri	Brewer's spineflower	//1B.3	Rocky or gravelly serpentine sites, usually in barren areas, within chaparral, cismontane woodland, coastal scrub, and closed-cone coniferous forest. Elevation: 45–800 meters Blooming period: April–August	Absent	No suitable habitat or substrate within the survey area. Not observed during appropriately timed surveys.
Chorizanthe rectispina	Straight-awned spineflower	//1B.3	Granite or sandy soil within chaparral, cismontane woodland, and coastal scrub. Elevation: 85–1,035 meters. Blooming period: April–July	Present	Suitable habitat within the survey area. Closest CNDDB occurrence record more than 5 miles away. Not observed during appropriately timed surveys

Appendix B: Regionally Occurring Special-Status Species, and Critical Habitat Within 10 Miles of the Survey Area

Scientific Name	Common Name	Status Federal/State/ Other†	General Habitat Description	Habitat: Present/ Absent	Rationale
Cirsium fontinale var. obispoense	San Luis Obispo fountain thistle	FE/SE/1B.2	Serpentine seeps and streams within chaparral, cismontane woodland, and grasslands. Elevation: 35–365 meters Blooming period: February–July.	Absent	No suitable habitat within the survey area. Closest CNDDB occurrence record more than 5 miles away. Observed at local reference population, but not within survey area during appropriately timed surveys.
Cirsium occidentale var. lucianum	Cuesta Ridge thistle	//1B.2	Often on steep rocky slopes and along disturbed roadsides, and openings on serpentine soils within chaparral. Elevation: 500–750 meters Blooming period: April–June	Absent	No suitable habitat within the survey area. Closest CNDDB occurrence record more than 5 miles away. Not observed during appropriately timed surveys.
Cirsium rhothophilum	Surf thistle	/ST/1B.2	Coastal dunes or open areas in central dune scrub and coastal bluff scrub. Elevation: 3–60 meters Blooming period: April–June	Absent	No suitable habitat within the survey area. Closest CNDDB occurrence record more than 5 miles away. Not observed during appropriately timed surveys.
Cirsium scariosum var. loncholepis	La Graciosa thistle	FE/ST/1B.1	Mesic/sandy soils within coastal dune, scrub, brackish marshes, riparian scrub, valley and foothill grassland, and cismontane woodland. Elevation: 4–220 meters Blooming period: May–August	Absent	No suitable habitat or substrate within the survey area. Closest CNDDB occurrence record more than 5 miles away. Not observed during appropriately timed surveys.
Cladonia firma	Popcorn lichen	//2B.1	On soil and detritus on stabilized coastal sand dunes, in pure stands or intermixed with other lichens and mosses forming biotic soil crusts, covering areas up to several meters. Elevation: 30–75 meters	Absent	No suitable habitat within the survey area. Closest CNDDB occurrence record more than 5 miles away. Not observed during surveys.
Clarkia speciosa ssp. immaculata	Pismo clarkia	FE/SR/1B.1	Sandy soils or openings on ancient coastal dunes, chaparral, cismontane woodland, and valley and foothill grassland. Elevation: 25–185 meters Blooming period: May–July	Present	Suitable habitat within the survey area. Observed at local reference population, but not within survey area during appropriately timed surveys.
Delphinium parryi ssp. blochmaniae	Dune larkspur	//1B.2	Rocky areas within chaparral and coastal dunes. Elevation: 0–200 meters Blooming period: April–May	Absent	No suitable habitat within the survey area. Closest CNDDB occurrence record more than 5 miles away. Not observed during appropriately timed surveys.

Appendix B: Regionally Occurring Special-Status Species, and Critical Habitat Within 10 Miles of the Survey Area

	Common	Status Federal/State/		Habitat: Present/	
Scientific Name	Name	Other†	General Habitat Description	Absent	Rationale
Delphinium parryi ssp. eastwoodiae	Eastwood's larkspur	//1B.2	Serpentine soils in openings within chaparral and valley and foothill grassland. Elevation: 75–500 meters Blooming period: March–May	Absent	No suitable habitat within the survey area. Closest CNDDB occurrence record more than 5 miles away. Not observed during appropriately timed surveys.
Delphinium umbraculorum	Umbrella larkspur	//1B.3	Mesic sites in cismontane woodland and oak woodlands. Elevation: 400–1,600 meters Blooming period: April–June.	Present	Suitable habitat within the survey area. Not observed during appropriately timed surveys.
Dithyrea maritima	Beach spectaclepod	/ST/1B.1	Sea shores, sand dunes, and sandy places near the shore within coastal dunes and coastal scrub. Elevation: 3–50 meters Blooming period March–May.	Absent	No suitable habitat within the survey area. Closest CNDDB occurrence record more than 5 miles away. Not observed during appropriately timed surveys.
Dudleya abramsii ssp. bettinae	Betty's dudleya	//1B.2	On rocky, barren exposures of serpentine within coastal scrub, valley and foothill grassland, and chaparral. Elevation: 20–180 meters Blooming period: May–July	Absent	No suitable habitat within the survey area. Closest CNDDB occurrence record more than 5 miles away. Not observed during appropriately timed surveys.
Dudleya abramsii ssp. murina	Mouse-gray dudleya	//1B.3	Serpentine outcrops within chaparral, cismontane woodland, and valley and foothill grassland. Elevation: 90–440 meters Blooming period May–June.	Absent	No suitable habitat within the survey area. Not observed during appropriately timed surveys.
Dudleya blochmaniae ssp. blochmaniae	Blochman's dudleya	//1B.1	Shallow clays over serpentine or in open, rocky areas with little soil within coastal scrub, coastal bluff scrub, chaparral, and valley and foothill grassland. Elevation: 5–450 meters Blooming period: April–June	Absent	No suitable habitat within the survey area. Closest CNDDB occurrence record more than 5 miles away. Not observed during appropriately timed surveys.
Erigeron blochmaniae	Blochman's leafy daisy	//1B.2	Sand dunes and hills within coastal dunes and coastal scrub. Elevation: 3–45 meters Blooming period: July–August	Absent	No suitable habitat within the survey area. Closest CNDDB occurrence record more than 5 miles away. Not observed during appropriately timed surveys.

Appendix B: Regionally Occurring Special-Status Species, and Critical Habitat Within 10 Miles of the Survey Area

	Common	Status Federal/State/		Habitat: Present/	
Scientific Name	Name	Other†	General Habitat Description	Absent	Rationale
Eriodictyon altissimum	Indian Knob mountainbalm	FE/SE/1B.1	Ridges in open, disturbed areas within chaparral (maritime), cismontane woodland, and coastal scrub on Pismo sandstone. Elevation: 80–270 meters Blooming period: March–June	Absent	No suitable habitat within the survey area. Not observed during appropriately timed surveys.
Eryngium aristulatum var. hooveri	Hoover's button-celery	//1B.1	Alkaline depressions, vernal pools, roadside ditches, and other wet places near the coast. Elevation: 3–45 meters Blooming period: July–August	Absent	No suitable habitat within the survey area. Closest CNDDB occurrence record more than 5 miles away. Not observed during appropriately timed surveys.
Fritillaria viridea	San Benito fritillary	//1B.2	Serpentine slopes in chaparral. Elevation: 200–1525 meters Blooming period: March–May	Absent	No suitable habitat or elevation range within the survey area. Closest CNDDB occurrence record more than 5 miles away. Not observed within during appropriately timed surveys.
Horkelia cuneata var. puberula	Mesa horkelia	//1B.1	Sandy or gravelly sites within chaparral, cismontane woodland, and coastal scrub. Elevation: 70–810 meters Blooming period: February–September	Present	Suitable habitat within the survey area. Closest CNDDB occurrence record more than 5 miles away. Not observed during appropriately timed surveys.
Layia jonesii	Jones' layia	//1B.2	Clay soils and serpentine outcrops within chaparral and valley and foothill grassland. Elevation: 5–400 meters Blooming period March–May.	Absent	No suitable habitat within the survey area. Closest CNDDB occurrence record more than 5 miles away. Observed at local reference population, but not within survey area during appropriately timed surveys
Lupinus ludovicianus	San Luis Obispo County lupine	//1B.2	On limestone within open, grassy areas or oak woodland within the South Coast Ranges (San Luis Obispo County). Elevation: 50–500 meters Blooming period: April–July	Absent	No suitable habitat within the survey area. Closest CNDDB occurrence record more than 5 miles away. Not observed during appropriately timed surveys.
Monardella palmeri	Palmer's monardella	//1B.2	On serpentine within cismontane woodland and chaparral, often found associated with Sargent cypress forests. Elevation: 200–800 meters Blooming period: June–August	Absent	No suitable habitat or elevation range within the survey area. Closest CNDDB occurrence record more than 5 miles away. Not observed during appropriately timed surveys.

Appendix B: Regionally Occurring Special-Status Species, and Critical Habitat Within 10 Miles of the Survey Area

Scientific Name	Common Name	Status Federal/State/ Other†	General Habitat Description	Habitat: Present/ Absent	Rationale
Monardella sinuata ssp. sinuata	Southern curly-leaved monardella	//1B.2	Sandy soils within coastal dunes, coastal scrub, chaparral, and cismontane woodlands. Elevation: 0–300 meters Blooming period: May–July	Present	Suitable habitat within the survey area. Closest CNDDB occurrence record more than 5 miles away. Not observed during appropriately timed surveys.
Monardella undulata ssp. crispa	Crisp monardella	//1B.2	Borders of open, sand areas, usually adjacent to typical backdune scrub vegetation within coastal dunes and coastal scrub. Elevation: 10–120 meters Blooming period: May–September	Absent	No suitable habitat within the survey area. Closest CNDDB occurrence record more than 5 miles away. Not observed during appropriately timed surveys.
Monardella undulata ssp. undulata	San Luis Obispo monardella	//1B.2	Stabilized sand of the immediate coast within coastal dunes and coastal scrub. Elevation: 10–200 meters Blooming period May–September	Absent	No suitable habitat within the survey area. Closest CNDDB occurrence record more than 5 miles away. Not observed during appropriately timed surveys.
Monolopia gracilens	Woodland woollythreads	//1B.2	Grassy sites, in openings; and sandy to rocky soils within chaparral, valley and foothill grasslands, cismontane woodland, broadleafed upland forests, and north coast coniferous forest. Often seen on serpentine after burns but may have only weak affinity to serpentine. Elevation: 100–1,200 meters Blooming period: March–July	Present	Suitable habitat within the survey area. Not observed during appropriately timed surveys.
Nasturtium gambelii	Gambel's water cress	FE/ST/1B.1	Freshwater and brackish marshes, swamps, at the margins of lakes and along streams, in or just above the water level. Elevation: 5–330 meters Blooming period: April–September	Absent	No suitable habitat within the survey area. Closest CNDDB occurrence record more than 5 miles away. Not observed during appropriately timed surveys.
Nemacaulis denudata var. denudate	Coast woolly- heads	//1B.2	Coastal dunes and beaches. Elevation: 0–100 meters Blooming period: April–September	Absent	No suitable habitat within the survey area. Closest CNDDB occurrence record more than 5 miles away. Not observed during appropriately timed surveys.

Appendix B: Regionally Occurring Special-Status Species, and Critical Habitat Within 10 Miles of the Survey Area

Scientific Name	Common Name	Status Federal/State/ Other†	General Habitat Description	Habitat: Present/ Absent	Rationale
Poa diaboli	Diablo Canyon blue grass	//1B.2	Mesic sites on shale soils within chaparral cismontane woodland, coastal scrub, closed-cone coniferous forest. Elevation: 120–400 meters Blooming period: March–April	Present	Suitable habitat within the survey area. Not observed during appropriately timed surveys.
Sanicula maritima	Adobe sanicle	/SR/1B.1	Moist clay or ultramafic soils within meadows and seeps, valley and foothill grassland, chaparral, and coastal prairie. Elevation: 30–240 meters Blooming period: February–May.	Absent	No suitable habitat within the survey area. Closest CNDDB occurrence record more than 5 miles away. Not observed during appropriately timed surveys.
Scrophularia atrata	Black- flowered figwort	//1B.2	Sand, diatomaceous shales, and soils derived from other parent material around swales and in sand dunes within closed-cone coniferous forest, chaparral, coastal dunes, coastal scrub, and riparian scrub. Elevation: 10–500 meters Blooming period: April–July.	Present	Suitable habitat within the survey area. Not observed during appropriately timed surveys.
Senecio aphanactis	Chaparral ragwort	//2B.2	Alkaline flats and dry, rocky open areas within chaparral, cismontane woodland, and coastal scrub. Elevation: 15–800 meters Blooming period: February–May	Present	Species observed in California sagebrush scrub (coastal scrub) along the southern edge of survey area, but not in similar habitat within the approximate development envelope.
Streptanthus albidus ssp. peramoenus	Most beautiful jewelflower	//1B.2	Serpentine outcrops, ridges, and slopes within chaparral, valley and foothill grasslands, and cismontane woodlands. Elevation: 95–1,000 meters Blooming period: April–June	Absent	No suitable habitat within the survey area. Closest CNDDB occurrence record more than 5 miles away. Not observed during appropriately timed surveys.
Sulcaria isidiifera	Splitting yarn lichen	//1B.1	On branches of oaks and shrubs in old growth coastal chaparral scrub. Elevation: 20–30 meters Blooming period May–June.	Absent	No suitable habitat within the survey area. Closest CNDDB occurrence record more than 5 miles away. Not observed during surveys.

Appendix B: Regionally Occurring Special-Status Species, and Critical Habitat Within 10 Miles of the Survey Area

Scientific Name	Common Name	Status Federal/State/ Other†	General Habitat Description	Habitat: Present/ Absent	Rationale
Trifolium hydrophilum	Saline clover	//1B.2	Mesic, alkaline sites within marshes and swamps, valley and foothill grassland, and vernal pools. Elevation: 0–300 meters Blooming period April–June	Absent	No suitable habitat within the survey area. Closest CNDDB occurrence record more than 5 miles away. Not observed during appropriately timed surveys.
ANIMALS					
Insects					
Danaus plexippus	Monarch butterfly	//	Roosts located in wind-protected tree groves (eucalyptus, Monterey pine, cypress), with nectar and water sources nearby. Winter roost sites extend along the coast from northern Mendocino to Baja California, Mexico.	Absent	An individual monarch butterfly was observed flying over the survey area. Although individual trees preferred by monarchs are within the survey area, there are no areas suitable for roosting within the survey area.
Crustaceans					
Branchinecta lynchi	Vernal pool fairy shrimp	FT//	Vernal pools and grasslands where they inhabit small, clear-water sandstone-depression pools and grassed swale, earth slump, or basalt-flow depression pools.	Absent	No suitable habitat within the survey area. Closest CNDDB occurrence record more than 5 miles away. Not observed during surveys.
Mollusks					
Helminthoglypta walkeriana	Morro shoulderband (=banded dune) snail	FE//	Restricted to the coastal strand in the immediate vicinity of Morro Bay. Usually found in moist areas under bushes or vegetative duff in coastal dune and scrub communities and maritime chaparral. Associated with <i>Ericameria</i> , <i>Eriogonum</i> , <i>Lupinus</i> , <i>Salvia</i> , and iceplant.	Absent	No suitable habitat within the survey area. Closest CNDDB occurrence record more than 5 miles away. Not observed during surveys.
Fish		777 / /88 8	[a		T
Eucyclogobius newberryi	Tidewater goby	FE//SSC	Shallow brackish lagoons and low-gradient stream reaches with aquatic vegetation and areas of open bottom. Most common in the upstream portions of lagoons with barrier beaches. Generally not found in lagoons with open mouths and strong tidal flow. Favors low salinity, generally less than 10 parts per thousand.	Absent	No aquatic or suitable habitat within the survey area. However, suitable habitat (also USFWS-Designated Re-Proposed Critical Habitat) occurs in San Luis Obispo Creek just east of the survey area. Not observed during surveys.

Appendix B: Regionally Occurring Special-Status Species, and Critical Habitat Within 10 Miles of the Survey Area

	Common	Status Federal/State/		Habitat: Present/	
Scientific Name	Name	Other†	General Habitat Description	Absent	Rationale
Oncorhynchus mykiss irideus	Steelhead – south/central California coast DPS	FT//SSC	Coastal rivers and streams with cold water and deep (3 feet or greater) pools and runs; for spawning requires clean, silt-free gravel (0.5–5 inches) beds, with clear-flowing water and shaded stream reaches. Spawning adults occur during winter high water. Adults are wide-ranging in offshore and inshore pelagic marine waters.	Absent	No aquatic or suitable habitat suitable habitat within the survey area. However, suitable habitat (also USFWS-Designated Final Critical Habitat) occurs in San Luis Obispo Creek just east of the survey area. Not observed during surveys.
Amphibians	I =			T _	
Rana boylii	Foothill yellow-legged frog	//SSC	Partly shaded, shallow streams and riffles with a rocky substrate in lowlands, foothills, and mountains. Needs at least some cobblesized substrate for egg laying.	Present	Marginally suitable habitat within the Wild Cherry Canyon portion of the survey area. Closest CNDDB occurrence record more than 5 miles away. Not observed during surveys.
Rana draytonii	California red- legged frog	FT//SSC	Creeks, ponds, and marshes. Prefers aquatic habitat with deep (2 feet or deeper) areas with undercut banks, emergent aquatic vegetation, and bank cover. Does not occur in salt marshes or wetland with brackish water.	Present	Aquatic or suitable habitat within the survey area (Wild Cherry Canyon), but not the approximate development envelope. Suitable habitat and occurrence records occur in San Luis Obispo Creek just east of the survey area. A Habitat Assessment was conducted within the survey area (focusing on Wild Cherry Canyon area). Majority of survey area (and approximate development envelope) is not suitable habitat, but may be temporarily used by dispersing adults. Species was not observed during surveys.
Taricha torosa	Coast Range newt	//SSC	Coastal drainages from Mendocino County to San Diego County. Lives in terrestrial habitats and will migrate over 1 kilometer to breed in ponds, reservoirs, and slow-moving streams.	Present	Suitable habitat within the Wild Cherry Canyon portion of the survey area. Closest CNDDB occurrence record more than 5 miles away. Not observed during surveys.

Appendix B: Regionally Occurring Special-Status Species, and Critical Habitat Within 10 Miles of the Survey Area

Scientific Name	Common Name	Status Federal/State/ Other†	General Habitat Description	Habitat: Present/ Absent	Rationale
Reptiles	DI 11 1	/ /000			
Anniella pulchra nigra	Black legless lizard	//SSC	Sandy soil, leaf litter/dunes within beach dunes and chaparral where bush lupine and mock heather are often dominant plants. Moist soil and deep humus are important habitat elements.	Absent	Marginally suitable habitat but not suitable conditions (soils are too dry and compact) within scrub and woodland habitats within the survey area. Closest CNDDB occurrence record more than 5 miles away. Not observed during surveys.
Anniella pulchra pulchara	Silvery legless lizard	//SSC	Moist loose loamy soil with plant cover and under leaf litter. Found in beach dunes, chaparral, foothill woodlands, desert scrub, sandy washes, and stream terraces.	Absent	Marginally suitable habitat but not suitable conditions (soils are too dry and compact) within scrub and woodland habitats within the survey area. Closest CNDDB occurrence record more than 5 miles away. Not observed during surveys.
Emys marmorata	Western pond turtle	//SSC	Occurs in a wide variety of freshwater habitats with deep water, including slow-flowing pools of rivers and streams, ponds, and marshes. Prefers aquatic habitats with a muddy or sand bottom, but also occurs in areas with a rocky or cobble bottom. Generally most common in areas with abundant basking habitat such as fallen trees. Must have access to upland areas with friable soils for egg laying.	Present	Suitable habitat within the Wild Cherry Canyon portion of the survey area. Not observed during surveys.
Phrynosoma blainvillii	coast horned lizard	//SSC	Frequents a wide variety of habitats, most common in lowlands along sandy washes with scattered low bushes. Habitat types include chaparral, cismontane woodland, coastal bluff scrub, coastal scrub, desert washes, pinon and juniper woodlands, riparian scrub, riparian woodlands, and valley and foothill grasslands.	Absent	Suitable habitat but not suitable conditions (soils are too dry and compact) within scrub and grassland habitats within the survey area. Closest CNDDB occurrence record more than 5 miles away. Not observed during surveys. Harvester ants, the species' primary food source, were also not observed within the survey area.

Appendix B: Regionally Occurring Special-Status Species, and Critical Habitat Within 10 Miles of the Survey Area

	C	Status		Habitat:	
Scientific Name	Common	Federal/State/	Company Hobitat Description	Present/ Absent	Rationale
	Name	Other†	General Habitat Description	Absent	Kauonaie
Birds Charadrius alexandrinus nivosus	Western snowy plover	FT//SSC	Sandy beaches, salt pond levees, and shores of large alkali lakes. Needs sandy, gravelly, or friable soils for nesting.	Absent	No suitable nesting or foraging habitat within the survey area. Closest CNDDB occurrence record more than 5 miles away. Not observed during surveys.
Coccyzus americanus occidentalis	Western yellow-billed cuckoo	FT/SE/	Riparian forest nester, along the broad, lower flood-bottoms of larger river systems.	Absent	No suitable nesting or foraging habitat within the survey area. Riparian forest of San Luis Obispo Creek (occurrence record location) is well outside the survey area. Not observed during surveys.
Elanus leucurus	White-tailed kite	//FP	Forages over grasslands, dry areas of marshes, road verges, and other open habitats. Nests in isolated trees and shrubs in grasslands, pasturelands and savannahs.	Present	Suitable foraging habitat within scrub and grassland habitats within the survey area, but not much suitable nesting habitat. Closest CNDDB occurrence record more than 5 miles away. Not observed during surveys.
Falco peregrinus anatum	American peregrine falcon	D/D/FP	Inhabits open areas of grasslands, scrublands, woodlands, forests, and wetlands. Commonly found along rocky coastlines with cliffs for nesting. Also nests on large rock outcrops and buildings.	Present	Suitable foraging habitat within the survey area, but no suitable nesting habitat. No CNDDB occurrence records within 10 miles away of the survey area. Not observed during surveys; however, personal observations on several occasions within 1 mile of the survey area.
Lanius ludovicianus	loggerhead shrike	//SSC	Prefers open country for hunting, with perches for scanning, and fairly dense shrubs and brush for nesting within broken pinyon-juniper, Joshua tree, and riparian woodlands; savannahs; desert oases; scrub, and washes.	Present	Suitable foraging habitat within scrub and grassland habitats within the survey area, but marginally suitable nesting habitat. Closest CNDDB occurrence record more than 5 miles away. Not observed during surveys.
Mammals					
Antrozous pallidus	Pallid bat	//SSC	Deserts, grasslands, shrublands, woodlands, and forests. Most common in open, dry habitats with rocky areas for roosting. Very sensitive to disturbance of roosting sites.	Present	Suitable foraging habitat within the survey area, but no suitable roosting habitat. Closest CNDDB occurrence record more than 5 miles away. Not observed during surveys.

Appendix B: Regionally Occurring Special-Status Species, and Critical Habitat Within 10 Miles of the Survey Area

Scientific Name	Common Name	Status Federal/State/ Other†	General Habitat Description	Habitat: Present/ Absent	Rationale
Corynorhinus townsendii	Townsend's big-eared bat	/SCT/SSC	Most common in mesic sites in a wide variety of habitats throughout California. Roosts in the open, hanging from walls and ceilings in caves, mines, or abandoned buildings. Extremely sensitive to human disturbance.	Present	Suitable foraging habitat within the survey area, but no suitable roosting habitat. Closest CNDDB occurrence record more than 5 miles away. Not observed during surveys.
Dipodomys heermanni morroensis	Morro Bay kangaroo rat	FE/SE/FP	Coastal scrub on the south side of Morro Bay. Needs sandy soil, but not active dunes; prefers early seral stages.	Absent	Coastal scrub habitat present, but not preferred sandy substrate. Survey area is beyond known range of species, which is considered extinct by some. No kangaroo rat burrows observed during surveys.
Eumops perotis californicus	Western mastiff bat	//SSC	Many open, semi-arid to arid habitats, including conifer and deciduous woodlands, coastal scrub, grasslands, and chaparral. Roosts in cliff face crevices, high buildings, trees, and tunnels.	Present	Suitable foraging habitat within the survey area, but no suitable roosting habitat. Closest CNDDB occurrence record more than 5 miles away. Not observed during surveys.
Neotoma lepida intermedia [Neotoma bryanti]	San Diego desert woodrat	//SSC	Coastal scrub of Central and Southern California. Moderate to dense canopies preferred. Particularly abundant in rock outcrops and rocky cliffs and slopes.	Absent	Marginally suitable habitat present, but no rocky outcrops, cliffs, or slopes. A woodrat midden, likely belonging to <i>Neotoma macrotis</i> , was observed in coast live oak woodland. This midden is not anticipated to be removed for the project. Closest CNDDB occurrence record more than 5 miles away. Not observed during surveys.
Taxidea taxus	American Badger	//SSC	Open undeveloped country supporting grasslands, open woodlands, deserts, and valleys with abundant populations of prey (e.g., ground squirrels, pocket gophers, voles).	Present	Suitable habitat present, but no badger burrows observed during surveys. Closest CNDDB occurrence record more than 5 miles away. Not observed during surveys.

Appendix B: Regionally Occurring Special-Status Species, and Critical Habitat Within 10 Miles of the Survey Area

Scientific Name	Common Name	Status Federal/State/ Other†	General Habitat Description	Habitat: Present/ Absent	Rationale
Natural Communities					
Central Dune Scrub			Restricted to coastal areas with stabilized back dunes, slopes, ridges, and flats. Vegetation consists of shrubs, subshrubs, and herbs less than 1 meter tall. Indicator species include <i>Lupinus chamissonis</i> .	Absent	This community was not observed during the surveys.
Central Foredunes			Adjacent to shoreline with harsh environmental conditions such as strong, salt-laden breezes and salt water inundation. Characterized by plants that are prostrate; with deep taproots; fleshy roots, stems, and leaves; and leaves covered with thick mats of gray hairs. Often referred to as pioneer dune community or coastal strand	Absent	This community was not observed during the surveys.
Central Maritime Chaparral			Associated with well-drained/dry soils. Exposed upland location with moderate to high cover. Typically dominated by Arctostaphylos species that develop into dense patches of vegetation.	Absent	This community was not observed, and no <i>Arctostaphylos</i> species were identified on site.
Coastal and Valley Freshwater Marsh			Dominated by perennial, emergent, and tall monocots that often form closed canopies. Tend to be <i>Typha</i> dominated and permanently flooded with fresh water which results in deep peaty soils.	Absent	This community was not observed during the surveys.
Serpentine Bunchgrass			Associated with serpentine soils. Vegetation dominated by bunches of <i>Stipa pulchra</i> with other natives and introduced annuals. Often associated with ridgelines, slopes, and rock outcrops.	Absent	This community was not observed. Although <i>Stipa pulchra</i> was identified within the survey area, serpentine soils were not.

Appendix B: Regionally Occurring Special-Status Species, and Critical Habitat Within 10 Miles of the Survey Area

Scientific Name	Common Name	Status Federal/State/ Other†	General Habitat Description	Habitat: Present/ Absent	Rationale
Valley Needlegrass Grassland			Associated with fine textured/clay soils or moist, waterlogged soils. Vegetation dominated by bunches of <i>Stipa pulchra</i> with other natives and introduced annuals. Often associated with oak woodlands.	Absent	This community was not observed. Although <i>Stipa pulchra</i> was identified within the survey area, it does not occur in relatively high enough quantities to warrant membership for valley needlegrass grassland.

† Status:

Federal Endangered (FE)

Federal Threatened (FT)

Federal/State Delisted (D)

State Endangered (SE)

State Threatened (ST)

California Rare Plant Rank (1B, 2B)

1B = Rare, threatened or endangered in CA and elsewhere

2B = Rare, threatened or endangered in CA, but more common elsewhere

.1 =seriously endangered; .2 =fairly endangered; .3 =not very endangered

State Rare (SR) (plants)

California Species of Special Concern (SSC) (animal)

California Fully Protected (FP) (animal)

DPS = Distinct Population Segment

USFWS = United States Fish and Wildlife Service

APPENDIX C FLORAL AND FAUNAL COMPENDIA

Non-Vascular and Vascular Plant Species Observed

The following non-vascular and vascular plant species were observed in the specified survey area by LSA biologists on January 28, April 23 and 24, May 11, and July 29, 2015.

* Introduced species not native to California or the survey area NCN = No common name

Scientific Name	Common Name			
LICHENS				
Acorospora contigua	NCN			
Caloplaca sp.	NCN			
Cladonia fimbriata	NCN			
Evernia prunastri	NCN			
Flavoparmelia caperata	NCN			
Flavoparmelia sp.	NCN			
Lecanora sp.	NCN			
Lecidea sp.	NCN			
Lepraria sp.	NCN			
Niebla cephalota	NCN			
Ochrolechia sp.	NCN			
Parmotrema perlatum	NCN			
Parmotrema dilatatum	NCN			
Peltula euploca	NCN			
Ramalina leptocarpha	NCN			
Ramalina menziesii	NCN			
Ramalina subleptocarpha	NCN			
Ramalina dilacerata	NCN			
FERNS				
Dryopteridaceae	Wood Fern Family			
Dryopteris arguta	Coastal wood fern			
Pteridaceae	Laurel Family			
Pellaea mucronata var. mucronata	Bird's foot cliff-brake			
Pentagramma triangularis ssp. triangularis	Goldenback fern			
GYMNOSPERMS				
Cupressaceae	Cypress Family			
Hesperocyparis macrocarpa*	Monterey cypress (landscaped)			
Pinaceae	Pine Family			
Pinus sp.*	Pine (landscaped)			
EUDICOTS				
Adoxaceae	Muskroot Family			
Sambucus nigra ssp. caerulea	Blue elderberry			
Aizoaceae	Iceplant Family			
Carpobrotus edulis*	Hottentot-fig			
Anacardiaceae	Sumac Family			
Schinus molle*	Peruvian pepper tree			
Toxicodendron diversilobum	Poison oak			

Scientific Name	Common Name		
Apiaceae	Carrot Family		
Anthriscus caucalis*	Bur chervil		
Conium maculatum*	Poison hemlock		
Foeniculum vulgare*	Sweet fennel		
Sanicula arguta	Sharp-toothed sanicle		
Sanicula crassicaulis	Pacific sanicle		
Asclepiadaceae	Milkweed Family		
Asclepias fascicularis	Narrow-leaf milkweed		
Asteraceae	Sunflower Family		
Ageratina adenophora*	Sticky snakeroot		
Ambrosia psilostachya	Western ragweed		
Artemisia californica	California sagebrush		
y .			
Baccharis pilularis	Coyote brush Italian thistle		
Carduus pycnocephalus* Centaurea melitensis*			
	Tocalote		
Corethrogyne filaginifolia var. californica	California aster		
Erigeron karvinskianus*	Santa Barbara daisy		
Eriophyllum confertiflorum var. confertiflorum	Golden yarrow		
Gamochaeta ustulata	Featherweed		
Hedypnois cretica*	Crete hedypnois		
Heterotheca grandiflora	Telegraph weed		
Helminthotheca echiodes*	Bristly ox-tongue		
Hypochaeris glabra*	Smooth cat's-ear		
Isocoma menziesii var. vernonioides	Coastal goldenbush		
Lactuca serriola*	Prickly lettuce		
Logfia gallica*	Narrowleaf cottonrose		
Madia sativa	Coast tarweed		
Matricaria discoidea*	Pineapple weed		
Osteospermum sp.*	African daisy		
Pseudognaphalium biolettii	Bicolored cudweed		
Pseudognaphalium californicum	California everlasting		
Pseudognaphalium luteoalbum*	Jersey cudweed		
Senecio aphanactis	Chaparral ragwort		
Senecio vulgaris*	Common groundsel		
Silybum marianum*	Milk thistle		
Solidago velutina ssp. californica	Oreja de liebre		
Sonchus asper ssp. asper*	Prickly sow thistle		
Stephanomeria virgata ssp. virgata	Tall wreath-plant		
Taraxacum officinale*	Common dandelion		
Boraginaceae	Mustard Family		
Amsinckia menziesii var. intermedia	Common fiddleneck		
Pholistoma auritum var. auritum	Fiesta flower		
Brassicaceae	Mustard Family		
Brassica nigra*	Black mustard		
Hirschfeldia incana*	Shortpod mustard		
Lepidium nitidum var. nitidum	Shining peppergrass		
	Oriental hedge mustard		
Sisymbrium orientale*			
Cactaceae	Cactus Family		
Opuntia ficus-indica*	Mission prickly-pear		

Scientific Name	Common Name		
Caprifoliaceae	Honeysuckle Family		
Lonicera japonica*	Japanese honeysuckle		
Caryophyllaceae	Pink Family		
Cerastium glomeratum	Mouse-ear chickweed		
Silene gallica*	Windmill pink		
Spergularia macrotheca var. macotheca	Sticky sandspurry		
Spergularia rubra*	Red sandspurry		
Stellaria media *	Common chickweed		
Chenopodiaceae	Goosefoot Family		
Atriplex leucophylla	Beach saltbush		
Atriplex semibaccata*	Australian saltbush		
Atriplex watsonii	Watson's saltbush		
Chenopodium album*	Lamb's quarters		
Chenopodium macrospermum*	Largeseed goosefoot		
Chenopodium murale*	Nettle-leaved goosefoot		
Convolvulaceae	Morning-Glory Family		
Calystegia macrostegia ssp. cyclostegia	Coast morning-glory		
Cucurbitaceae	Spurge Family		
Marah fabacea	California man-root		
Dipsacaceae	Teasel Family		
Dipsacus sativus*	Teasel		
Euphorbiaceae	Spurge Family		
Croton setigerus	Doveweed		
Euphorbia peplus*	Petty spurge		
Fabaceae	Legume Family		
Acmispon glaber	Deerweed		
Acmispon strigosus	Bishop lotus		
Lupinus bicolor	Miniature lupine		
Lupinus hirsutissimus	Stinging lupine		
Lupinus succulentus	Arroyo lupine		
Lupinus truncatus	Collar lupine		
Medicago polymorpha*	Bur-clover		
Melilotus indicus*	Sourclover		
Senna multiglandulosa*	Glandular cassia		
Trifolium hirtum*	Rose clover		
Vicia villosa*	Winter vetch		
Fagaceae	Beech Family		
Quercus agrifolia var. agrifolia	Coast live oak		
Geraniaceae	Geranium Family		
Erodium botrys*	Long-beaked filaree		
Erodium cicutarium*	Redstem filaree		
Erodium moschatum*	Whitestem filaree		
Geranium dissectum*	Cutleaf geranium		
Lamiaceae	Mint Family		
Marrubium vulgare*	Horehound		
Salvia sp.*	Sage (landscaped)		
Salvia mellifera	Black sage		
Salvia spathacea	Hummingbird sage		

Scientific Name	Common Name		
Malvaceae	Mallow Family		
Malva parviflora*	Cheeseweed		
Montiaceae	Miner's Lettuce Family		
Calandrinia ciliata	Red maids		
Claytonia perfoliata var. perfoliata	Miner's lettuce		
Myrsinaceae	Myrsine Family		
Lysimachia arvensis*	Scarlet pimpernel		
Myrtaceae	Myrtle Family		
Callistemon sp.*	Bottlebrush		
Oleaceae	Olive Family		
Fraxinus sp.*	Ash		
Onagraceae	Evening-primrose Family		
Epilobium brachycarpum	Autumn willowherb		
Oxalidaceae	Oxalis Family		
Oxalis pes-caprae	Bermuda buttercup		
Papaveraceae	Poppy Family		
Eschscholzia californica	California poppy		
Phyrmaceae	Lopseed Family		
Mimulus aurantiacus var. aurantiacus	Bush monkey flower		
Plantaginaceae	Plantain Family		
Plantago erecta	Foothill plantain		
Plantago lanceolata*	English plantain		
Polygonaceae	Buckwheat Family		
Eriogonum fasciculatum	California buckwheat		
Eriogonum jascicultum Eriogonum parvifolium	Seacliff wild buckwheat		
Polygonum aviculare ssp. depressum*	Prostrate knotweed		
Rumex acetosella*	Sheep sorrel		
Rumex crispus*	Curly dock		
Rumex erispus Rumex pulcher*	Fiddle dock		
Ranunculaceae	Buttercup Family		
Thalictrum fendleri var. polycarpum	Common meadow-rue		
Rhamnaceae	Buckthorn Family		
Frangula californica ssp. californica	California coffeeberry		
Rhamnus crocea	Spiny redberry		
Rosaceae	Rose Family		
Heteromeles arbutifolia	Toyon		
Rosa californica	California wild rose		
Rubus ursinus	California blackberry		
Rubiaceae	Madder Family		
Galium aparine	Common bedstraw		
Galium aparine Galium porrigens var. porrigens	Graceful bedstraw		
Salicaceae	Willow Family		
Salix lasiolepis	Arroyo willow		
Scrophulariaceae	Figwort Family		
Myoporum laetum*	Ngaio tree		
Solanaceae	Nightshade Family		
	Tree tobacco		
Nicotiana glauca* Solanum douglasii	Douglas' nightshade		
	Elm Family		
Ulmaceae	· ·		
Ulmus pumila*	Siberian elm		

Scientific Name	Common Name		
Urticaceae	Nettle Family		
Urtica dioica ssp. holosericea	Hoary nettle		
Verbenaceae	Vervain Family		
Verbena lasiostachys	Western verbena		
Viscaceae	Mistletoe Family		
Phoradendron serotinum ssp. tomentosum	Oak mistletoe		
MONOCOTS			
Agavaceae	Century Plant Family		
Agave americana*	American century plant		
Arecaceae	Palm Family		
Syagrus romanzoffiana*	Queen palm		
Asphodelaceae	Asphodel Family		
Asphodelus fistulosus*	Onionweed		
Juncaceae	Rush Family		
Juncus patens	Spreading rush		
Poaceae	Grass Family		
Avena barbata*	Slender wild oat		
Avena fatua*	Common wild oat		
Brachypodium distachyon*	Purple false brome		
Bromus carinatus*	California brome		
Bromus diandrus*	Ripgut grass		
Bromus hordeaceus*	Soft chess		
Bromus madritensis ssp. rubens*	Red brome		
Cynodon dactylon*	Bermuda grass		
Distichlis spicata*	Salt grass		
Festuca myuros*	Rat's tail fescue		
Festuca perrenis*	Pernneial ryegrass		
Hordeum brachyantherum ssp.	Northern barley		
brachyantherum*			
Hordeum marinum*	Seaside barley		
Hordeum murinum*	Foxtail barley		
Lamarckia aurea*	Goldentop		
Leymus condensatus	Giant wild-rye		
Melica imperfecta	Small-flowered melic		
Stipa pulchra	Purple needlegrass		
Themidaceae	Brodiaea Family		
Dichelostemma capitatum ssp. capitatum	Wild hyacinth		

Animal Species Detected

The following list of conspicuous aerial insect (e.g., butterflies), amphibian, reptile, bird, and mammal species were seen, heard, or identified by the presence of tracks, scat, or other signs in the specified survey area by LSA biologists on January 28, April 23 and 24, May 11, and July 29, 2015.

*Introduced species not native to California

Common Name	Scientific Name		
Invertebrates			
Monarch butterfly	Danaus plexippus		
Amphibians			
Sierra tree frog	Pseudacris sierra		
Reptiles			
California alligator lizard	Elgaria multicarinata multicarinata		
Coast Range fence lizard	Sceloporus occidentalis bocourtii		
Birds			
Canada goose	Branta canadensis		
Mallard	Anas platyrhynchos		
California quail	Callipepla californica		
Double-crested cormorant	Phalacrocorax auritus		
Great blue heron	Ardea herodias		
Great egret	Ardea alba		
Turkey vulture	Cathartes aura		
Osprey	Pandion haliaetus		
Red-tailed hawk	Buteo jamaicensis		
American kestrel	Falco sparverius		
Western gull	Larus occidentalis		
Mourning dove	Zenaida macroura		
Greater roadrunner	Geococcyx californianus		
Allen's hummingbird	Selasphorus sasin		
Anna's hummingbird	Calypte anna		
Acorn woodpecker	Melanerpes formicivorus		
Nuttall's woodpecker	Picoides nuttallii		
Ash-throated flycatcher	Myiarchus cinerascens		
Black phoebe	Sayornis nigricans		
Pacific slope flycatcher	Empidonax difficilis		
Say's phoebe	Sayornis saya		
Western kingbird	Tyrannus verticalis		
Hutton's vireo	Vireo huttoni		
American crow	Corvus brachyrhynchos		
Western scrub jay	Aphelocoma californica		
Barn swallow	Hirundo rustica		
Cliff swallow	Petrochelidon pyrrhonota		
Oak titmouse	Baeolophus inornatus		
Bushtit	Psaltriparus minimus		
Bewick's wren	Thryomanes bewickii		

Common Name	Scientific Name		
House wren	Troglodytes aedon		
Blue-gray gnatcatcher	Polioptila caerulea		
Wrentit	Chamaea fasciata		
Western bluebird	Sialia mexicana		
Hermit thrush	Catharus guttatus		
American robin	Turdus migratorius		
Varied thrush	Ixoreus naevius		
California thrasher	Toxostoma redivivum		
European starling*	Sturnus vulgaris		
Cedar waxwing	Bombycilla cedrorum		
Orange-crowned warbler	Vermivora celata		
Yellow-rumped warbler	Setophaga coronata		
Spotted towhee	Pipilo maculatus		
California towhee	Melozone crissalis		
Golden-crowned sparrow	Zonotrichia atricapilla		
Lark sparrow	Chondestes grammacus		
Song sparrow	Melospiza melodia		
White-crowned sparrow	Zonotrichia leucophrys		
Dark-eyed junco	Junco hyemalis		
Brewer's blackbird	Euphagus cyanocephalus		
Red-winged blackbird	Agelaius phoeniceus		
Hooded oriole	Icterus cucullatus		
House finch	Carpodacus mexicanus		
Lesser goldfinch	Carduelis psaltria		
American goldfinch	Carduelis tristis		
Mammals			
California ground squirrel	Spermophilus beecheyi		
Botta's pocket gopher	Thomomys bottae		
California vole	Microtus californicus		
Dusky-footed woodrat	Neotoma fuscipes		
Audubon's cottontail	Sylvilagus audubonii		
Coyote	Canis latrans		
Mule deer	Odocoileus hemionus		

APPENDIX D CNDDB ONLINE FIELD SURVEY FORM REPORT

CNDDB Online Field Survey Form Report



California Natural Diversity Database Department of Fish and Wildlife 1416 9th Street, Suite 1266 Sacramento, CA 95814 Fax: 916.324.0475

E STATE OF FISH & MIZE FOR MANAGEMENT OF FISH & MIZE FOR MANAGEMEN

Source code	WIL15F0011
Quad code	3512026
Occ. no	
EO index no.	
Map index no	·

Email: cnddb@wildlife.ca.gov www.dfg.ca.gov/biogeodata/cnddb/

This data has been reported to the CNDDB, but may not have been evaluated by the CNDDB staff

This data has been repor	ted to the CNDDB, but his	ay not have been evaluated by	L CINDED Stail	
Scientific name: Sene	cio aphanactis		Common na	ame: chaparral ragwort
Date of field work: 0)5-11-2015			
Comment about fiel	d work date(s):			
Observer: Matthew	Willis			
Affiliation:				
Address: 285 South	ո St , San Luis Obisբ	oo, CA 93401		
Email: matthew.willi	s@lsa-assoc.com			
Phone: (805) 782-0	745			
Other observers: Ti	mothy Milliken			
How identified:				
Keyed in: Jepson M	lanual			
Compared w/ speci	men at:			
Compared w/ image	e in:			
By another person:	Timothy Milliken			
Other: Confirmed by	y Dr. David Keil			
Identification explar	nation:			
Identification confid	ence: Very confiden	it		
Species found: Yes				
Total no. individuals	: 30-40			
Collection? Yes	Collection	n no.: Matthew Willis		
	Museum	/Herbarium: Hoover He	rbarium	
Plant Information				
Phenology:	100 %	90 %	10 %	
_	vegetative	flowering	fruiting	_
Site Information				
-				

Habitat description: Shale soil within California sagebrush scrub along top of coastal bluff. Associated with Isocoma menziesii, Artemisia californica, Acmispon glaber, Bromus spp., Brachypodium distachyon, Festuca perrenis.

Slope: 5 to 10% Land owner/manager: Private

Aspect: south

Site condition + population viability: Good

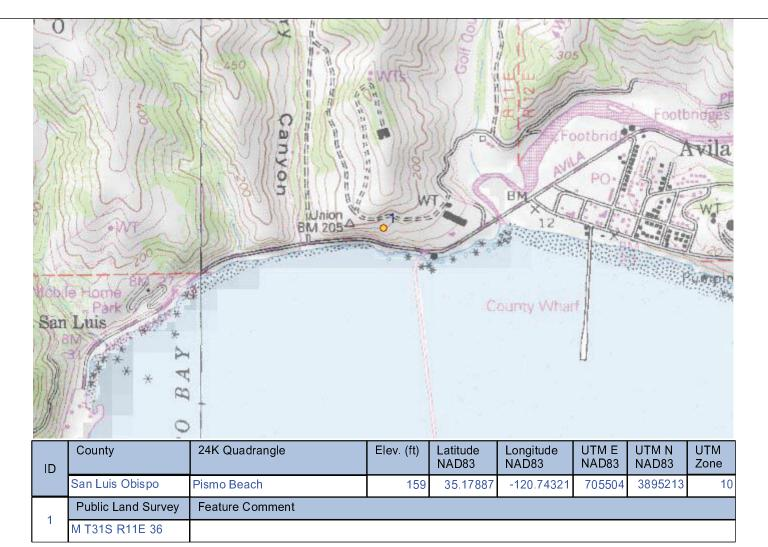
Immediate & surrounding land use: Undeveloped rangeland adjacent to major roadway and hotel development

Visible disturbances: Some grazing

Threats: Development, grazing, erosion

General comments:

Image URL: https://nrm.dfg.ca.gov/fieldSurvey/File.ashx?id=1819



The mapped feature is accurate within: 5 m

Source of mapped feature: CNDDB online filed survey tool

Mapping notes: On top of coastal bluff

Location/directions comments:

Attachment(s): Senecio_aphanactis.pdf; IMG_4615.JPG; IMG_4625.JPG, Photo of setting and habitat. Plant in

foreground.

APPENDIX E TREE INVENTORY REPORT



BERKELEY
CARLSBAD
FRESNO
IRVINE
LOS ANGELES
PALM SPRINGS
POINT RICHMOND
RIVERSIDE
ROSEVILLE
SAN LUIS OBISPO

Original: September 16, 2015 Updated: March 7, 2018

T.J. Gamble
Senior Vice President
SCM Avila Beach Partners, LLC
115 W. Canon Perdido Street
Santa Barbara, California 93101

Subject: The Cottages at Point San Luis Project: Tree Inventory Report

Dear Mr. Gamble:

This tree inventory report provides the results of a survey of trees associated with the proposed Cottages at Point San Luis Project (proposed project), including trees along all roads leading to the project site (survey area). This report has been updated to include an impact analysis relevant to the latest site plan dated February 2018.

BACKGROUND

The proposed project is located on top of the bluffs north of Avila Beach Road, with access from Ana Bay Road to the east and Wild Cherry Canyon Road to the west (Figure 1; all figures are presented in Attachment A). Ana Bay Road intersects with Avila Beach Road and would provide site access near the existing San Luis Bay Inn. Wild Cherry Canyon Road was initially studied as a secondary access route to the proposed development and the trees located along this route are presented in this report; however, this route is no longer part of the proposed project and current site plans do not include any improvements in this area. As such, the majority of the trees presented in this report would not be directly affected by the proposed project. The project site is currently accessed via a gravel road off of Ana Bay Road. This road will provide access to the proposed project and will be widened to meet San Luis Obispo County (County) Public Works and Fire Department standards.

This tree inventory plan was prepared in order to satisfy Measure G of the County's Master Development Plan Amendment. LSA also referenced provisions and policies of the County's Site Development Standards for trees (Ordinance), the California Fire Code (CFC) and CAL FIRE's San

¹ As identified in SWCA's letter to Ryan Hostetter, County of San Luis Obispo; subject: Preliminary Application Review, Seaside Garden Cottages Project; dated: August 19, 2013.

² County of San Luis Obispo Coastal Zone Land Use Ordinance, Title 23 of the County Code; Chapter 5 – Site Development Standards – Tree Removal (§23.05.060), Tree Removal Permit Required (§23.05.062), and Tree Removal Standards (§23.05.064).

³ Section 503.2.1 of the California Fire Code.

Luis Obispo County Fire Department's Standard 4: Access Roads and Driveways⁴ (County fire regulations).

The tree survey included all trees within the approximate development envelope (building envelope) and a 100-foot corridor (50 feet on either side of the centerline) of the access roads as indicated by the black line on Figure 2. While not identifying the extent of specific impacts to any particular tree, the tree inventory report identifies general areas where individual trees may need to be trimmed and/or protected based on assumed impacts to maintain fire apparatus clearance, road maintenance, and the construction limits of the proposed project.

METHODS

LSA certified arborist, Timothy Milliken (International Society of Arboriculture Certification #WE5539A), conducted the tree survey on May 25, 2015. Trees were mapped and assessed in the field. The County fire regulations provided the parameters upon which to categorize trees that may need trimming or removal. A summary of tree data is presented in Table A. The individual surveyed trees were assigned a number and mapped on an aerial photo of the site (Figure 3). Detailed tree data recorded in the field are presented in Attachment B.

Tree Assessment

Trees were assessed individually in the field. The stand of coast live oak woodland located near the southeastern edge of the building envelope was identified as a collective resource and trees were not assessed individually. Trees within the eastern access road portion of the survey area (access road) were individually assessed according to species, trunk diameter at breast height (DBH; in inches as measured 4.5 feet above natural grade), and condition. If an individual tree had multiple trunks, the diameters of all the trunks were totaled. The health and structural condition of each tree was classified as follows:

- Good Trees observed to be in good health and structure, with no outward sign of rot or disease, and may have potential for longevity on site;
- Fair Trees observed to be in moderate health and/or have structural defects that can be corrected with proper tree care; or
- Poor Trees observed to be in declining health or with significant structural defects that cannot be mitigated. Trees in this category are expected to continue to decline.

Tree Ordinance

The tree ordinance lists the conditions upon which a tree removal permit might be required. Information collected during the tree assessment is sufficient to determine the need for a tree removal permit. All trees over 6 inches in DBH within 50 feet of proposed grading were included in the inventory. Although no trees were tagged or otherwise marked in the field, each tree's location

⁴ Standard 4 amends section 503.2.1 with additional County requirements that access roads shall: have a minimum road width of 24 feet, and provide a 10 foot fuel modification zone on each side of the road (road width + 10 feet on each side of the road).

is indicated on the tree map (Figure 3). Note that only trees numbered 149 through 167 (shown on sheet 3D) are located near the proposed disturbance limits.

County Fire Regulations

Trees adjacent to the access road were assessed for fire apparatus clearance per the dimensions provided in the County fire regulations (unobstructed vertical clearance of not less than 13 feet 6 inches and a minimum access road width of 24 feet with a 10 foot fuel modification zone on each side of the road). During this assessment, the arborist visually estimated the horizontal and vertical clearance of trees and their branches from the edges of the access road within the tree survey area. The results of this assessment provide the general location of trees that may need to be trimmed or removed in order to achieve the clearance mandated by County fire regulations.

RESULTS

A total of 169 trees were surveyed along the access roads representing four native species as summarized in Table A and depicted on Figure 3. In addition to the trees along the access roads, a small stand of mature coast live oak trees is present near the central survey area, north of the access road. This stand of coast live oak woodland was identified as a collective resource and trees were not assessed individually as they will be protected in place (refer to Figure 3E). All tree species in the survey area are native to the region. These trees include toyon (*Heteromeles arbutifolia*), coast live oak (*Quercus agrifolia*), arroyo willow (*Salix lasiolepis*), and blue elderberry (*Sambucus nigra* subsp. *caerulea*). Toyon and blue elderberry are generally considered shrubs; however, this species can sometimes reach tree-like proportions such as on the project site. Attachment B contains the survey data on trees observed within the survey area including: tree ID number, species name (common and scientific), DBH, and notes.

Table A: Summary of Trees in the Survey Area

Species Classification	Trees within Survey Area	Potential Impact	No Potential Impact
Toyon (Heteromeles arbutifolia)	3	3	0
Coast live oak (Quercus agrifolia)	164	12	152
Arroyo willow (Salix lasiolepis)	1	1	0
Blue elderberry (Sambucus nigra subsp. caerulea)	1	1	0
Grand Total	169	17	152

County Fire Regulations

Approximately 17 trees were identified to have probable impacts related to the access road (Figure 3D, Tables A and B). Trees along the access road may be impacted in order to provide fire apparatus clearance as mandated by County fire regulations (minimum road width of 24 feet with a 10 foot fuel modification zone on each side of the road, and unobstructed vertical clearance of 13 feet 6 inches). These impacts are exempt from County tree removal permit requirements. Depending on

the size of construction related equipment (i.e., scrapers, dump trucks, etc.) some trees along the access road off of Ana Bay Road may need additional trimming or removal beyond the County fire code regulations.

Tree Ordinance

The removal of one or more individual trees may be needed to accommodate required access road improvements for the proposed project. The proposed project may require a tree removal permit if any removal is required for construction related reasons (i.e., retaining wall construction) which are not associated with improvements mandated by County fire regulations, which as noted above are exempt from County tree removal permit requirements.

Trees To Protect

A stand of coast live oak woodland is present within the central survey area just north of the proposed access road. The limit of the wooded area is designated by an outline of the canopy on Figure 3E. These trees are not planned to be impacted and should be protected as outlined in the following section *Tree Protection Measures*.

CONCLUSIONS

The proposed project may require impacts to approximately 17 trees and impacts are not anticipated for approximately 152 surveyed trees. Prior to development, the general contractor and the project arborist will determine (based on the size of construction equipment and location of road improvements) which trees will need trimming and/or removal.

To off-set impacts related to potential tree removal, LSA recommends on-site tree replacement as follows:

• In-kind replacement at a 1:1 ratio.

The tree planting should be monitored for successful establishment of installed trees. Establishment will be considered successful if 50 percent of the numbers of total plantings (if required by the County) have become established, with no significant intervention⁵ for at least two years.

TREE PROTECTION MEASURES

The following standard recommendations are made to protect retained trees during project construction.

Tree Avoidance. The proposed project should avoid impacts to as many trees as feasible. The proposed project plans should incorporate placement of tree protection fencing outside of the drip line of protected trees (as depicted on Figure 3E). Preserved trees on the project site should be

⁵ Significant intervention in the context of this performance standard is considered to include new plantings and on-going regular in excess of watering necessary to establish a planting (e.g., twice monthly or more frequently through the dry season). Periodic watering to assist established trees during drought or excessive heat is not considered to meet the "substantial intervention" standard for this project.

avoided during the construction phase by following best management practices as outlined in the following paragraphs.

Tree Maintenance during Construction, Root Zones. Tree roots often extend far beyond the canopy dripline. Excavation work within the dripline of avoided trees shall not be allowed.

Tree Protection Fencing. Prior to the start of construction, Tree Protection Fencing (TPF) should be installed around the stand of coast live oak woodland located in the central survey area and shown on Figure 3E and other oak trees to be protected along the access road. The TPF should be maintained during the entire development process to prevent direct damage to trees and their growing environment. The TPF should consist of blaze orange barrier fencing supported by metal "T rail" fence posts. The TPF should be placed at a distance that is at or outside of the drip lines of avoided trees. The TPF should be installed as part of the site preparation before construction or tree removal/trimming begins and should be installed under the supervision of a qualified arborist. The TPF should not be altered in any way that would increase the encroachment on the avoided trees during construction activities.

Use of Heavy Equipment. Heavy machinery should not be allowed to operate (excavation, grading, drainage and leveling) or park within the drip line of avoided trees unless approved by a qualified arborist.

Storage of Construction Materials and Debris. Fill materials should not be placed against the trunks of avoided trees. Disposal or depositing of oil, gasoline, chemicals or other harmful materials within the drip line is prohibited. Fueling should also take place outside of and away from the TPF.

Incidental Damage to Protected Trees. The attachment of wires, signs, and ropes to any protected tree is strictly prohibited. Workers may be allowed to rest under trees, but they must not injure trees by any means.

Trimming. All pruning of protected trees shall be performed by a licensed contractor familiar with International Society of Arboriculture pruning guidelines and shall comply with the guidelines established by the International Society of Arboriculture; Best Management Practices; Tree Pruning and any special conditions as determined by a certified arborist. A certified arborist shall coordinate all activities involving protected trees.

SUMMARY

- A total of 169 trees were identified on the project site;
- The project may require trimming or removal of individual trees;
- Approximately 17 trees adjacent to the proposed access road were identified as having the
 potential to be impacted for fire apparatus clearance or during construction (including trimming
 and removal);

- Precise tree impacts will be identified and quantified during a pre-construction arborist survey and meeting with the general contractor/engineer.
- A tree removal permit may be required from the County if construction-related tree impacts are identified.
- The stand of coast live oak woodland within the central survey area (shown on Figure 3E) shall be protected during construction with a tree protection zone marked by tree protection fencing.
- The County's Coastal Zone Land Ordinance and Local Coastal Program policies require
 revegetation plans for development projects with impacts to trees and native vegetation within
 the coastal zone; impacted native trees should be replaced at a minimum ratio of 1:1 and the
 revegetation effort should be monitored to ensure consistency with the County and Local
 Coastal Program policies;
- Recommended mitigation for removal of native trees (8 inch DBH or higher) includes the planting and maintaining (until established) trees on site as follows;
 - 1:1 minimum replacement ratio of one tree planted for each tree removed (plant the same species as those removed). The survival of replacement trees should be monitored for successful establishment.

LSA appreciates the opportunity to provide this arborist report to you, and we are available to answer questions regarding it if needed. Please feel free to contact us if you have questions or comments.

Sincerely,

LSA ASSOCIATES, INC.

Timothy Milliken

International Society of Arboriculture (ISA)

Certified Arborist WE-5539A

Bo Gould Biologist

Enclosures:

Attachment A: Figures


Figure 1: Regional and Project Location

Figure 2: Project Overview Map

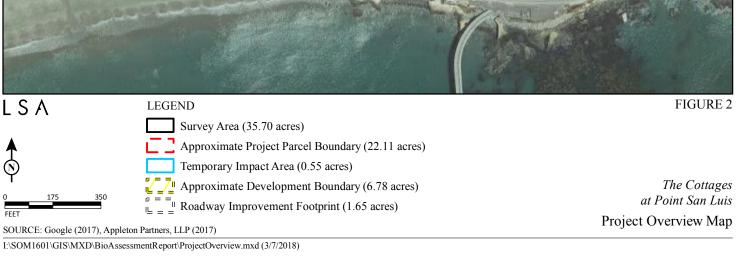
Figure 3: Tree Map

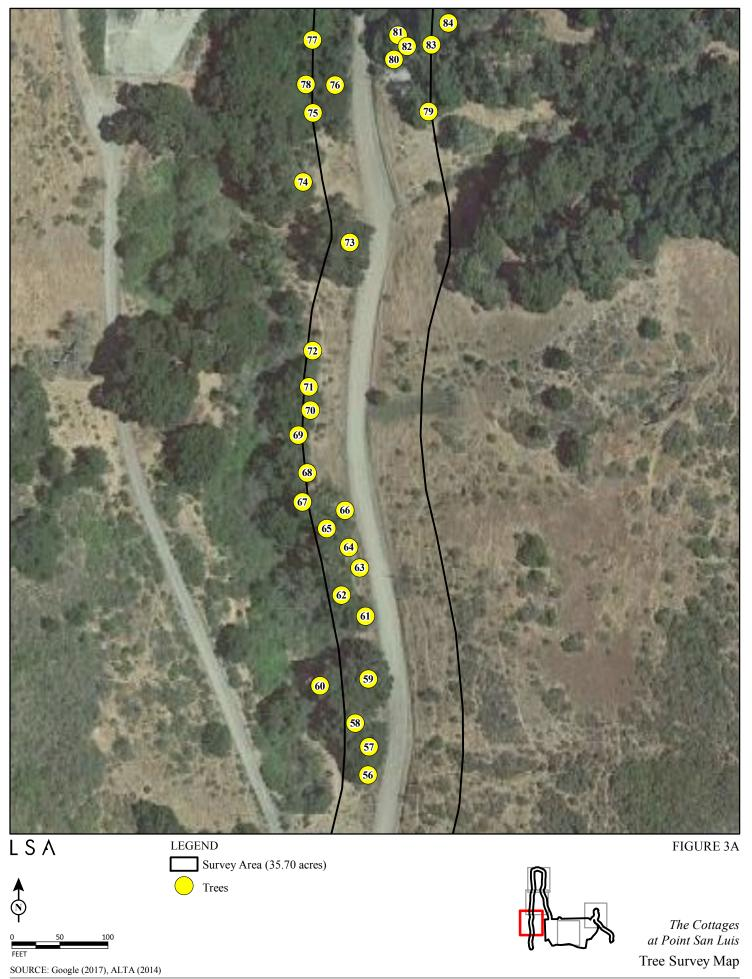
Attachment B: Tree Data Table

ATTACHMENT A FIGURES

















ATTACHMENT B DATA FOR TREES SURVEYED FOR THE COTTAGES AT POINT SAN LUIS

Detailed Data for Trees Surveyed for the Cottages at Point San Luis

Tree #	Common Name (Species Name)	Diameter (inches)	Condition	Notes
1	Coast live oak (Quercus agrifolia)	54	Good	
2	Coast live oak (Quercus agrifolia)	36	Good	
3	Coast live oak (Quercus agrifolia)	48	Poor	
4	Coast live oak (Quercus agrifolia)	24	Good	
5	Coast live oak (Quercus agrifolia)	100	Good	
6	Coast live oak (Quercus agrifolia)	24	Good	
7	Coast live oak (Quercus agrifolia)	16	Good	
8	Coast live oak (Quercus agrifolia)	36	Good	
9	Coast live oak (Quercus agrifolia)	36	Good	
10	Coast live oak (Quercus agrifolia)	36	Fair	
11	Coast live oak (Quercus agrifolia)	12	Fair	
12	Coast live oak (Quercus agrifolia)	24	Good	
13	Coast live oak (Quercus agrifolia)	52	Good	
14	Coast live oak (Quercus agrifolia)	9	Good	
15	Coast live oak (Quercus agrifolia)	9	Good	
16	Coast live oak (Quercus agrifolia)	18	Good	
17	Coast live oak (Quercus agrifolia)	18	Good	
18	Coast live oak (Quercus agrifolia)	18	Good	
19	Coast live oak (Quercus agrifolia)	18	Good	
20	Coast live oak (Quercus agrifolia)	150	Good	
21	Coast live oak (Quercus agrifolia)	16	Good	
22	Coast live oak (Quercus agrifolia)	52	Good	
23	Coast live oak (Quercus agrifolia)	36	Good	
24	Coast live oak (Quercus agrifolia)	10	Good	

Coast live oak 14	Tree #	Common Name (Species Name)	Diameter (inches)	Condition	Notes
26 (Quercus agrifolia) 100 Good 27 (Quercus agrifolia) 36 Fair 28 (Quercus agrifolia) 28 Fair 29 (Coast live oak Quercus agrifolia) 48 Good 30 Coast live oak Quercus agrifolia 36 Good 31 Coast live oak Quercus agrifolia 36 Good 32 (Quercus agrifolia) 36 Good 33 (Quercus agrifolia) 36 Fair 40 (Quercus agrifolia) 36 Fair 50 (Quercus agrifolia) 36 Fair 60 Quercus agrifolia 36 Fair 70 Quercus agrifolia 24 Good 70 Goost live oak Quercus agrifolia 58 Good 71 Good Quercus agrifolia 58 Good 72 Good Quercus agrifolia 58 Good 73 Coast live oak Quercus agrifolia 58 Good 74 Quercus agrifolia 59 Good 75 Quercus agrifolia 59 Good 76 Quercus agrifolia 59 Good 77 Quercus agrifolia 59 Good 78 Quercus agrifolia 59 Good 79 Good Quercus agrifolia 50 Good 70 Quercus agrifolia 50 Good 70 Quercus agrifolia 50 Good 70 Quercus agrifolia 50 Good 71 Quercus agrifolia 50 Good 72 Quercus agrifolia 50 Good 73 Quercus agrifolia 50 Good 74 Quercus agrifolia 50 Good 75 Quercus agrifolia 50 Good 76 Quercus agrifolia 50 Good 77 Quercus agrifolia 50 Good 78 Quercus agrifolia 50 Good 79 Quercus agrifolia 50 Good 70 Quercus agrifolia 50 Good 70 Quercus agrifolia 50 Good 70 Quercus agrifolia 50 Good 71 Quercus agrifolia 50 Good 72 Quercus agrifolia 50 Good 73 Quercus agrifolia 50 Good 74 Quercus agrifolia 50 Good 75 Quercus agrifolia 50 Good 76 Quercus agrifolia 50 Good 77 Quercus agrifolia 50 Good 78 Quercus agrifolia 50 Good 79 Quercus agrifolia 50 Good 70 Querc	25		14	Good	
(Quercus agrifolia) 28 Fair 28 Coast live oak (Quercus agrifolia) 28 Fair 28 (Quercus agrifolia) 28 Fair 29 (Quercus agrifolia) 29 (Quercus agrifolia) 36 Good 30 (Quercus agrifolia) 36 Good 31 Coast live oak 36 Good (Quercus agrifolia) 36 Good (Quercus agrifolia) 36 Good 31 Coast live oak 36 Good (Quercus agrifolia) 36 Fair (Quercus agrifolia) 36 Fair (Quercus agrifolia) 36 Fair (Quercus agrifolia) 24 Good (Quercus agrifolia) 24 Good (Quercus agrifolia) 37 (Quercus agrifolia) 38 Good (Quercus agrifolia) 39 Good (Quercus agrifolia) 30 Good (Quercus agrifolia) 31 Good (Quercus agrifolia) 32 Good (Quercus agrifolia) 33 Good (Quercus agrifolia) 34 Good (Quercus agrifolia) 35 Good (Quercus agrifolia) 36 Good (Quercus agrifolia) 37 Good (Quercus agrifolia) 38 Good (Quercus agrifolia) 39 Good (Quercus agrifolia) 30 Good Good (Quercus agri	26	Coast live oak	100	Cand	
27 (Quercus agrifolia) 36 Fair 28 Coast live oak 28 Fair 29 Coast live oak 48 Good 30 Coast live oak 36 Good 31 Coast live oak 36 Good 32 (Quercus agrifolia) 36 Good 33 (Quercus agrifolia) 36 Fair 34 (Quercus agrifolia) 36 Fair 35 (Quercus agrifolia) 36 Fair 36 (Quercus agrifolia) 37 Good 37 Coast live oak 38 Good 38 (Quercus agrifolia) 39 Good 39 (Quercus agrifolia) 30 Good 30 (Quercus agrifolia) 30 Good 31 (Quercus agrifolia) 30 Good 32 (Quercus agrifolia) 30 Good 33 (Quercus agrifolia) 30 Good 34 (Quercus agrifolia) 37 Good 36 (Quercus agrifolia) 9 Good 37 (Quercus agrifolia) 9 Good 38 (Quercus agrifolia) 12 Good 39 (Quercus agrifolia) 12 Good 40 (Quercus agrifolia) 14 Good 41 (Coast live oak (Quercus agrifolia) 14 Good 42 (Quercus agrifolia) 14 Good 43 (Quercus agrifolia) 18 Good 44 (Quercus agrifolia) 19 Good 45 (Coast live oak (Quercus agrifolia) 12 Good 46 (Quercus agrifolia) 12 Good 47 (Quercus agrifolia) 12 Good 48 (Quercus agrifolia) 10 Good 49 (Quercus agrifolia) 10 Good 40 (Quercus agrifolia) 10 Good 41 (Coast live oak (Quercus agrifolia) 10 Good 42 (Coast live oak (Quercus agrifolia) 10 Good 44 (Quercus agrifolia) 10 Good 45 (Coast live oak (Quercus agrifolia) 10 Good 46 (Coast live oak (Quercus agrifolia) 10 Good 47 (Quercus agrifolia) 10 Good 48 (Coast live oak (Quercus agrifolia) 10 Good 49 (Coast live oak (Quercus agrifolia) 10 Good 40 (Coast live oak (Quercus agrifolia) 10 Good 41 (Coast live oak (Quercus agrifolia) 10 Good 42 (Coast live oak (Quercus agrifolia) 10 Good 44 (Coast live oak (Quercus agrifolia) 10 Good 45 (Coas	26	(Quercus agrifolia)	100	Good	
Cluercus agrifolia 28 Fair	27	Coast live oak	36	Fair	
	27	(Quercus agrifolia)	30	ran	
(Quercus agrifolia)	28		28	Fair	
Quercus agrifolia 48					
30	29		48	Good	
Quercus agrifolia 36 Good					
31	30		36	Good	
1					
32	31		36	Good	
Coast live oak Guercus agrifolia So Fair					
Coast live oak Cuercus agrifolia Coast live oak Coast live oak Cuercus agrifolia Coast live oak Cuercus agri	32		36	Fair	
Coast live oak Quercus agrifolia		Coast live oak			
134 (Quercus agrifolia) 58 Good 35 Coast live oak (Quercus agrifolia) 32 Good 36 (Quercus agrifolia) 6 Good 37 Coast live oak 9 Good 38 (Quercus agrifolia) 12 Good 39 Coast live oak 9 Good 40 (Quercus agrifolia) 14 Good 41 Coast live oak (Quercus agrifolia) 14 Good 42 (Quercus agrifolia) 18 Good 43 Coast live oak (Quercus agrifolia) 18 Good 44 (Quercus agrifolia) 19 Good 45 Coast live oak (Quercus agrifolia) 10 Good 46 (Quercus agrifolia) 17 Good 47 Coast live oak (Quercus agrifolia) 100 Good 48 Coast live oak (Quercus agrifolia) 100 Good 49 Coast live oak (Quercus agrifolia) 100 Good 40 Coast live oak (Quercus agrifolia) 100 Good 41 Coast live oak (Quercus agrifolia) 100 Good 42 Coast live oak (Quercus agrifolia) 100 Good 43 Coast live oak (Quercus agrifolia) 100 Good 44 Coast live oak (Quercus agrifolia) 100 Good 45 Coast live oak (Quercus agrifolia) 100 Good 46 Coast live oak (Quercus agrifolia) 100 Good 47 Coast live oak (Quercus agrifolia) 36 Good 48 Coast live oak (Quercus agrifolia) 36 Good 49 Coast live oak (Quercus agrifolia) 36 Good 40 Coast live oak (Quercus agrifolia) 37 Eair	33		24	Good	
134 (Quercus agrifolia) 58 Good 35 Coast live oak (Quercus agrifolia) 32 Good 36 (Quercus agrifolia) 6 Good 37 Coast live oak 9 Good 38 (Quercus agrifolia) 12 Good 39 Coast live oak 9 Good 40 (Quercus agrifolia) 14 Good 41 Coast live oak (Quercus agrifolia) 14 Good 42 (Quercus agrifolia) 18 Good 43 Coast live oak (Quercus agrifolia) 18 Good 44 (Quercus agrifolia) 19 Good 45 Coast live oak (Quercus agrifolia) 10 Good 46 (Quercus agrifolia) 17 Good 47 Coast live oak (Quercus agrifolia) 100 Good 48 Coast live oak (Quercus agrifolia) 100 Good 49 Coast live oak (Quercus agrifolia) 100 Good 40 Coast live oak (Quercus agrifolia) 100 Good 41 Coast live oak (Quercus agrifolia) 100 Good 42 Coast live oak (Quercus agrifolia) 100 Good 43 Coast live oak (Quercus agrifolia) 100 Good 44 Coast live oak (Quercus agrifolia) 100 Good 45 Coast live oak (Quercus agrifolia) 100 Good 46 Coast live oak (Quercus agrifolia) 100 Good 47 Coast live oak (Quercus agrifolia) 36 Good 48 Coast live oak (Quercus agrifolia) 36 Good 49 Coast live oak (Quercus agrifolia) 36 Good 40 Coast live oak (Quercus agrifolia) 37 Eair		Coast live oak			
35	34		58	Good	
35 Quercus agrifolia 32 Good 36 Coast live oak 6 Good 37 Coast live oak 9 Good 38 Coast live oak 12 Good 39 Coast live oak 9 Good 39 Coast live oak 9 Good 40 Coast live oak 14 Good 41 Coast live oak 14 Good 42 Coast live oak 18 Good 43 Coast live oak 19 Good 44 Coast live oak 18 Good 45 Coast live oak 19 Good 46 Coast live oak 19 Good 47 Coast live oak 10 Good 48 Coast live oak 10 Good 49 Coast live oak 10 Good 40 Coast live oak 10 Good 41 Coast live oak 12 Good 42 Coast live oak 12 Good 43 Coast live oak 12 Good 44 Coast live oak 12 Good 45 Coast live oak 12 Good 46 Coast live oak 100 Good 47 Coast live oak 100 Good 48 Coast live oak 100 Good 49 Coast live oak 100 Good 40 Coast live oak 100 Good 41 Coast live oak 100 Good 42 Coast live oak 100 Good 43 Coast live oak 100 Good 44 Coast live oak 100 Good 45 Coast live oak 100 Good 46 Coast live oak 100 Good 47 Coast live oak 100 Good 48 Coast live oak 100 Good 49 Coast live oak 100 Good 40 Coast live oak 100 Good 41 Coast live oak 100 Good 42 Coast live oak 100 Good 43 Coast live oak 100 Good 44 Coast live oak 100 Good 45 Coast live oak 100 Good 46 Coast live oak 100 Good 47 Coast live oak 100 Good 48 Coast live oak 100 Good 49 Coast live oak 100 Good 50 Coast live oak 100 Good 60 Coast live oak 100 Good 70 Coast live oak 100 Good					
Coast live oak (Quercus agrifolia) 6 Good	35		32	Good	
Cuercus agrifolia 9 Good	2.5				
37 (Quercus agrifolia) 9 Good 38 Coast live oak	36	(Quercus agrifolia)	6	Good	
Coast live oak 12 Good	27	Coast live oak	0	Cood	
12 12 13 14 15 15 15 15 15 15 15	37	(Quercus agrifolia)	9	Good	
Coast live oak (Quercus agrifolia) 9 Good	38		12	Good	
14 Good 14 Good 14 Good 15 Good 15 Good 15 Good 16 Good 16 Good 17 Good 17 Good 18 Good 18 Good 18 Good 18 Good 18 Good 19 Good 19 Good 19 Good 19 Good 19 Good 19 Good 10				3 000	
40 Coast live oak (Quercus agrifolia) 41 Coast live oak (Quercus agrifolia) 42 Coast live oak (Quercus agrifolia) 43 Coast live oak (Quercus agrifolia) 44 Coast live oak (Quercus agrifolia) 45 Coast live oak (Quercus agrifolia) 46 Coast live oak (Quercus agrifolia) 47 Coast live oak (Quercus agrifolia) 48 Good 49 Coast live oak (Quercus agrifolia) 40 Coast live oak (Quercus agrifolia) 41 Coast live oak (Quercus agrifolia) 42 Fair 43 Good 44 Fair 45 Coast live oak (Quercus agrifolia) 46 Coast live oak (Quercus agrifolia) 47 Coast live oak (Quercus agrifolia) 48 Good 49 Coast live oak (Quercus agrifolia) 49 Coast live oak (Quercus agrifolia) 40 Coast live oak (Quercus agrifolia)	39		9	Good	
40 (Quercus agrifolia) 41 Coast live oak (Quercus agrifolia) 42 Coast live oak (Quercus agrifolia) 43 Coast live oak (Quercus agrifolia) 44 Coast live oak (Quercus agrifolia) 45 Coast live oak (Quercus agrifolia) 46 Coast live oak (Quercus agrifolia) 47 Coast live oak (Quercus agrifolia) 48 Good 49 Coast live oak (Quercus agrifolia) 40 Coast live oak (Quercus agrifolia) 41 Coast live oak (Quercus agrifolia) 42 Fair 43 Good 44 Fair 45 Coast live oak (Quercus agrifolia) 46 Coast live oak (Quercus agrifolia) 47 Coast live oak (Quercus agrifolia) 48 Good 49 Coast live oak (Quercus agrifolia) 40 Coast live oak (Quercus agrifolia) 41 Coast live oak (Quercus agrifolia) 42 Fair					
41 Coast live oak (Quercus agrifolia) 42 Coast live oak (Quercus agrifolia) 43 Coast live oak (Quercus agrifolia) 44 Coast live oak (Quercus agrifolia) 45 Coast live oak (Quercus agrifolia) 46 Coast live oak (Quercus agrifolia) 47 Coast live oak (Quercus agrifolia) 48 Good 49 Coast live oak (Quercus agrifolia) 40 Coast live oak (Quercus agrifolia) 41 Coast live oak (Quercus agrifolia) 42 Good 43 Good 44 Fair 45 Coast live oak (Quercus agrifolia) 46 Coast live oak (Quercus agrifolia) 47 Coast live oak (Quercus agrifolia) 48 Good 49 Coast live oak (Quercus agrifolia) 40 Coast live oak (Quercus agrifolia) 41 Coast live oak (Quercus agrifolia) 42 Fair	40		14	Good	
41 (Quercus agrifolia) 42 Coast live oak (Quercus agrifolia) 43 Coast live oak (Quercus agrifolia) 44 Coast live oak (Quercus agrifolia) 45 Coast live oak (Quercus agrifolia) 46 Coast live oak (Quercus agrifolia) 47 Coast live oak (Quercus agrifolia) 48 Coast live oak (Quercus agrifolia) 49 Coast live oak (Quercus agrifolia) 40 Coast live oak (Quercus agrifolia) 41 Coast live oak (Quercus agrifolia) 42 Good (Quercus agrifolia) 43 Good (Quercus agrifolia) 44 Fair (Good (+		
Coast live oak (Quercus agrifolia) 18	41		48	Good	
42 (Quercus agrifolia) 43 Coast live oak (Quercus agrifolia) 44 Coast live oak (Quercus agrifolia) 45 Coast live oak (Quercus agrifolia) 46 Coast live oak (Quercus agrifolia) 47 Coast live oak (Quercus agrifolia) 48 Coast live oak (Quercus agrifolia) 49 Coast live oak (Quercus agrifolia) 40 Coast live oak (Quercus agrifolia) 41 Coast live oak (Quercus agrifolia) 42 Good (Good (
Coast live oak (Quercus agrifolia) 12 Good 44 Coast live oak (Quercus agrifolia) 15 Good 46 Coast live oak (Quercus agrifolia) 47 Coast live oak (Quercus agrifolia) 48 Coast live oak (Quercus agrifolia) 49 Coast live oak (Quercus agrifolia) 40 Coast live oak (Quercus agrifolia) 41 Good 42 Good 43 Good 44 Good 45 Good 46 Coast live oak (Quercus agrifolia) 47 Coast live oak (Quercus agrifolia) 48 Good 49 Coast live oak (Quercus agrifolia) 40 Coast live oak (Quercus agrifolia) 41 Good 42 Fair	42		18	Good	
43 (Quercus agrifolia) 12 Good 44 Coast live oak (Quercus agrifolia) 12 Good 45 Coast live oak (Quercus agrifolia) 24 Fair 46 Coast live oak (Quercus agrifolia) 100 Good 47 Coast live oak (Quercus agrifolia) 48 Good 48 Coast live oak (Quercus agrifolia) 36 Good 49 Coast live oak (Quercus agrifolia) 37 Fair 40 Coast live oak (Quercus agrifolia) 37 Fair 41 Coast live oak (Quercus agrifolia) 38 Good 42 Coast live oak (Quercus agrifolia) 39 Fair 44 Coast live oak (Quercus agrifolia) 70 Fair 45 Coast live oak (Quercus agrifolia) 70 Fair 46 Coast live oak (Quercus agrifolia) 70 Fair 47 Coast live oak (Quercus agrifolia) 70 Fair 48 Coast live oak (Quercus agrifolia) 70 Fair 49 Coast live oak (Quercus agrifolia) 70 Fair 50 Coast live oak (Quercus agrifolia) 70 Fair 60 Coast live oak (Quercus agrifolia) 70 Fair 70 Coast live oak (Quercus agrifolia)	40		42	C '	
44 (Quercus agrifolia) 45 Coast live oak (Quercus agrifolia) 46 Coast live oak (Quercus agrifolia) 47 Coast live oak (Quercus agrifolia) 48 Coast live oak (Quercus agrifolia) 49 Coast live oak (Quercus agrifolia) 40 Coast live oak (Quercus agrifolia) 41 Coast live oak (Quercus agrifolia) 42 Fair	43		12	Good	
Coast live oak (Quercus agrifolia) 24	11		12	Good	
45 (Quercus agrifolia) 46 Coast live oak (Quercus agrifolia) 47 Coast live oak (Quercus agrifolia) 48 Coast live oak (Quercus agrifolia) 48 Coast live oak (Quercus agrifolia) 49 Coast live oak (Quercus agrifolia) 40 Coast live oak (Quercus agrifolia) 41 Coast live oak (Quercus agrifolia) 42 Fair	44		12	Good	
Coast live oak (Quercus agrifolia) 100 Good	45		24	Fair	
46 (Quercus agrifolia) 47 Coast live oak (Quercus agrifolia) 48 Coast live oak (Quercus agrifolia) 48 Coast live oak (Quercus agrifolia) 49 Coast live oak 30 Good					
47 Coast live oak (Quercus agrifolia) 48 Coast live oak (Quercus agrifolia) 48 Coast live oak (Quercus agrifolia) 49 Coast live oak 30 Good (Quercus agrifolia)	46		100	Good	
47 (Quercus agrifolia) 48 Good 48 Good 48 Good 48 Good 48 Good 48 Good 49 Good 40 Coast live oak 40 Coast live oak 41 Good 42 Good 43 Good 44 Good					
48 Coast live oak (Quercus agrifolia) 48 Coast live oak 36 Good 49 Coast live oak 32 Fair	47		48	Good	
48 (Quercus agrifolia) 36 Good 49 Coast live oak 32 Fair					
Coast live oak	48		36	Good	
I /U I			1		
	49	(Quercus agrifolia)	32	Fair	

Tree #	Common Name (Species Name)	Diameter (inches)	Condition	Notes
50	Coast live oak (Quercus agrifolia)	32	Good	
51	Coast live oak (Quercus agrifolia)	18	Good	
52	Coast live oak (Quercus agrifolia)	46	Good	
53	Coast live oak (Quercus agrifolia)	18	Good	
54	Coast live oak (Quercus agrifolia)	12	Good	
55	Coast live oak (Quercus agrifolia)	6	Good	
56	Coast live oak (Quercus agrifolia)	24	Good	
57	Coast live oak (Quercus agrifolia)	72	Good	
58	Coast live oak (Quercus agrifolia)	48	Good	
59	Coast live oak (Quercus agrifolia)	48	Good	
60	Coast live oak (Quercus agrifolia)	48	Good	
61	Coast live oak (Quercus agrifolia)	18	Good	
62	Coast live oak (Quercus agrifolia)	18	Good	
63	Coast live oak (Quercus agrifolia)	100	Good	
64	Coast live oak (Quercus agrifolia)	36	Good	
65	Coast live oak (Quercus agrifolia)	36	Good	
66	Coast live oak (Quercus agrifolia)	36	Good	
67	Coast live oak (Quercus agrifolia)	36	Good	
68	Coast live oak (Quercus agrifolia)	48	Good	
69	Coast live oak (Quercus agrifolia)	36	Good	
70	Coast live oak (Quercus agrifolia)	12	Good	
71	Coast live oak (Quercus agrifolia)	36	Good	
72	Coast live oak (Quercus agrifolia)	9	Good	
73	Coast live oak (Quercus agrifolia)	60	Good	
74	Coast live oak (Quercus agrifolia)	96	Good	
75	Coast live oak	18	Good	

Tree #	Common Name (Species Name)	Diameter (inches)	Condition	Notes
-	(Quercus agrifolia)	(inches)		Notes
	Coast live oak			
76	(Quercus agrifolia)	56	Good	
	Coast live oak			
77	(Quercus agrifolia)	18	Good	
	Coast live oak			
78	(Quercus agrifolia)	18	Good	
79	Coast live oak	96	Good	
79	(Quercus agrifolia)	90	Good	
80	Coast live oak	6	Good	
- 00	(Quercus agrifolia)		G 000	
81	Coast live oak	18	Good	
	(Quercus agrifolia)			
82	Coast live oak	60	Good	
	(Quercus agrifolia) Coast live oak			
83	(Quercus agrifolia)	18	Good	
	Coast live oak			
84	(Quercus agrifolia)	60	Fair	
0.5	Coast live oak	4-5	6 1	
85	(Quercus agrifolia)	45	Good	
86	Coast live oak	18	Good	
- 80	(Quercus agrifolia)	10		
87	Coast live oak	60	Good	
	(Quercus agrifolia)			
88	Coast live oak	24	Good	
	(Quercus agrifolia) Coast live oak			
89	(Quercus agrifolia)	52	Good	
	Coast live oak			
90	(Quercus agrifolia)	100	Good	
0.1	Coast live oak	-		
91	(Quercus agrifolia)	6	Good	
92	Coast live oak	48	Good	
92	(Quercus agrifolia)	40	Good	
93	Coast live oak	100	Good	
	(Quercus agrifolia)			
94	Coast live oak	6	Good	
	(Quercus agrifolia)			
95	Coast live oak (Quercus agrifolia)	9	Good	
	Coast live oak			
96	(Quercus agrifolia)	9	Good	
0.7	Coast live oak	2.0	C- !	
97	(Quercus agrifolia)	36	Good	
98	Coast live oak	24	Good	
30	(Quercus agrifolia)	24	G 000	
99	Coast live oak	36	Good	
	(Quercus agrifolia)	30	2000	

Tree #	Common Name (Species Name)	Diameter (inches)	Condition	Notes
100	Coast live oak (Quercus agrifolia)	9	Good	
101	Coast live oak (Quercus agrifolia)	36	Fair	
102	Coast live oak (Quercus agrifolia)	72	Poor	
103	Coast live oak (Quercus agrifolia)	72	Fair	
104	Coast live oak (Quercus agrifolia)	96	Good	
105	Coast live oak (Quercus agrifolia)	6	Good	
106	Coast live oak (Quercus agrifolia)	36	Good	
107	Coast live oak (Quercus agrifolia)	9	Good	
108	Coast live oak (Quercus agrifolia)	18	Good	
109	Coast live oak (Quercus agrifolia)	12	Good	
110	Coast live oak (Quercus agrifolia)	12	Good	
111	Coast live oak (Quercus agrifolia)	9	Good	
112	Coast live oak (Quercus agrifolia)	48	Good	
113	Coast live oak (Quercus agrifolia)	18	Good	
114	Coast live oak (Quercus agrifolia)	18	Good	
115	Coast live oak (Quercus agrifolia)	36	Good	
116	Coast live oak (Quercus agrifolia)	12	Good	
117	Coast live oak (Quercus agrifolia)	60	Good	
118	Coast live oak (Quercus agrifolia)	75	Good	
119	Coast live oak (Quercus agrifolia)	18	Good	
120	Coast live oak (Quercus agrifolia)	32	Good	
121	Coast live oak (Quercus agrifolia)	18	Good	
122	Coast live oak (Quercus agrifolia)	24	Good	
123	Coast live oak (Quercus agrifolia)	18	Good	
124	Coast live oak (Quercus agrifolia)	32	Good	

Tree #	Common Name (Species Name)	Diameter (inches)	Condition	Notes
125	Coast live oak (Quercus agrifolia)	9	Good	
126	Coast live oak (Quercus agrifolia)	18	Good	
127	Coast live oak (Quercus agrifolia)	9	Good	
128	Coast live oak (Quercus agrifolia)	24	Good	
129	Coast live oak (Quercus agrifolia)	18	Good	
130	Coast live oak (Quercus agrifolia)	6	Good	
131	Coast live oak (Quercus agrifolia)	6	Good	
132	Coast live oak (Quercus agrifolia)	6	Good	
133	Coast live oak (Quercus agrifolia)	60	Good	
134	Coast live oak (Quercus agrifolia)	100	Good	
135	Coast live oak (Quercus agrifolia)	48	Good	
136	Coast live oak (Quercus agrifolia)	100	Good	
137	Coast live oak (Quercus agrifolia)	48	Good	
138	Coast live oak (Quercus agrifolia)	18	Good	
139	Coast live oak (Quercus agrifolia)	12	Good	
140	Coast live oak (Quercus agrifolia)	18	Good	
141	Coast live oak (Quercus agrifolia)	24	Good	
142	Coast live oak (Quercus agrifolia)	96	Good	
143	Coast live oak (Quercus agrifolia)	18	Good	
144	Coast live oak (Quercus agrifolia)	24	Good	
145	Coast live oak (Quercus agrifolia)	24	Good	
146	Coast live oak (Quercus agrifolia)	9	Good	
147	Coast live oak (Quercus agrifolia)	9	Good	
148	Coast live oak (Quercus agrifolia)	60	Poor	Old snag
149	Coast live oak (Quercus agrifolia)	24	Good	Tree may need clearance trimming.
150	Coast live oak	36	Good	Tree may need clearance trimming.

Tree #	Common Name (Species Name)	Diameter (inches)	Condition	Notes
	(Quercus agrifolia)	(111111
151	Coast live oak (Quercus agrifolia)	10	Good	Tree may need clearance trimming.
152	Blue elderberry (Sambucus nigra subsp. caerulea)	24	Good	Tree may need clearance trimming.
153	Coast live oak (Quercus agrifolia)	9	Good	Tree may need clearance trimming.
154	Coast live oak (Quercus agrifolia)	12	Good	Tree may need clearance trimming.
155	Coast live oak (Quercus agrifolia)	12	Good	Tree may need clearance trimming.
156	Coast live oak (Quercus agrifolia)	10	Good	Tree may need clearance trimming.
157	Coast live oak (Quercus agrifolia)	16	Good	Tree may need clearance trimming.
158	Coast live oak (Quercus agrifolia)	6	Good	
159	Toyon (Heteromeles arbutifolia)	10	Good	Tree may need clearance trimming.
160	Arroyo willow (Salix lasiolepis)	6	Good	Tree may need clearance trimming.
161	Toyon (Heteromeles arbutifolia)	6	Good	Tree may need clearance trimming.
162	Toyon (Heteromeles arbutifolia)	6	Good	Tree may need clearance trimming.
163	Coast live oak (Quercus agrifolia)	6	Good	Tree may need clearance trimming.
164	Coast live oak (Quercus agrifolia)	9	Good	Tree may need clearance trimming.
165	Coast live oak (Quercus agrifolia)	12	Good	
166	Coast live oak (Quercus agrifolia)	61	Good	Tree may need clearance trimming.
167	Coast live oak (Quercus agrifolia)	12	Good	Tree may need clearance trimming.
168	Coast live oak (Quercus agrifolia)	10	Good	
169	Coast live oak (Quercus agrifolia)	10	Good	

APPENDIX F JURISDICTIONAL DELINEATION REPORT

This page intentionally left blank



BERKELEY
CARLSBAD
FRESNO
IRVINE
LOS ANGELES
PALM SPRINGS
POINT RICHMOND
RIVERSIDE
ROSEVILLE
SAN LUIS OBISPO

March 7, 2018

T.J. Gamble
Senior Vice President
Somera Capital Management, LLC
115 West Canon Perdido Street
Santa Barbara, CA 93101

Subject: Final Jurisdictional Delineation Report for The Cottages at Point San Luis Project

Dear Mr. Gamble:

This jurisdictional delineation letter report presents the results of a delineation conducted by LSA to assess the potential presence of wetlands and waters that may be subject to the jurisdiction of the United States Army Corps of Engineers (Corps), the California Department of Fish and Wildlife (CDFW), the Regional Water Quality Control Board (RWQCB), and the California Coastal Commission (CCC) as part of the evaluation of the need for permit authorization(s) from these agencies for the development of The Cottages at Point San Luis Project (proposed project).

PROJECT DESCRIPTION

The applicants propose to construct a cottage style hotel on an approximately 22-acre property located on privately owned land in unincorporated San Luis Obispo County (County) near the coastal communities of Avila Beach and Port San Luis, California (Figure 1; all figures contained in Attachment A). The County Assessor's Parcel Number (APN) is identified as 076-174-009. The proposed development is located on top of the bluffs north of Avila Beach Road, with access from Ana Bay Road to the east and Wild Cherry Canyon Road to the west. Ana Bay Road intersects with Avila Beach Road and would provide site access near the existing San Luis Bay Inn. Wild Cherry Canyon Road was initially studied as a secondary access route; however, this route is no longer part of the proposed project.

The proposed project includes 50 cottages, parking and storage areas, and a main lodge area with a restaurant, spa and fitness area, pool, landscaping, and other associated amenities. The total structural footprint is estimated to be 60,087 square feet (net) with 20,349 square feet of that area located below grade. The placement of the proposed structures (i.e., the cottages, main lodge, pool, etc.) would be restricted to the western 7 acres of the property. The project site is currently accessed via a gravel road off of Ana Bay Road which connects to Avila Bay Drive. The gravel road will be widened to meet County Public Works and Fire Department standards. In addition to road widening, road improvements will include the construction of a 230-foot bridge in the central portion of the project site, which will span an erosional feature. Figure 2 provides an overview of the proposed development limits (including buildings, landscaping, and road improvements) in relation to nearby aquatic resources mapped by the United States Fish and Wildlife Service's (USFWS) National Wetlands Inventory.

METHODOLOGY

The fieldwork for this evaluation was conducted by LSA Senior Biologists Matthew Willis and Lauren Brown on August 3, 2017. The delineation studied the area of hillside erosion along the main access road and the series of roadside drainage ditches (study area). The entire study area was surveyed on foot for potential wetland and non-wetland jurisdictional waters as well as streambed and adjacent riparian resources. Areas supporting species of plant life potentially indicative of wetlands were searched for and general site characteristics were noted. Areas exhibiting a bed and bank, and/or an Ordinary High Water Mark (OHWM) were evaluated according to routine wetland delineation procedures described in the Corps Wetlands Delineation Manual (Environmental Laboratory, 1987) and the Regional Supplement to the Corps of Engineers Wetland Delineation Manual: Arid West Region, Version 2.0 (Environmental Laboratory, 2008a). The Corps A Field Guide to the Identification of the Ordinary High Water Mark in the Arid West Region of the Western United States (Lichvar, 2008) was also considered; however, the procedures presented in the Field Guide are not intended for use in the settings found in the project area. Those areas identified as potential jurisdictional waters of the U.S./streambeds of the CDFW were examined in the field for evidence of jurisdiction (wetland parameters, OHWM, streambed and bank, and/or riparian habitat). The relevant indicators were recorded on a 1 inch = 150-foot scale aerial photograph, and were subsequently transferred to LSA's geographic information system database. Widths of potential jurisdictional areas mapped during the course of the field investigation were determined by direct measurements taken in the field. Attachment B contains completed OHWM forms for each of the three transect areas.

Information from this letter report was included in a request to the Corps for an Approved Jurisdictional Determination in September 2017. A field verification survey was conducted by Corps Regulatory Division (North Coast Branch) Project Manager Gerardo Hidalgo and LSA Biologist Bo Gould on January 29, 2018. The Corps issued an Approved Jurisdictional Determination for the project on February 7, 2018 (Attachment C).

SITE DESCRIPTION

The project area is located on the San Miguelito Land Grant in the southeast quarter of the United States Geological Survey (USGS) *Pismo Beach, California*, 7.5-minute topographic quadrangle map (Figure 1). The project area is situated on a moderately steep, undeveloped southwest-facing hillside subject to an existing longstanding livestock (cattle and horse) ranching operation along the coastal bluffs overlooking the Pacific Ocean. The area is inland and uphill from (north of) the ocean and Avila Beach Drive, and south of the existing Marre residence. Ana Bay Drive, along the bluffs above the mouth of San Luis Obispo Creek, forms the eastern boundary. Unpaved Wild Cherry Canyon Road forms the western boundary. Elevations within the project area range from 30 to 350 feet above mean sea level.

The regional climate is classified as Mediterranean, with warm, dry summers and cool, moist winters. The average annual precipitation is approximately 18 inches. Most of the precipitation occurs from November through April and average temperatures typically range between approximately 48 and 69 degrees Fahrenheit. The project area experiences a strong maritime influence and coastal fog is common in the summer due to cool ocean temperatures and warm inland air flows.

Soils within the western half of the study area are composed of Los Osos loam, 15 to 30 percent slopes. Soils within the eastern half of the study area are composed of Lodo clay loam, 30 to 50 percent slopes. A small portion of Xerorthents escarpment occurs on the coastal bluffs along the southern boundary of the study area. Hydric soils are not present within the study area. A soil map is provided in Figure 3. Most of the study area is within the Meadow Creek-Frontal Pacific Ocean Watershed, but the easternmost portion along the access road and Ana Bay Road is within the Lower San Luis Obispo Creek Watershed; both watersheds are within Hydrologic Unit 12. The study area does not contain previously mapped waters of the United States according to USFWS's National Wetlands Inventory; however, estuarine and marine wetland associated with San Luis Obispo Creek and the Pacific Ocean are in close proximity to the study area (Figure 2).

The study area is located in an entirely upland setting. The vegetation community present is best classified as California sagebrush scrub (*Artemisia californica-Baccharis pilularis/Leymus condensatus* Shrubland Alliance Association) (Sawyer et al., 2009). Shrubs observed included California sagebrush (*Artemisia californica*), coyote brush (*Baccharis pilularis*), bush monkeyflower (*Mimulus aurantiacus*), coastal goldenbush (*Isocoma menziesii* var. *vernonioides*), and giant wildrye (Leymus condensatus). The herb layer observed in the study area generally consisted of scattered occurrences of exotic herbs such as onionweed (*Asphodelus fistulosus*) and nonnative grasses such as various bromes (*Bromus* spp.) and fescues (*Festuca* spp.). These species grow in the interstitial spaces between the shrubs and within the roadside drainage ditches and erosional features. Several coast live oaks (*Quercus agrifolia*) grow on the hillside above the erosional features and along the access road to Ana Bay Road. No riparian or hydrophytic vegetation is associated with the study area.

The project area does not lie within designated critical habitat for federally listed species; however, designated critical habitat for tidewater goby (*Eucyclogobius newberryi*) is located approximately adjacent to the project area in San Luis Obispo Creek. No active bird nests were observed. One large intact abalone (*Haliotus* sp.) shell was found within the bed of one of the erosional features.

RESULTS

The source of water for the entire project area is storm water runoff. A series of roadside drainage ditches along the main access road were constructed to collect runoff from the access road and sheet flow from the hillsides to avoid washing out the road (Figure 4). These ditches follow the contour of the inland side of the road conveying flow downhill to several different culverts.

A high density polyethylene (HDPE) culvert (Culvert 1) in the northwestern portion of the project area conveys flow from the top of the hill, under the access road, and dissipates flow onto the hillside west of the road. The roadside drainage ditch starts again immediately downslope until it reaches a small basin with 2 culverts (Culvert Collection Basin 1) near the grove of coast live oak trees. This basin collects flow from the roadside drainage ditch and sheet flows from the steep hillside above. From here, an HDPE culvert (Culvert 2) conveys the flow under the road and onto the hillside below where it follows a topographical fold in the slope, thus creating an erosional gully

_

¹ USDA, Natural Resources Conservation Service (2015)

(Figures 4 and 5). A corrugated metal pipe (CMP) culvert (Culvert 3) collects overflow from Culvert Collection Basin 1 and conveys flow under the road and onto the hillside. This flow has created a braided erosional feature which mostly dissipates onto the hillside, but at least one braid connects with the erosional feature from Culvert 2 in the gully. This combined erosional feature continues downslope to another small basin with 2 culverts (Culvert Collection Basin 2) located at the top of the bluff above Avila Beach Drive (outside the property boundary and project area). From here, an HDPE culvert (Culvert 4) conveys the main flow west under an abandoned access road/erosion control terrace. Flow is directed down the bluff via this culvert and a series of two CMP standpipes, the lower of which is located along Avila Beach Drive. From here, an HDPE culvert conveys flow under Avila Beach Drive and has it's outfall in the shoreline protection rocks along the ocean. The second culvert (Culvert 5) at Culvert Collection Basin 2 conveys overflow via an above ground HDPE pipe which extends down the bluff face and terminates with a small perpendicular HDPE pipe which acts as an energy dissipating device before overflows are directed onto the shoulder of Avila Beach Drive. This overflow culvert does not connect with the ocean.

After Culvert Collection Basin 1, the roadside drainage ditch starts again and follows the inland shoulder of the access road until it reaches Ana Bay Road. From here a CMP culvert (Culvert 6) conveys flow under Ana Bay Road and down the hillside to a concrete ditch along the Avila Beach Golf Resort tennis courts (outside the property boundary and project area). This ditch empties into the mouth of San Luis Obispo Creek.

None of the roadside drainage ditches or the erosional features exhibited an OHWM; however, a defined scoured bed and erosion bank was observed due to the ephemeral flows these features convey. The roadside drainage ditches exhibit a defined bed and bank mostly at their connection with a culvert, but not for the duration of their courses. The erosional feature (Feature 1) associated with Culvert 2 exhibited a scoured bed that varied in width from 6 inches to 6 feet and erosion cut banks that varied from 1 to 10 feet (Transect 2). The erosional feature (Feature 2) associated with Culvert 3 exhibited a scoured bed that varied in width from 6 inches to 1 foot and banks that varied from 1 to 3 feet (Transect 3). The combined erosional features associated with Culverts 2 and 3 exhibited a scoured bed that varied in width from 1 to 3 feet and banks that varied from 3 to 10 feet (Transect 1). The hillside supporting the oak trees above Culverts 2 and 3 is a topographical fold; however, there is no discernable hydrologic feature and it appears that water sheet flows down the hillside during rain events.

The sides (i.e., banks) of the erosional features (especially in the gully) have slumped off leaving the bed and banks mostly unvegetated. Otherwise the features consist of upland species associated with coastal sage scrub. Soil pits were not dug because none of the features are natural hydrologic features and there was no hydrophytic vegetation. The study area is extremely unlikely to support hydric soils and does not contain wetlands as defined by the Corps or the CCC.

Representative photographs are included at the end of this report.

JURISDICTIONAL STATUS DISCUSSION

Potentially jurisdictional features within the study area are identified below in Table A and shown in Figures 4 and 5. The study area does not contain any features subject to federal Clean Water Act

(CWA) jurisdiction, as confirmed by the Corps Approved Jurisdictional Determination issued February 7, 2018 (Attachment C).

Potentially Jurisdictional Resources within the Study Area

Agustia Resource	Cowardin Type	Vegetation	Latitude,	Non-wetland Waters of the State ¹		Streambed and Bank
Aquatic Resource			Longitude	Acres	Linear Feet	(acres)
Feature 1	N/A	Coastal sage scrub	35.1791, -120.7429	0.013	321.02	0.033
Feature 2	N/A	Coastal sage scrub	35.1790, -120.7426	0.004	167.41	0.006
	0.017	488.43	0.039			

Source: LSA 2017

¹ No Waters or Wetland Waters of the United States

N/A: Not Applicable

The findings and conclusions presented in this report, including the location and extent of areas subject to regulatory jurisdiction, represent the professional opinion of the consultant biologists. With the exception of Corps jurisdiction which has been confirmed to be absent from the project site, conclusions regarding potential CDFW/RWQCB/CCC jurisdiction in this report should be considered preliminary and at final discretion of the applicable resource agencies.

UNITED STATES ARMY CORPS OF ENGINEERS JURISDICTION

No hydrophytic vegetation or riparian, hydric soils, and/or wetland hydrology is present within the survey area. No wetlands occur with the survey area.

Definitive OHWMs were not observed within the study area; however, three transects in order to identify the lateral limits of the features were evaluated. San Luis Obispo Creek and the Pacific Ocean, which exist outside of the study area, are considered by the Corps to be traditional navigable waters of the United States.

The roadside drainage ditches in the project area are nontidal drainage ditches excavated on dry land for the purpose of draining storm water runoff from upland areas. One of these ditches has resulted in creation of an erosional gully by collecting runoff. There is no current or prehistoric natural drainage feature up or downstream of the study area. Therefore, the roadside drainage ditches and culvert system did not replace a natural drainage. Under natural conditions, runoff from the hillsides would be in the form of sheet flow over the coastal bluffs with potentially ephemeral flows in the topographical fold only during extreme rain events.

According to the Rapanos guidance (Corps 2008b), the Corps generally will not assert jurisdiction over roadside ditches and "swales or erosional features (e.g., gullies, small washes characterized by low volume, infrequent, or short duration flow)." In February 2018, the Corps issued an Approved Jurisdictional Determination for the project that concludes there are no waters of the United States within CWA or Rivers and Harbors Act jurisdiction present on the project site (Attachment C).

REGIONAL WATER QUALITY CONTROL BOARD

There is currently no approved guidance for delineating areas potentially subject to RWQCB jurisdiction. Generally, areas subject to RWQCB regulation are typically determined to coincide with areas subject to Corps jurisdiction as recommended by the State Water Resources Control Board's September 2004 Workplan. CWA jurisdiction has been determined to be absent by the Corps. However, the RWQCB may assert authority over some of the delineated features as "waters of the State" subject to waste discharge requirements pursuant to the Porter-Cologne Act.

CALIFORNIA DEPARTMENT OF FISH AND WILDLIFE JURISDICTION

The CDFW, through provisions of the California Fish and Game Code (Section 1600 et seq.), is empowered to issue agreements for any alteration of a river, stream, or lake where fish or wildlife resources may be adversely affected. Streams (and rivers) are defined by the presence of a channel bed and banks and at least an intermittent flow of water.

Although no features in the study area exhibited an OHWM, defined bed and banks were evident in the erosional features making them potentially subject to the jurisdiction of the CDFW per Section 1602 of the California Fish and Game Code. However, the beds of the erosional features do not support wetland or riparian vegetation; instead the vegetation consists of upland species associated with California sagebrush scrub vegetation that is essentially the same as the adjacent areas. The CDFW may choose not to assert jurisdiction due to the ecological similarities of the erosional features with their immediately surrounding upland habitat and lack of importance to fish and wildlife resources that are normally associated with streams. As shown in Table A, the total acreage of potential CDFW jurisdiction within the study area is 0.039 acre.

CALIFORNIA COASTAL COMMISSION

The project area is located within the Coastal Zone. Therefore, through provisions of the California Coastal Act (CCA), the CCC is empowered to issue a Coastal Development Permit (CDP) for many projects located within the Coastal Zone. In areas where a local entity has a certified Local Coastal Program (LCP), the local entity (e.g., the County) can issue a CDP only if it is consistent with the LCP. The CCC, however, has appeal authority for portions of LCPs and retains jurisdiction over certain public trust lands and in areas without an LCP. The entire project area is located within the San Luis Bay Planning Area of the LCP.

Areas within the coastal zone exhibiting a stream bank that is potentially subject to CDFW jurisdiction could also be considered for designation as streams under the CCA. However, none of the features within the project area are identified as streams on the USGS quadrangle map or in the LCP, and they do not exhibit significant habitat value beyond that of the contiguous uplands; therefore, they should not be considered as streams under the CCA. No areas satisfy the CCC wetland criteria.

CONCLUSIONS

The roadside drainage ditches and erosional features are caused by concentrating runoff into ditches and culverts which have resulted in features with discontinuous scour beds and erosion banks and that connect to the ocean after passing through a series of culverts.

The Corps has determined that the project site does not contain waters of the United States within CWA or Rivers and Harbors Act jurisdiction. Although CWA jurisdiction has been determined to be absent by the Corps, the RWQCB may assert authority over waters of the State pursuant to the Porter-Cologne Water Quality Control Act, which would require compliance with applicable waste discharge requirements. The project may also require a California Fish and Game Code Section 1602 Streambed Alteration Agreement from the CDFW, although the delineated features do not support riparian vegetation or resources typically associated with rivers or streams.

The project will require a Stormwater Control Plan in compliance with the requirements of the SWRCB Phase II Small MS4 Permit and coverage under and preparation of a Stormwater Pollution Prevention Plan in accordance with the requirements of the SWRCB Construction General Permit. If groundwater dewatering during construction is required, which depends on the depth of groundwater and depth of excavation, the project may require coverage under the Central Coast RWQCB General Permit For Discharges With Low Threat To Water Quality.

Sincerely,

LSA ASSOCIATES, INC.

Matthew Willis Bo Gould Senior Biologist Biologist

REFERENCES

- Baldwin, Bruce G. (Convening Editor). 2012. The Jepson Manual: Vascular Plants of California, Second Edition. Berkeley, CA. University of California Press.
- California Department of Fish and Game, Environmental Services Division. 1994. A Field Guide to Lake and Streambed Alteration Agreements Sections 1600–1607 California Fish and Game Code.
- _____. July 2, 1990. CDFG Memo: Jurisdictional Issues in the Application of Fish and Game Code Sections 1601 and 1603.
- Environmental Laboratory. 1987. *Corps of Engineers Wetlands Delineation Manual*. Technical Report Y-87-1. United States Army Engineer Waterways Experiment Station, Vicksburg, MS.
- Lichvar, R.W., M. Butterwick, N.C. Melvin, and W.N. Kirchner. 2014. Arid West 2014 Regional Wetland Plant List. From The National Wetland Plant List: 2014 update of wetland ratings. Phytoneuron 2014-41: 1–42. Published 2 April 2014. ISSN 2153 733X.
- Lichvar, Robert et al. Cold Regions Research and Engineering Laboratory. 2008. *A Field Guide to the Identification of the Ordinary High Water Mark in the Arid West Region of the Western United States*. United States Army Corps of Engineers Research and Development Center. Hanover, NH.
- _____. Cold Regions Research and Engineering Laboratory. July 2010. Updated Datasheet for the Identification of the Ordinary High Water Mark (OHWM) in the Arid West Region of the Western United States. United States Army Corps of Engineers Research and Development Center. Hanover, NH.
- Natural Resource Conservation Service. 2015. National Hydric Soils List (http://www.nrcs.usda.gov/wps/portal/nrcs/main/soils/use/hydric/).
- Sawyer, J.O., T. Keeler-Wolf, and J.M. Evens. 2009. *A Manual of California Vegetation, Second Edition*. California Native Plant Society, Sacramento, CA.
- State Water Resources Control Board. September 2004. "Workplan: Filling in the Gaps in Wetland Protection."
- United States Army Corps of Engineers. Environmental Laboratory. 1987. Technical Report Y-97-1. In: United States Army Corps of Engineers Wetlands Delineation Manual. United States Army Corps of Engineers Waterways Experiment Station. Vicksburg, MS.
- ______. 2008a. Regional Supplement to the Corps of Engineers Wetland Delineation Manual: Arid West Region (Version 2.0). United States Army Corps of Engineers Research and Development Center. Vicksburg, MS.
- _____. 2008b. CECW-OR Memorandum: Clean Water Act Jurisdiction Following the United States Supreme Court's Decision in Rapanos v. United States & Carabell v. United States.

REPRESENTATIVE SITE PHOTOGRAPHS



Photo 1. Roadside drainage ditch and Culvert 1 in northwestern portion of the project area, facing south.



Photo 2. Roadside drainage ditch and Culvert Collection Basin1, facing southeast.



Photo 3. Roadside drainage ditch and Culvert Collection Basin1, facing southeast.



Photo 4. Erosion feature downslope of Culvert 2 where a gully has been created, facing southwest.



Photo 5. Transect 2 in the erosional feature downslope of Culvert 2, facing northeast.



Photo 6. Bed of Transect 2. Note the lack of riparian or hydrophytic vegetation.



Photo 7. Erosional feature downslope of Culvert 3, facing southwest. The gully is west of this erosional feature.



Photo 8. Transect 2 in the erosional feature downslope of Culvert 3, facing north.



Photo 9. Bed of Transect 3. Note the lack of riparian or hydrophytic vegetation.



Photo 10. Erosional feature downslope of Culvert 3 where it connects with the gully, facing east.



Photo 11. Erosional feature in the gully, facing north. Note the presence of debris in the bed of the gully.



Photo12. Bed of the erosional feature in the gully. Note the lack of hydrophytic vegetation.



Photo 13. Transect 3 in the erosional feature in the gully, facing south.



Photo 14. Bed of Transect 3. The bed is deeply incised here.



Photo 15. Culvert Collection Basin 2 at the end of the erosional feature in the gully, facing southwest.




Photo 16. Culvert 4 in Culvert Collection Basin 2 that conveys flow down the coastal bluff (under an abandoned access road/erosion control terrace) to a series of standpipes before crossing under Avila Beach Drive and emptying into the ocean, facing west.



Photo 17. Culvert 4 outfall under Avila Beach Drive, facing west.



Photo 18. Overflow culvert (Culvert 5) from Culvert Collection Basin 2 conveying flow down the coastal bluff and onto the shoulder of Avila Beach Drive, facing north.



Photo 19. Roadside drainage ditch near Ana Bay Road, facing northwest.

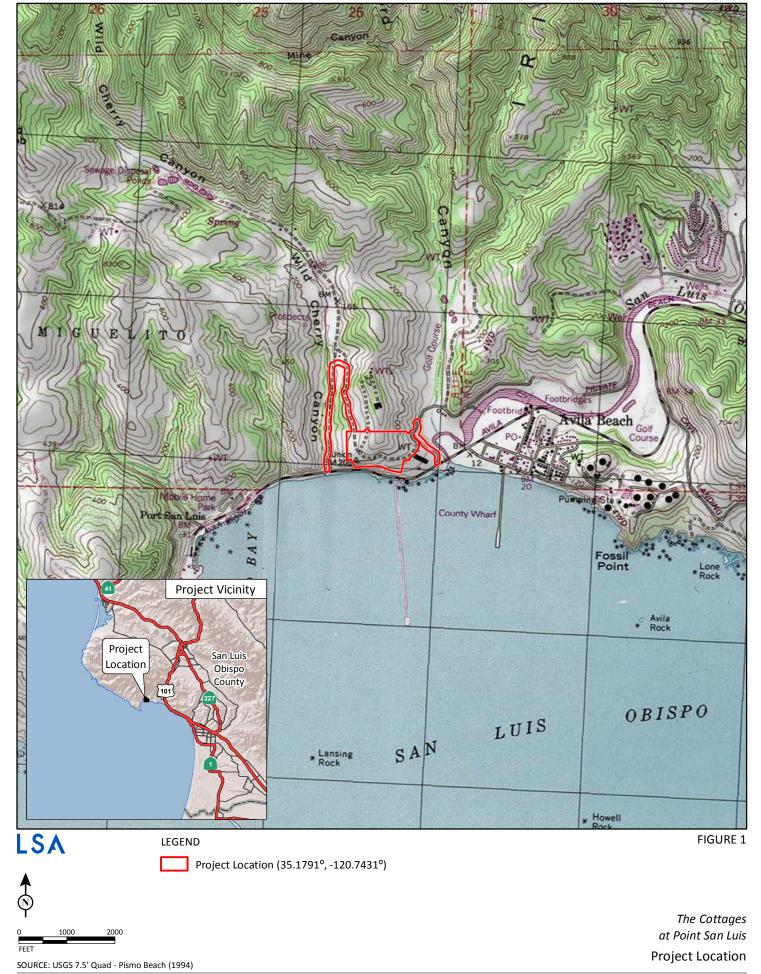


Photo 20. Concrete ditch along the Avila Beach Golf Resort tennis courts, facing south. The ditch conveys flow from the roadside drainage ditch which empties into the mouth of San Luis Obispo Creek just downstream of this location.



ATTACHMENT A

FIGURES 1-5

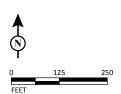












Standpipe Roadside Drainage Ditch

Culvert Survey Area

Property (Approximately 22 acres) --- Erosional Features

The Cottages at Point San Luis

Delineation Overview Map

SOURCE: Bing (2017)

^{*} USACE Approved Jurisdictional Determination (2/7/18) states that no waters of the U.S. occur on the project site.



I:\SOM1601\GIS\MXD\JD\JD_Detail.mxd (3/7/2018)

SOURCE: Bing (2017)



ATTACHMENT B

COMPLETED OHWM SHEETS

Arid West Ephemeral and Intermittent Streams OHWM Datasheet

Project:	Date: Aug 4, 3017 Time:
Project Number:	Town: Avila Beach State: Ca-
Stream: on named drawage	Photo begin file#: Photo end file#:
Investigator(s): Matt Willis, LAUREN (now
Y N Do normal circumstances exist on the site?	Location Details: Avila Beach Drine Man Calfaly Pier
Y ☑/N ☐ Is the site significantly disturbed?	Projection: Datum: Coordinates:
Potential anthropogenic influences on the channel syst	tem: Eros goral Channel
alastel from authority un	de dirt road ge-bore
drange. Ephemeral, onl	y Hous from Town.
Brief site description: Steep Slope /	Natural rungs seems to
drainge. Ephemeral, onl Brief site description: Steep Slope, 1 be sheet Slow down 5/gels. The result of water concentration	his drainge formed as a
Checklist of resources (if available):	
Aerial photography Stream gag	
Dates: Gage num	
Topographic maps Period of r	- Annie de Santie de Santi
	y of recent effective discharges
l	s of flood frequency analysis
	ecent shift-adjusted rating
	neights for 2-, 5-, 10-, and 25-year events and the
	ecent event exceeding a 5-year event
Global positioning system (GPS)	
Other studies	
Hydrogeomorphic F	Floodplain Units
Active Floodplain	Low Terrace
Low-Flow Channels	OHWM Paleo Channel
Procedure for identifying and characterizing the flood	plain units to assist in identifying the OHWM:
1. Walk the channel and floodplain within the study area	
vegetation present at the site. 2. Select a representative cross section across the channel.	Draw the cross section and label the floodplain units
3. Determine a point on the cross section that is character	
a) Record the floodplain unit and GPS position.	istic of one of the hydrogeomorphic hoodplain units.
b) Describe the sediment texture (using the Wentworth	class size) and the vegetation characteristics of the
floodplain unit.	orange of the transfer of the control of the contro
c) Identify any indicators present at the location.	
4. Repeat for other points in different hydrogeomorphic fl	loodulain units across the cross section
5. Identify the OHWM and record the indicators. Record	1
Mapping on aerial photograph	GPS
Digitized on computer	Other:

Project ID:	Cross section ID:	Consect Date: 06-84-17 Time: 11,40
Cross section drawin	<u>ıg</u> :	NE Flowing Etowest
Hills are	10' SAN	E to west
NNG, C. Soul		OHUM Ephemeral
Top of Blay		
		sed Nd'wide - varies in channel
OHWM-BED/BAN	K	
GPS point: 35, 1786,	,-120,7427	
Indicators:	••	
Change in vege	2.4	Break in bank slope Other:
Change in vege	tation cover	Other: Other:
Comments: Ecosion		
on lower	Stee	op bales. No vegetation
banes and	an one ste	ep bails. No vegetation sed. Upland species outruse
	Tr II	
	Low-Flow Channel	☐ Active Floodplain ☐ Low Terrace
GPS point:		
Characteristics of the flo	odnlain unit:	
Average sediment texture Total veg cover:	re: Cobble - Son	
Community successional		rub:% Herb:%
NA Early (herbaceo	us & seedlings)	☐ Mid (herbaceous, shrubs, saplings) ☐ Late (herbaceous, shrubs, mature trees)
Indicators:	ANY SEC	•
☐ Mudcracks		Soil development
☐ Ripples☐ Drift and/or deb	wia.	Surface relief Other:
Presence of bed		Other:
Benches		Other:
Comments:	ed 1, thin 1	lager of news present in
bes.		

Project ID:	Cross section ID:	Date:	Time:
Floodplain unit:	Low-Flow Channel	Active Floodplain	☐ Low Terrace
GPS point:		None	
Community succession NA	ture:	hrub:% Herb:% Mid (herbaceous, shrubs, Late (herbaceous, shrubs,	1 0 /
Indicators:		Soil development Surface relief Other: Other: Other:	
Will and a supplier			
Floodplain unit: GPS point:		☐ Active Floodplain	Low Terrace
Community succession NA	ure:%	hrub:% Herb:% Mid (herbaceous, shrubs, Late (herbaceous, shrubs,	
Indicators: Mudcracks Ripples Drift and/or de Presence of be Benches		Soil development Surface relief Other: Other: Other:	
Mon - new	inge is thro	of slope regeto	tele with

Project ID: Cross section ID: Taxed 2 Date	: Time:
Cross section drawing: Road a culured - From auant 25 " from tronsect one deeps channel ~ 1" w	N: Slow I hest I wastales (ocean)
OHWM BED/BANK	
GPS point: 35.1791, -120.7429	
Indicators: ☐ Change in average sediment texture ☐ Break in bank ☐ Change in vegetation species ☐ Other: ☐ Change in vegetation cover ☐ Other:	
Comments: Erosion Everyl, barb present, define barbs no DHWM jidicatur. So erodale Shale or maine terroce,	exposed Sails
Floodplain unit:	ain Low Terrace
Characteristics of the floodplain unit: Average sediment texture: Total veg cover: % Tree: % Shrub: % Herb: Community successional stage: NA Mid (herbaceon	
Indicators: Mudcracks Ripples Drift and/or debris Presence of bed and bank Benches Soil developme Surface relief Other: Other: Other:	
Comments: No vegetation in Flow Cha about I' wide with- larger was, by types of Flows dury vain eye	unel. Narrow, Likely Ly, int
o for o the	y w

Project ID:	Cross section ID:	Date:	Time:
Floodplain unit:	Low-Flow Channel	Active Floodplain	Low Terrace
GPS point:			
Characteristics of the			
Average sediment tex	xture:%	0/ 17 1	
Total veg cover:	% Tree:% Snr	rub:% Herb:%	
Community succession	onal stage:		
☐ NA	- 0 11:000)	Mid (herbaceous, shrubs,	·
☐ Early (nerva-	ceous & seedlings)	Late (herbaceous, shrubs,	, mature trees)
Indicators:			
Mudcracks		Soil development	
Ripples		Surface relief	
Drift and/or	dehris	Company of the control of the contro	
A STATE OF THE PARTY OF THE PAR	bed and bank	Other:	
Benches	Jed and bank	Other:	
Comments:			
Floodplain unit:	☐ Low-Flow Channel	Active Floodplain	☐ Low Terrace
I took passar water	LI LUW-110W Chamier	_ nouve 1,000apium	LI LOW TOTACC
GPS point:			
01 × po			
Characteristics of the	floodplain unit:		
Average sediment tex	ture:		
Total veg cover:	% Tree:% Shr	ub:% Herb:%	
Community succession			
□ NA	-	☐ Mid (herbaceous, shrubs,	saplings)
Early (herbac	ceous & seedlings)	Late (herbaceous, shrubs,	, mature trees)
2007 2009	3607 33	5005	8
Indicators:			
☐ Mudcracks		Soil development	
Ripples		Surface relief	
Drift and/or o		Other:	
Presence of b	oed and bank	Other:	
Benches		Other:	
Comments:	2 /	1 0	2
(/p)	land Slopers	are vegetate e scrub.	20
		0	
1.11:11	Cocold Sex	e Scrub.	
W/ Ju	0		

Project ID: Cross section ID:	Cesel 3 Date: Aug 4, 2017 Time:
Cross section drawing:	E Road
N 25 from culvert while 31 PEB.	3 NE TE Road J W OCEAN
Upland is (oustal Sous + glasses 1' bed	Jones arrual gosos rooted ir channel
OHWM BED/BANK	
GPS point: 35.1790, -120.7426	
Indicators: Change in average sediment texture Change in vegetation species Change in vegetation cover	Break in bank slope Other: Other:
Comments: Erosian channel 4	hop yolad slapes.
Floodplain unit: Low-Flow Channel	☐ Active Floodplain ☐ Low Terrace
GPS point:	
Characteristics of the floodplain unit: Average sediment texture:	b: 3 % Herb: 7 % Mid (herbaceous, shrubs, saplings) Late (herbaceous, shrubs, mature trees)
Indicators: Mudcracks Ripples Drift and/or debris Presence of bed and bank Benches	Soil development Surface relief Other: Other: Other:
Comments: Grasses Bronus mad one distable spic on ed on bour	B. diend, Brown Catharticus 32 g barde, and Isocare

Project ID:	Cross section ID:	Date:	Time:
Floodplain unit:	Low-Flow Channel	Active Floodplain	Low Terrace
CDS			
GPS point:			
Characteristics of the			
Average sediment text	ture:%		
Total veg cover:	% Tree: % Shr	ub:% Herb:%	
Community succession	nal stage:		
□ NA		Mid (herbaceous, shrubs	
Early (herbac	eous & seedlings)	Late (herbaceous, shrubs	s, mature trees)
Tradicatana			
Indicators: Mudcracks		Coil dayslorment	
Ripples		Soil development Surface relief	
Drift and/or d	ehris		
Presence of b		Other:	And the same of th
Benches	ed and bank	Other:	
Comments:			
Floodplain unit:	Low-Flow Channel	☐ Active Floodplain	☐ Low Terrace
GPS point:			
Characteristics of the	Toodulain unit.		
Characteristics of the f Average sediment text	_		
		ıb:% Herb:%	
Community succession		10	
□ NA	iai stage.	Mid (herbaceous, shrubs	sanlings)
The second care areas and	eous & seedlings)	Late (herbaceous, shrubs	1 0 /
Duriy (nerode)	ous & seedings)	Late (Herbaccous, Sinubs	s, mature trees)
Indicators:			
Mudcracks		Soil development	
Ripples		Surface relief	
Drift and/or de	ebris	Other:	
Presence of be	ed and bank	Other:	
Benches		Other:	
Comments:			
Unla	and orilaid - Co	rules 15 Cac	of I sout
V	6		
med ho	Alexan - species	in (restely gre	77200
ZUGA VE	The Greno	//)
	*		



ATTACHMENT C

CORPS APPROVED JURISDICTIONAL DETERMINATION



DEPARTMENT OF THE ARMY

LOS ANGELES DISTRICT, U.S. ARMY CORPS OF ENGINEERS 2151 ALESSANDRO DRIVE, SUITE 110 VENTURA, CALIFORNIA 93001-3766

February 7, 2018

SUBJECT: Approved Jurisdictional Determination

T.J. Gamble Senior Vice President Somera Capital Management, LLC 115 West Canon Perdido Street Santa Barbara, California 93101

Dear Mr. Gamble:

I am responding to your request (File No. SPL-2017-00624-GLH), for a Department of the Army jurisdictional determination (JD) for the Cottages at Port San Luis Project site (lat. 35.179493°N, long. -120.744065°W) located in the city of Avila Beach, San Luis Obispo County, California.

The Corps' evaluation process for determining whether or not a Department of the Army permit is needed involves two tests. If both tests are met, a permit would likely be required. The first test determines whether or not the proposed project is located within the Corps' geographic jurisdiction (i.e., it is within a water of the United States). The second test determines whether or not the proposed project is a regulated activity under Section 10 of the Rivers and Harbors Act or Section 404 of the Clean Water Act. This evaluation pertains only to geographic jurisdiction.

Based on available information, I have determined waters of the United States do not occur on the project site. The basis for our determination can be found in the enclosed Approved Jurisdictional Determination (JD) form.

This letter includes an approved jurisdictional determination for the Cottages at Port San Luis Project site. If you wish to submit new information regarding this jurisdictional determination, please do so within 60 days. We will consider any new information so submitted and respond within 60 days by either revising the prior determination, if appropriate, or reissuing the prior determination. If you object to this or any revised or reissued jurisdictional determination, you may request an administrative appeal under Corps regulations at 33 CFR Part 331. Enclosed you will find a Notification of Appeal Process (NAP) fact sheet and Request for Appeal (RFA) form. If you wish to appeal this decision, you must submit a completed RFA form within 60 days of the date on the NAP to the Corps South Pacific Division Office at the following address:

Tom Cavanaugh Administrative Appeal Review Officer U.S. Army Corps of Engineers South Pacific Division, CESPD-PDS-O, 2042B 1455 Market Street San Francisco, California 94103-1399

In order for an RFA to be accepted by the Corps, the Corps must determine that it is complete, that it meets the criteria for appeal under 33 CFR Part 331.5 (see below), and that it has been received by the Division Office by **April 8, 2018**.

This determination has been conducted to identify the extent of the Corps' Clean Water Act jurisdiction on the particular project site identified in your request, and is valid for five years from the date of this letter, unless new information warrants revision of the determination before the expiration date. This determination may not be valid for the wetland conservation provisions of the Food Security Act of 1985. If you or your tenant are USDA program participants, or anticipate participation in USDA programs, you should request a certified wetland determination from the local office of the Natural Resources Conservation Service prior to starting work.

Thank you for participating in the regulatory program. If you have any questions, please contact Jerry Hidalgo at (805) 585-2145 or via e-mail at Gerardo.L.Hidalgo@usace.army.mil. Please help me to evaluate and improve the regulatory experience for others by completing the customer survey form at http://corpsmapu.usace.army.mil/cm_apex/f?p=regulatory_survey.

Sincerely,

Antal Szijj Team Lead Ventura Field Office Regulatory Division

Enclosures

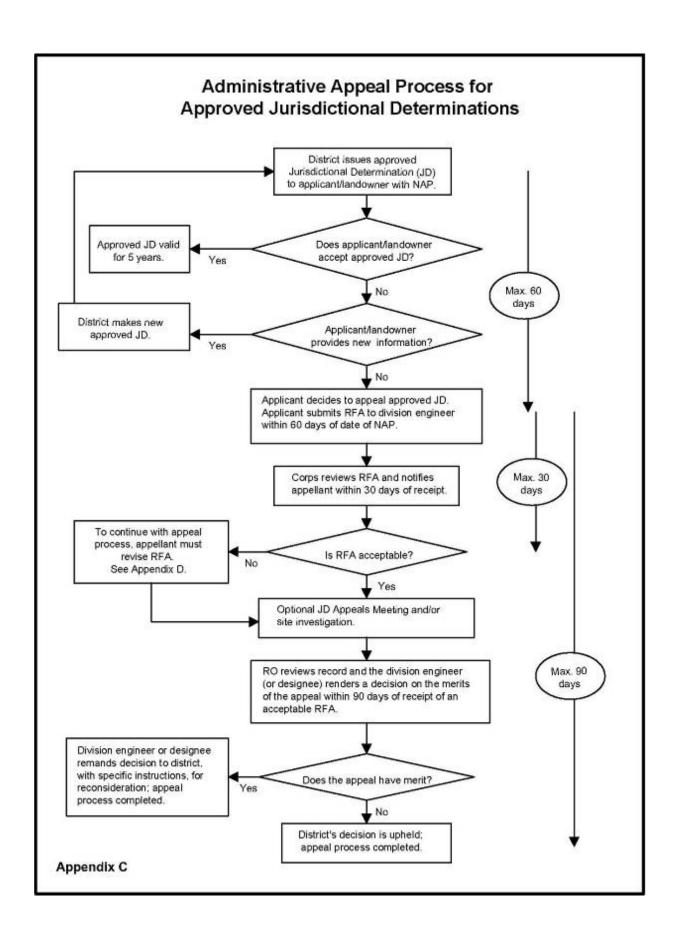
	NOTIFICATION OF ADMINISTRATIVE A REQUEST FO		S AND
Applicant: Somera Capital Management, LLC File No.: SPL-2017-00624-GLH		Date: February 7,	
Attn: Mr. T.	^c .J. Gamble	THE NO.: SFL-2017-00024-GEH	2018
Attached is:			See Section below
INIT	TIAL PROFFERED PERMIT (Standard Permit of	or Letter of permission)	A
PRO	OFFERED PERMIT (Standard Permit or Letter or	f permission)	В
PER	MIT DENIAL		C
X APP	PROVED JURISDICTIONAL DETERMINATION)N	D
PRE	LIMINARY JURISDICTIONAL DETERMINA	TION	Е

SECTION I - The following identifies your rights and options regarding an administrative appeal of the above decision. Additional information may be found at http://www.usace.army.mil/cecw/pages/reg_materials.aspx or Corps regulations at 33 CFR Part 331.

A: INITIAL PROFFERED PERMIT: You may accept or object to the permit.

- ACCEPT: If you received a Standard Permit, you may sign the permit document and return it to the district engineer for final authorization. If you received a Letter of Permission (LOP), you may accept the LOP and your work is authorized. Your signature on the Standard Permit or acceptance of the LOP means that you accept the permit in its entirety, and waive all rights to appeal the permit, including its terms and conditions, and approved jurisdictional determinations associated with the permit.
- OBJECT: If you object to the permit (Standard or LOP) because of certain terms and conditions therein, you may request that the permit be modified accordingly. You must complete Section II of this form and return the form to the district engineer. Your objections must be received by the district engineer within 60 days of the date of this notice, or you will forfeit your right to appeal the permit in the future. Upon receipt of your letter, the district engineer will evaluate your objections and may: (a) modify the permit to address all of your concerns, (b) modify the permit to address some of your objections, or (c) not modify the permit having determined that the permit should be issued as previously written. After evaluating your objections, the district engineer will send you a proffered permit for your reconsideration, as indicated in Section B below.
- B: PROFFERED PERMIT: You may accept or appeal the permit
- ACCEPT: If you received a Standard Permit, you may sign the permit document and return it to the district engineer for final
 authorization. If you received a Letter of Permission (LOP), you may accept the LOP and your work is authorized. Your signature
 on the Standard Permit or acceptance of the LOP means that you accept the permit in its entirety, and waive all rights to appeal the
 permit, including its terms and conditions, and approved jurisdictional determinations associated with the permit.
- APPEAL: If you choose to decline the proffered permit (Standard or LOP) because of certain terms and conditions therein, you may appeal the declined permit under the Corps of Engineers Administrative Appeal Process by completing Section II of this form and sending the form to the division engineer (address on reverse). This form must be received by the division engineer within 60 days of the date of this notice.
- C: PERMIT DENIAL: You may appeal the denial of a permit under the Corps of Engineers Administrative Appeal Process by completing Section II of this form and sending the form to the division engineer (address on reverse). This form must be received by the division engineer within 60 days of the date of this notice.
- D: APPROVED JURISDICTIONAL DETERMINATION: You may accept or appeal the approved JD or provide new information.
- ACCEPT: You do not need to notify the Corps to accept an approved JD. Failure to notify the Corps within 60 days of the date of this notice, means that you accept the approved JD in its entirety, and waive all rights to appeal the approved JD.
- APPEAL: If you disagree with the approved JD, you may appeal the approved JD under the Corps of Engineers Administrative Appeal Process by completing Section II of this form and sending the form to the division engineer (address on reverse). This form must be received by the division engineer within 60 days of the date of this notice.
- E: PRELIMINARY JURISDICTIONAL DETERMINATION: You do not need to respond to the Corps regarding the preliminary JD. The Preliminary JD is not appealable. If you wish, you may request an approved JD (which may be appealed), by contacting the Corps district for further instruction. Also you may provide new information for further consideration by the Corps to reevaluate the JD.

SECTION II - REQUEST FOR APPEAL or OBJECTIONS TO	AN INITIAL PROFFERED PE	RMIT
REASONS FOR APPEAL OR OBJECTIONS: (Describe you	ir reasons for appealing the decision	on or your objections to
an initial proffered permit in clear concise statements. You may attach		
reasons or objections are addressed in the administrative record.)		res clarify where your
reasons of objections are addressed in the administrative record.)		
ADDITIONAL INFORMATION: The appeal is limited to a review of t	he administrative record, the Corp	s memorandum for the
record of the appeal conference or meeting, and any supplemental infor		
clarify the administrative record. Neither the appellant nor the Corps m		
However, you may provide additional information to clarify the location		
record.	if of information that is already in t	ine defining that ve
	¥	
POINT OF CONTACT FOR QUESTIONS OR INFORMATION		
If you have questions regarding this decision and/or the appeal process you	If you only have questions regarding	the appeal process you
may contact:	may also contact:	
Gerardo L. Hidalgo	Thomas J. Cavanaugh	
North Coast Branch	Administrative Appeal Review C	Officer
Regulatory Division	U.S. Army Corps of Engineers	
U.S. Army Corps of Engineers	South Pacific Division	
2151 Alessandro Drive, Suite 110	1455 Market Street, 2052B	1200
Ventura, California 93001	San Francisco, California 94103	
Phone: 805-585-2145, FAX 805-585-2154	Phone: 415-503-6574, FAX 415-	
Email: Gerardo.L.Hidalgo@usace.army.mil	Email: Thomas.J.Cavanaugh	
RIGHT OF ENTRY: Your signature below grants the right of entry to		
consultants, to conduct investigations of the project site during the cour		be provided a 15 day
notice of any site investigation, and will have the opportunity to particip	pate in all site investigations.	
	Date:	Telephone
	240.	-
		number:
Signature of appellant or agent.		



§ 331.5 Criteria.

- (a) Criteria for appeal —(1) Submission of RFA. The appellant must submit a completed RFA (as defined at §331.2) to the appropriate division office in order to appeal an approved JD, a permit denial, or a declined permit. An individual permit that has been signed by the applicant, and subsequently unilaterally modified by the district engineer pursuant to 33 CFR 325.7, may be appealed under this process, provided that the applicant has not started work in waters of the United States authorized by the permit. The RFA must be received by the division engineer within 60 days of the date of the NAP.
- (2) Reasons for appeal. The reason(s) for requesting an appeal of an approved JD, a permit denial, or a declined permit must be specifically stated in the RFA and must be more than a simple request for appeal because the affected party did not like the approved JD, permit decision, or the permit conditions. Examples of reasons for appeals include, but are not limited to, the following: A procedural error; an incorrect application of law, regulation or officially promulgated policy; omission of material fact; incorrect application of the current regulatory criteria and associated guidance for identifying and delineating wetlands; incorrect application of the Section 404(b)(1) Guidelines (see 40 CFR Part 230); or use of incorrect data. The reasons for appealing a permit denial or a declined permit may include jurisdiction issues, whether or not a previous approved JD was appealed.
- (b) Actions not appealable. An action or decision is not subject to an administrative appeal under this part if it falls into one or more of the following categories:
- (1) An individual permit decision (including a letter of permission or a standard permit with special conditions), where the permit has been accepted and signed by the permittee. By signing the permit, the applicant waives all rights to appeal the terms and conditions of the permit, unless the authorized work has not started in waters of the United States and that issued permit is subsequently modified by the district engineer pursuant to 33 CFR 325.7;
- (2) Any site-specific matter that has been the subject of a final decision of the Federal courts;
- (3) A final Corps decision that has resulted from additional analysis and evaluation, as directed by a final appeal decision;
- (4) A permit denial without prejudice or a declined permit, where the controlling factor cannot be changed by the Corps decision maker (e.g., the requirements of a binding statute, regulation, state Section 401 water quality certification, state coastal zone management disapproval, etc. (See 33 CFR 320.4(j));
- (5) A permit denial case where the applicant has subsequently modified the proposed project, because this would constitute an amended application that would require a new public interest review, rather than an appeal of the existing record and decision;
- (6) Any request for the appeal of an approved JD, a denied permit, or a declined permit where the RFA has not been received by the division engineer within 60 days of the date of the NAP;
- (7) A previously approved JD that has been superceded by another approved JD based on new information or data submitted by the applicant. The new approved JD is an appealable action;
- (8) An approved JD associated with an individual permit where the permit has been accepted and signed by the permittee;
- (9) A preliminary JD; or
- (10) A JD associated with unauthorized activities except as provided in §331.11.

DRY LAND APPROVED JURISDICTIONAL DETERMINATION FORM¹ **U.S. Army Corps of Engineers**

This form should be completed by following the instructions provided in Section IV of the JD Form Instructional Guidebook.

SECTION I: BACKGROUND INFORMATION

- A. REPORT COMPLETION DATE FOR APPROVED JURISDICTIONAL DETERMINATION (JD): February 6, 2018
- B. DISTRICT OFFICE, FILE NAME, AND NUMBER: The Cottages at Port San Luis (SPL-2017-00624-GLH)
- C. PROJECT LOCATION AND BACKGROUND INFORMATION:

State:	: California County/parish/borough: San Luis Obispo City: Avila Beach
Cente	er coordinates of site (lat/long in degree decimal format): Lat. 35.179485 °, Long120.742971 °
	Universal Transverse Mercator:
Name	e of nearest waterbody: Pacific Ocean
Name	e of watershed or Hydrologic Unit Code (HUC): 1806000607 Pismo Creek-Frontal Pacific Ocean
~	Check if map/diagram of review area is available upon request.
	Check if other sites (e.g., offsite mitigation sites, disposal sites, etc) are associated with this action and are recorded on a different JD form.

D. REVIEW PERFORMED FOR SITE EVALUATION (CHECK ALL THAT APPLY):

Office (Desk) Determination. Date: January 10, 2018 Field Determination. Date(s): January 29, 2018

SECTION II: SUMMARY OF FINDINGS

A. RHA SECTION 10 DETERMINATION OF JURISDICTION.

There are no "navigable waters of the U.S." within Rivers and Harbors Act (RHA) jurisdiction (as defined by 33 CFR part 329) in the review

B. CWA SECTION 404 DETERMINATION OF JURISDICTION.

There are no "waters of the U.S." within Clean Water Act (CWA) jurisdiction (as defined by 33 CFR part 328) in the review area.

SEC

SECTION	ON III: DATA SOURCES.
	PORTING DATA. Data reviewed for JD (check all that apply - checked items shall be included in case file and, where checked and
-	uested, appropriately reference sources below):
~	Maps, plans, plots or plat submitted by or on behalf of the applicant/consultant: Jurisdictional Delineation Report dated 08/18/2017.
~	Data sheets prepared/submitted by or on behalf of the applicant/consultant.
	Office concurs with data sheets/delineation report.
	Office does not concur with data sheets/delineation report.
	Data sheets prepared by the Corps: Click here to enter text.
	U.S. Geological Survey Hydrologic Atlas: Click here to enter text.
	USGS NHD data.
	USGS 8 and 12 digit HUC maps.
~	U.S. Geological Survey map(s). Cite scale & quad name: Pismo Beach
	USDA Natural Resources Conservation Service Soil Survey. Citation: Click here to enter text.
~	National wetlands inventory map(s). Cite name: USFWS National Wetland Inventory Map
	State/Local wetland inventory map(s): Click here to enter text.
	FEMA/FIRM maps: Click here to enter text.
	100-year Floodplain Elevation is: Click here to enter text. (National Geodectic Vertical Datum of 1929)
~	Photographs: Aerial (Name & Date): Google Earth, 2017
	or Other (Name & Date): January 29, 2018
	Previous determination(s). File no. and date of response letter: Click here to enter text.
	Applicable/supporting case law: Click here to enter text.
	Applicable/supporting scientific literature: Click here to enter text.
	Other information (please specify): Click here to enter text.

B. REOUIRED ADDITIONAL COMMENTS TO SUPPORT JD. EXPLAIN RATIONALE FOR DETERMINATION THAT THE **REVIEW AREA ONLY INCLUDES DRY LAND:** The AJD review area features a roadside drainage ditch excavated wholly in uplands. The roadside drainage ditch consists of annual grassland upland species and does not carry relatively permanent flow of water. The AJD review area also features two erosional features (e.g. gullies) characterized by low volume, infrequent and short duration flow and lacking Ordinary High Water Mark features. The AJD review area does not consists of features as defined by 33 CFR 328.3(a). In accordance with the Rapanos Guidance, the AJD review area consists strictly of uplands. Consequently, there are no aquatic resources or potential aquatic resources in the AJD review area.

¹ This form is for use only in recording approved JDs involving dry land. It extracts the relevant elements of the longer approved JD form in use since 2007 for aquatic areas and adds no new fields.