LOS OSOS GROUNDWATER BASIN, BASIN MANAGEMENT COMMITTEE

NOTICE OF MEETING

NOTICE IS HEREBY GIVEN that the Los Osos Groundwater Basin, Basin Management Committee Board of Directors will hold a **Board Meeting** at **1:30 P.M.** on **Wednesday, November 15, 2017** at the South Bay Community Center, 2180 Palisades Ave, Los Osos, CA, 93402.

<u>Directors</u>: Agenda items are numbered for identification purposes only and may not necessarily be considered in numerical order.

NOTE: The Basin Management Committee reserves the right to limit each speaker to three (3) minutes per subject or topic. In compliance with the Americans with Disabilities Act, all possible accommodations will be made for individuals with disabilities so they may attend and participate in meetings.

BASIN MANAGEMENT COMMITTEE BOARD OF DIRECTORS AGENDA

- 1. CALL TO ORDER
- 2. PLEDGE OF ALLEGIANCE
- 3. ROLL CALL
- **4. BOARD MEMBER COMMENTS.** Board members may make brief comments, provide project status updates, or communicate with other directors, staff, or the public regarding non-agenda topics.

5. CONSENT AGENDA

The following routine items listed below are scheduled for consideration as a group. Each item is recommended for approval unless noted and may be approved in their entirety by one motion. Any member of the public who wishes to comment on any Consent Agenda item may do so at this time. Consent items generally require no discussion. However, any Director may request that any item be withdrawn from the Consent Agenda and moved to the "Action Items" portion of the Agenda to permit discussion or to change the recommended course of action. The Board may approve the remainder of the Consent Agenda on one motion.

- a. Approval of Minutes from September 20, 2017 Meeting
- b. Approval of Warrants, Budget Update and Invoice Register through October 2017

6. EXECUTIVE DIRECTOR'S REPORT

7. ACTION ITEMS

a. Update on Status of Basin Plan Infrastructure Projects

Recommendation: Receive report and provide input to staff for future action.

b. Water Conservation Program Update

Recommendation: Receive update and provide input to staff for future action.

c. Review and Discussion of Fall 2017 Monitoring Data

Recommendation: Receive report and provide input to staff for future action.

d. Review and Discussion of Recycled Water Management

Recommendation: Receive report and provide input to staff for future action.

8. PUBLIC COMMENTS ON ITEMS NOT APPEARING ON THE AGENDA

The Basin Management Committee will consider public comments on items not appearing on the agenda and within the subject matter jurisdiction of the Basin Management Committee. The Basin Management Committee cannot enter into a detailed discussion or take any action on any items presented during public comments at this time. Such items may only be referred to the Executive Director or other staff for administrative action or scheduled on a subsequent agenda for discussion. Persons wishing to speak on specific agenda items should do so at the time specified for those items. The presiding Chair shall limit public comments to three minutes.

9. ADJOURNMENT

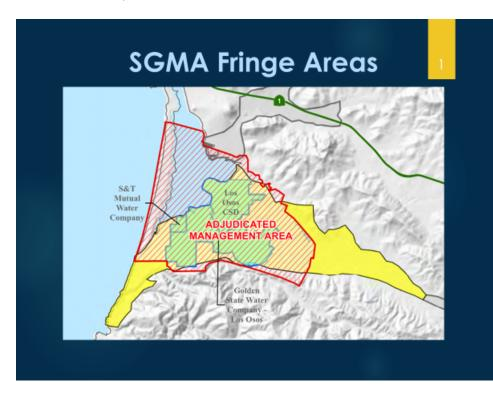
BASIN MANAGEMENT COMMITTEE BOARD OF DIRECTORS

Agenda Item 5a: Minutes of the Meeting of September 20th, 2017

Agenda Item	Discussion or Action
1. CALL TO ORDER 2. PLEDGE OF	Director Ochylski serving as chair called the meeting to order at 1:34 pm and led the Pledge of Allegiance.
ALLIGANCE 3. ROLL CALL	Mr. Miller, acting Clerk, called roll to begin the meeting. Director Zimmer, Alternative Hutchinson, and Chairperson Ochylski present, Director Garfinkel was absent.
4. Board Member Comments	No Comments.
5a. Minutes of the Meeting of September 20 th , 2017	Mr. Miller: There was a correction to the budget update that got posted because there was an invoice that came out after the first publication. We would like to go with the corrected version.
	Director Ochylski: That was forwarded to everyone?
	Mr. Miller: Yes, and posted on the website.
	Director Zimmer: The minutes are good and detailed but are we incurring too much cost to have these minutes recorded?
5b. Approval of Budget update and Invoice Register	Mr. Miller: They are detailed because we only meet twice a month, but it is not a huge cost because it cuts down on my review and prep time.
through June 30,2017	Director Ochylski: It is also helpful for those who have satellite and don't have access to the video.
	Director Ochylski: Let the record show that S&T Alternative Charlie Cote arrived.
	Public Comment No public comment on consent agenda.
	Director Zimmer: Motion to approve consent agenda as it stands. Director Hutchinson: Second, consent agenda.
	Committee Accepted Items 5a and 5b.
	Ayes: Unanimous Nays: None Abstain: None Absent: None

6. Executive Director's Report

Executive Director, Rob Miller, provided a verbal overview of the written content of the Executive Director's report.



Director Alternative Hutchinson: The direction of the Groundwater Sustainability Agency and the Cleath study is to get the State to match their groundwater boundary with the community's boundary. Then additional funds would not be required in the Fringe areas.

Director Alternative Hutchinson: Staff Report shows 282 properties not connected, which includes the low-income properties that are in the County program, funded by the federal government. We are on the verge of getting those connected. Once that happens we will be down below 200 properties. We expect to be above 95% connected before we get too far into the fall. We are working with the water purveyors to deliver recycled water. However, it is taking some time since we have to collect end user and site manager information beforehand.

Questions from the Board

Director Ochylski: You don't have a date for recycled water delivery but is there an expectation?

Director Alternative Hutchinson: It was expected in July of this year, but we are still working on it.

Director Zimmer: Is the discharge to Broderson from March of this year? The report says August.

Mr. Miller: August of last year.

Director Ochylski: Please clarify that in the minutes, because it is not clear.

Director Zimmer: I think we should be looking at the discharge a little bit closer. We know

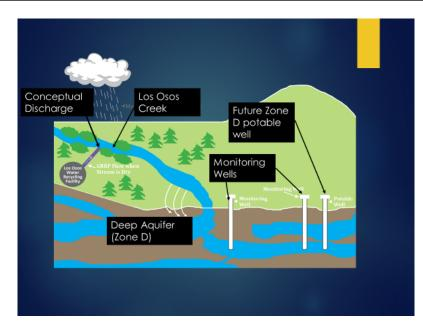
how much is going to the treatment plant, but we should figure out how much is actually
discharging at Broderson. Also, we should see if there is any negative or positive response from Broderson, and is it meeting our expectations? Is there any water currently going to Bay Ridge?
Director Alternative Hutchinson: Potential for discharging at the Bay Ridge leach field is an environment requirement so it is dependent on monitoring in the Willow Creek area. At this point, everything is still going to Broderson. Also, there is currently no response at the Broderson wells.
Director Zimmer: So, all the water is going to Broderson?
Director Alternative Hutchinson: Yes, with exception of the pond evaporation.
Director Ochylski: Is any water going to the agricultural users?
Director Alternative Hutchinson: No, it is only Broderson at this point.
Director Zimmer: Is there any benefit for our group to have this information?
Mr. Miller: I think so, when this data comes out I will report it, usually semiannually.
Public Comment Mr. Best: Regarding Broderson, the treatment plant is only removing things like nitrates and fecal material. It is not taking out salts, CEC's, medications, or paint thinners. This recycled water is being discharged at Broderson and it's streamlining all of those things into the upper aquifer. We risk poisoning the upper aquifer with theses recycled chemicals. What are we doing to reduce this?
Ms. Owen: There is about 400,000 gallons going to Broderson, what is the full amount of processed water? Morro Bay is about to spend money on a treatment plant, I wonder if they would be able to send us their wastewater and reduce everyone's cost. I would like to see if there is a way to work with them and build pipes between cities to reduce costs.
Mr. Margetson: At what point do we take an official stance that recycled water to the dryland farmers is no longer on the table? It is wasted infrastructure and costs that were supported by the residents of this community. The mitigation for these farmers is zero. The goal of this project was to send recycled water to those areas with the highest mitigation factor for seawater intrusion.
Mr. Best: I have a plan that can modify the existing wastewater facility and turn it into a potable water generating facility. It would be solar with no fossil fuel foot print and could handle $1.5 - 2$ acre ft. per day. It could also be completed with grant funding. Selling this potable water back to the community would generate funding through this program.
<u>Response from the BMC</u> Mr. Miller: Regarding the discharge at Broderson, many of our local aquifers are being replenished in the same way as Broderson. Over time there could be more stringent requirements in the future on salts and CEC's. The use of Broderson is addressed in Chapter 9 of the Basin Plan. Essentially that discharge was intended to replenish our upper aquifer. Now that Morro Bay and Cayucos are going in different directions, coupled with 50% capacity, I'd be happy to make that call if needed.

 Director Alternative Hutchinson: Morro Bay has already made that call to us, and we are open to any sort of partnering program that they propose. I heard flows from Morro Bay at times are in excess of 1.0 million gallons? Mr. Miller: That includes Cayucos. Director Alternative Hutchinson: One of the challenges for Morro Bay is that they will want their water back. So, it would get treated, pumped back to them, and they would treat it some more. If Morro Bay wants to partner with los Osos, the option is there and we are willing to see what kind of savings we can get. Mr. Miller: Do you want to touch on the cemetery? Director Alternative Hutchinson: I'm not sure where the cemetery is on the idea of receiving recycled water. There are priorities for recycled water, so we are currently working on those. Director Alternative Cote: To take a step back here, should Rob make the call to Morro Bay or should the County? Director Alternative Hutchinson: The issue with Morro Bay is there are many different ideas on where to go with their wastewater project. We are very open to the idea of a partnership, but we cannot be an influencer. Director Alternative Cote: I think the BMC should make the contact that Mr. Miller had mentioned. Mr. Miller: I'd be happy to do that. That water today from Morro Bay goes to an ocean outfall, but the plan is to reuse it. Mr. Miller: I'd so wanted to address the concept of solar distillation. It's an alternative to reverse esmosis and doesn't create the brine stream. It's an interesting process and Nipomo looked at it a few years back, we can look at those data points for reference. 	
 Director Alternative Hutchinson: One of the challenges for Morro Bay is that they will want their water back. So, it would get treated, pumped back to them, and they would treat it some more. If Morro Bay wants to partner with Los Osos, the option is there and we are willing to see what kind of savings we can get. Mr. Miller: Do you want to touch on the cemetery? Director Alternative Hutchinson: I'm not sure where the cemetery is on the idea of receiving recycled water. There are priorities for recycled water, so we are currently working on those. Director Alternative Cote: To take a step back here, should Rob make the call to Morro Bay or should the County? Director Alternative Hutchinson: The issue with Morro Bay is there are many different ideas on where to go with their wastewater project. We are very open to the idea of a partnership, but we cannot be an influencer. Director Alternative Cote: I think the BMC should make the contact that Mr. Miller had mentioned. Mr. Miller: I'd be happy to do that. That water today from Morro Bay goes to an ocean outfall, but the plan is to reuse it. Mr. Miller: I also wanted to address the concept of solar distillation. It's an alternative to reverse osmosis and doesn't create the brine stream. It's an interesting process and 	open to any sort of partnering program that they propose. I heard flows from Morro Bay
 want their water back. So, it would get treated, pumped back to them, and they would treat it some more. If Morro Bay wants to partner with Los Osos, the option is there and we are willing to see what kind of savings we can get. Mr. Miller: Do you want to touch on the cemetery? Director Alternative Hutchinson: I'm not sure where the cemetery is on the idea of receiving recycled water. There are priorities for recycled water, so we are currently working on those. Director Alternative Cote: To take a step back here, should Rob make the call to Morro Bay or should the County? Director Alternative Hutchinson: The issue with Morro Bay is there are many different ideas on where to go with their wastewater project. We are very open to the idea of a partnership, but we cannot be an influencer. Director Alternative Cote: I think the BMC should make the contact that Mr. Miller had mentioned. Mr. Miller: I'd be happy to do that. That water today from Morro Bay goes to an ocean outfall, but the plan is to reuse it. Mr. Miller: I also wanted to address the concept of solar distillation. It's an alternative to reverse osmosis and doesn't create the brine stream. It's an interesting process and 	Mr. Miller: That includes Cayucos.
 Director Alternative Hutchinson: I'm not sure where the cemetery is on the idea of receiving recycled water. There are priorities for recycled water, so we are currently working on those. Director Alternative Cote: To take a step back here, should Rob make the call to Morro Bay or should the County? Director Alternative Hutchinson: The issue with Morro Bay is there are many different ideas on where to go with their wastewater project. We are very open to the idea of a partnership, but we cannot be an influencer. Director Alternative Cote: I think the BMC should make the contact that Mr. Miller had mentioned. Mr. Miller: I'd be happy to do that. That water today from Morro Bay goes to an ocean outfall, but the plan is to reuse it. Mr. Miller: I also wanted to address the concept of solar distillation. It's an alternative to reverse osmosis and doesn't create the brine stream. It's an interesting process and 	want their water back. So, it would get treated, pumped back to them, and they would treat it some more. If Morro Bay wants to partner with Los Osos, the option is there and
 receiving recycled water. There are priorities for recycled water, so we are currently working on those. Director Alternative Cote: To take a step back here, should Rob make the call to Morro Bay or should the County? Director Alternative Hutchinson: The issue with Morro Bay is there are many different ideas on where to go with their wastewater project. We are very open to the idea of a partnership, but we cannot be an influencer. Director Alternative Cote: I think the BMC should make the contact that Mr. Miller had mentioned. Mr. Miller: I'd be happy to do that. That water today from Morro Bay goes to an ocean outfall, but the plan is to reuse it. Mr. Miller: I also wanted to address the concept of solar distillation. It's an alternative to reverse osmosis and doesn't create the brine stream. It's an interesting process and 	Mr. Miller: Do you want to touch on the cemetery?
 Bay or should the County? Director Alternative Hutchinson: The issue with Morro Bay is there are many different ideas on where to go with their wastewater project. We are very open to the idea of a partnership, but we cannot be an influencer. Director Alternative Cote: I think the BMC should make the contact that Mr. Miller had mentioned. Mr. Miller: I'd be happy to do that. That water today from Morro Bay goes to an ocean outfall, but the plan is to reuse it. Mr. Miller: I also wanted to address the concept of solar distillation. It's an alternative to reverse osmosis and doesn't create the brine stream. It's an interesting process and 	receiving recycled water. There are priorities for recycled water, so we are currently
 ideas on where to go with their wastewater project. We are very open to the idea of a partnership, but we cannot be an influencer. Director Alternative Cote: I think the BMC should make the contact that Mr. Miller had mentioned. Mr. Miller: I'd be happy to do that. That water today from Morro Bay goes to an ocean outfall, but the plan is to reuse it. Mr. Miller: I also wanted to address the concept of solar distillation. It's an alternative to reverse osmosis and doesn't create the brine stream. It's an interesting process and 	
 mentioned. Mr. Miller: I'd be happy to do that. That water today from Morro Bay goes to an ocean outfall, but the plan is to reuse it. Mr. Miller: I also wanted to address the concept of solar distillation. It's an alternative to reverse osmosis and doesn't create the brine stream. It's an interesting process and 	ideas on where to go with their wastewater project. We are very open to the idea of a
outfall, but the plan is to reuse it. Mr. Miller: I also wanted to address the concept of solar distillation. It's an alternative to reverse osmosis and doesn't create the brine stream. It's an interesting process and	
reverse osmosis and doesn't create the brine stream. It's an interesting process and	
	reverse osmosis and doesn't create the brine stream. It's an interesting process and

7a. Update on Status of Basin Plan Infrastructure	Mr. Miller: Gave detailed overview and updates on projects under Programs A & C.
Projects	Public Comment
	No public comment.
	Response from the BMC
	Director Ochylski: The recommended action is to provide input for staff for future action. I am fine with the report the way it is.
7b. Water Conservation Program Update	Mr. Miller: Gave detailed overview on the Water Conservation Program.
	Director Ochylski: The last sentence under the Title 19 status, I am not clear what you're saying there.
	Mr. Miller: Right now, Title 19 is purely on a case-by-case basis. So, if you are looking to get Title 19 certificates, you have to suggest and negotiate quantities and this approach could be formalized in accordance with what we have produced.
	Director Zimmer: Regarding the subcommittee we are going to discuss next meeting, I don't know if it's one of the options we went over, I think Marshall mentioned an evening meeting, or workshop, when we bring it back can we add that as a line item for a possible alternative?
	Mr. Miller: Yes.
	Public Comment
	Mr. Edwards: I am asking the BMC to ask the County to include all the measures you've incorporated for the rebates, into Title 19.
	Ms. Owen: Regarding conservation information, I've heard ads on a radio for other cities directing people to City websites, I think it would be easy for us to piggyback on those same ideas. Do we have a plan to put dye into Broderson disposal, so we can see where the water is going, and how long?
	BMC Comments
	Director Ochylski: I agree with the Title 19 issue that we should refer to the County. I think the idea of having some surety would be helpful.
	Mr. Miller: I can do that with your authorization.

	Director Ochylski: Do you have any comment on the water dye? Mr. Miller: Yes, we sometimes call it a tracer. It is of technical interest to see if there are elements that are in the waste water that would persist as a tracer. Maybe Mr. Hutchinson we can work with your team to see if there are one or two things we can look for in future testing.
7c. Cuesta by the Sea Monitoring Well	Mr. Miller: Provided a verbal overview of the awarded contract to Cleath Harris Geologists for the Design of Cuesta by the Sea Lower Aquifer Monitoring Well. Image: Clear Control of Clear C

	Director Ochylski: Correct, none of us can commit at this time. We will all need to get approval from our boards beforehand.					
	Mr. Miller: Why don't we just say the soft cost for the designing the well for now, bring back bids, and decide how we want to do the ownership.					
	Public Comment					
	No public comment.					
	Director Zimmer: Motion to award the contract for the soft costs and design to Cleath Harris, NTE \$15,000.					
	Director Alternative Cote: I will second that motion.					
	Ayes: Unanimous Nays: None Abstain: None Absent: None					
7d. Creek Discharge Plan	Mr. Miller: Gave a detailed overview of the awarded Creek Discharge Plan Technical					
Technical Memo	Memo.					
	Los Osos Creek Discharge Project					
	 Goal: increase yield to lower aquifer through dry period recharge Reduce cost by maximizing use of soil treatment and natural mixing (diluent) water Consider available recycled water of 500 to 600 AFY based on current flows. Consider ag reservation (10%), Broderson (448 AFY), schools (40 to 50 AFY), and golf (over 45 AFY) Testing and design phase can run concurrently with permitting if desired 					
	Valley Road Discharge Location					



Groundwater Recharge and Replenishment (GRRP) Requirements

- Meet requirements for various dissolved contaminants
- Virus and pathogen reduction beyond tertiary treatment
- Credit available in the soil column: Soil Aquifer Treatment
- Extensive monitoring and regulation required
- Pilot testing and field studies

Table 3 Analytical Cost during GRRP Operation								
		,	umber per yea					
Test	WRF Monitoring Total per Effluent Diluent Wells (2) Year							
Inorganic Chemicals	4	4	8	16	\$650	\$10,40		
Radionuclides	4	4	8	16	\$650	\$10,40		
Organic Chemicals	4	4	8	16	\$1975	\$31,60		
DBPs	4	4	\$400	\$6,40				
Lead and Copper	4	4	8	16	\$42	\$67		
TOC	48			48	\$65	\$3,12		
Total Nitrogen	104			104	\$70	\$7,28		
Total Annual (rounded)						\$70,00		

Effluent Treatment Options

- Membrane and reverse osmosis not currently viable due to brine production (required for direct well injection)
- Granular activated carbon, capital cost of \$1.2M, O&M of \$2,200 per acre-ft
- Biologically active carbon, capital cost of \$3M, O&M of \$200 per acre-ft
- Advanced oxidation, capital cost of \$3.5M, O&M cost of \$400 to \$700

		Recommended Budget					
Task	Planning/ Engineering		Sampling/Lab Costs		Total		
Phase 1							
1. Develop water quality baseline	\$	14,000	\$	41,000	\$	55,000	
2. SAT Evaluation	\$	47,000	\$	25,000	\$	72,000	
Allowance for DDW Review	\$	5,000		•			
Subtotal Phase 1	\$	66,000	\$	66,000	\$	132,000	
Phase 2			×				
3. Hydrogeological Analysis	\$	55,000	\$	32,000	\$	87,000	
 Design/Construct 2 nested monitoring wells 	\$	20,000	\$	100,000	\$	120,000	
5. Source Water Evaluation	\$	10,000		•	\$	10,000	
6. Treatment Evaluation	\$	27,000			\$	27,000	
7. Pilot Studies	\$	15,000	\$	150,000	\$	165,000	
8. Feasibility Report	\$	26,000			\$	26,000	
9. Allowance for DDW Review	\$	15,000			\$	15,000	
Subtotal Phase 2	5	168,000	\$	282,000	\$	450,000	
Total Phase 1 + Phase 2	Ś	234,000	Ś	348,000	Ś	582,000	

Next Steps

- Discuss allocation of effluent given actual volumes
- If creek discharge selected, pursue funding for testing and monitoring wells
- If desired, process land use approvals concurrently to keep options open
- Continue landowner discussions

Director Alternative Cote: This seems expensive compared to other options that we've looked at already. Would this fit into the BMC current project plans, perhaps to be considered after other methods of recharge have proven ineffective?
Mr. Miller: The basin plan does mention creek recharge as a project but doesn't put a number on it because these regulations were in their infancy when we drafted the plan and now they have come to fruition.
Director Alternative Hutchinson: Regarding the MKN report, it's not real clear that they understand those advanced treatment options that create a brine stream are problematic in Los Osos to say the least. As I'm looking at your next steps, I really think the BMC needs to discuss the best use of effluent. When you look at our discharge sites in town, the high priority ones, which are replacing potable water use for irrigation and greenspace, that's less than 100 acre feet. Then it gets substantially less efficient for the remaining 300-400 ft. for what we're doing. I'd be real curious about the return on investment when we're down into those kinds of numbers. If we're talking about getting into the details in the order that we talked about; and at the same time there is an availability of grants to do that first section of work that's in the technical report, I think we should really discuss that over the next couple of meetings.
Director Ochylski: When we get to Table 4& 5 which has the task and costs, the costs and tasks don't seem to correlate and fit with each other. I would like staff or MKN to take a more detailed look at these costs and make sure that they are value engineered to represent true costs.
Mr. Miller: Fair enough.
Director Zimmer: I agree with Director Ochylski, I would like the costs clarified a little better. There is a high benefit but also some risk involved. With so much cost going into this project it would be important to know if this will be a big benefit or an expensive project with not much benefit to offer. With the grant funding, is that something the Morro Bay National Estuary Program would still be participating in or are they done? With regards to protecting existing production wells in that area; is there potential for risk with existing production?
Mr. Miller: Regarding the Morro Bay Estuary Program, as funding is available, and having similar interests such as creek testing, it addresses their mandates as well as ours. As funding allows, some of that they may be willing to participate in because there funding is limited as well.
Public Comment
Mr. Edwards: I would respectfully submit to this committee that this creek discharge project could be one of the single most important basin management efforts you could endeavor upon. I fully endorse the GRRP and its implementation. As Rob mentioned, the creek is connected to our lower basin, in other words D & E sweep up and daylight at the creek bottom. This is how our lower basin is recharged naturally during the wet weather. This should be the highest priority for allocating treated effluent. It beats Broderson since we get water into the lower basin where the intrusion is happening. I urge the committee to process the CDP for this project at the earliest possible time.
Ms. Owen: Regarding Broderson, the water we put into the ground goes into the upper aquifer, and we eventually find it in the monitoring wells. What is the point of putting

water into the upper aquifer? In the long term, we are hoping it goes through the aquitard into the lower aquifer. Is there already seawater intrusion into the lower aquifer? If there is intrusion why would we be trying to get water down there? Are we any closer to getting monitoring on private well use?

Mr. Best: If we are going to put water back into the ground to replenish the aquifer we should be doing it right by making sure the water we are putting back is clean.

Mr. Margetson:

Los Osos Creek Discharge Project

- Goal: increase yield to lower aquifer through dry period recharge
- Reduce cost by maximizing use of soil treatment and natural mixing (diluent) water
- Consider available recycled water of 500 to 600 AFY based on current flows.
- Consider ag reservation (10%), Broderson (448 AFY), schools (40 to 50 AFY), and golf (over 45 AFY)
- Testing and design phase can run concurrently with permitting if desired

Regarding this slide, if you go back to the Coastal Commission and say this Plan now doesn't fit the current flows. We aren't sure of that 10% AG reserve or where it will go. The only chance for it will be through contracts with the dryland farmers since the other farmers don't want that water. This can have an impact on rate payers in the future.

Public comment was very helpful in preparing staff for the next meeting. In response to Ms. Owen, regarding that wedge that comes off of Broderson, is there a portion that ends up going into the seawater intruded lower aquifer; it's an interesting question that I don't immediately have an answer for. That is something we would want to look for, is that spreading to the point where some of that water is simply lost. I also think it is important to monitor all wells and all extractions that happen within the basin.

Director Ochylski: Well monitoring is under the purview of the County and it's a decision that the board would have to make isn't that correct Director Alternative Hutchinson?

Director Alternative Hutchinson: Correct, unless Sacramento decides it for us.

Director Alternative Cote: I have heard Richard's comments many times about the dryland farmer recharge projects and I haven't heard much come back from this Committee to discuss that. I think that at the next meeting it could be a discussion item.

Director Ochylski: What Richard is saying is true, because I was on that technical advisory committee. There was a projection of "x" amount of water being generated, and there had to be silos where that water could be used of disposed of.

Rob: That will be the substance of what we talk about at the next meeting; how do we prioritize this?

Director Zimmer: Could we have staff look at some next steps of funding mechanisms that we could utilize for next steps without incurring a lot of cost at this point.

Mr. Miller: Yes, we have already reached out to some of the grant agencies and are

	beginning that process, so we will bring that back.
8. PUBLIC COMMENTS ON ITEMS NOT APPEARING ON THE AGENDA	Mr. Edwards: I work a lot with both County staff and Coastal Commission staff and for the most part they don't have any understanding of the numbers relative to the basin such as safe yield and demand. Even the Basin Management Plan has outdated numbers. I think it's critically important that we update the County and the State with more updated numbers concerning our basin.
	Ms. Owen: We have no excess water, so we need to start importing water. Instead of paying millions of dollars to import water it would be helpful to import Morro Bay's water if we could work out a deal with their wastewater.
	Mr. Best: We need to focus on growing in a way to benefit the community. We have to make sure we do not poison the aquifers, and make sure we are putting clean water back into the aquifers.
9. ADJOURNMENT	Meeting was adjourned at 3:35 pm. The next meeting will be on November 15 th at the South Bay Community Center in Los Osos at 1:30pm.

то:	Los Osos Basin Management Committee
FROM:	Rob Miller, Interim Executive Director
DATE:	November 15, 2017
SUBJECT:	Item 5b – Approval of Budget Update and Invoice Register through November 15, 2017

Recommendations

Staff recommends that the Committee review and approve the report.

Discussion

Staff has prepared a summary of costs incurred as compared to the adopted budget through November 15, 2017 (see Attachment 1). A running invoice register is also provided as Attachment 2. Staff recommends that the Committee approve the current invoices, outlined in Attachment 3. It should be noted that budget items 5 and 6 can be combined in 2018, since they are essentially a combined effort by Cleath Harris Geologists. The total amount between the two items is approximately \$50,000, which conforms to the approved total budget.

Payment of invoices will continue to be processed through Brownstein Hyatt as noted in previous meetings.

			Costs Incurred Through		Remaining
Item	Description	Budget Amount	December 31	Percent Incurred	Budget
	Monthly meeting administration, including				
1	preparation, staff notes, and attendance	\$50,000	\$34,389.22	68.8%	\$15,611
	Meeting expenses - facility rent (if SBCC needed for				
2	larger venue)	\$1,000	\$600.00	60.0%	\$400
3	Meeting expenses - audio and video services	\$6,000	\$3,750.00	62.5%	\$2,250
4	Legal counsel (special counsel for funding measure)	\$10,000	\$0.00	0.0%	\$10,000
-		645 000	¢24.646.66	164.1% (see staff	¢0.647
5	Semi annual seawater intrusion monitoring	\$15,000	\$24,616.66	note for explanation)	-\$9,617
6	Annual report - not including Year 1 start up costs	\$35,000	\$25,590.00	73.1%	\$9,410
8	Grant writing (outside consultant)	\$12,000	\$1,102.50	9.2%	\$10,898
9	Creek Recharge and Replenishment Studies	\$25,000	\$19,693.08	78.8%	\$5,307
10	Funding measure including Proposition 218 process	\$100,000	\$0.00	0.0%	\$100,000
	Conservation programs (not including member				
11	programs)	\$10,000	\$0.00	0.0%	\$10,000
	Subtotal	\$264,000			\$154,259
	10% Contingency	\$26,400			
	Total	\$290,400	\$109,741.46	37.8%	\$180,659
	LOCSD (38%)	\$110,352			
	GSWC (38%)	\$110,352			
	County of SLO (20%)	\$58,080			
	S&T Mutual (4%)	\$11,616			
Notes					

Attachment 1: Cost Summary (Year to Date) for Calendar Year 2017 (updated through November 15, 2017)

Vendor	Invoice No.	Amount	Month of Service	Description	Budget Item	Previously Approved
Wallace Group	43235	\$6,056.77	Jan-17	BMC admin services	1	х
Wallace Group	43389	\$1,418.50	Feb-17	BMC admin services	1	х
Wallace Group	43548	\$5,000.41	Mar-17	BMC admin services	1	х
Wallace Group	43783	\$1,500.54	Apr-17	BMC admin services	1	x
Wallace Group	43926	\$5,372.38	May-17	BMC admin services	1	х
Wallace Group	44538	\$1,165.65	Aug-17	BMC admin services	1	х
Wallace Group	44161	\$4,415.88	Jun-17	BMC admin services	1	
Wallace Group	44325	\$3,729.18	Jul-17	BMC admin services	1	
Wallace Group	44756	\$3,914.91	Sep-17	BMC admin services	1	
Wallace Group	TBD	\$1,815.00	Oct-17	BMC admin services	1	
South Bay Comm. Center	105	\$120.00	Mar-17	Meeting Expenses-Facility Rent	2	x
South Bay Comm. Center	106	\$120.00	May-17	Meeting Expenses-Facility Rent	2	х
South Bay Comm. Center	108	\$120.00	Jul-17	Meeting Expenses-Facility Rent	2	x
South Bay Comm. Center	109	\$120.00	Jun-17	Meeting Expenses-Facility Rent	2	x
South Bay Comm. Center	110	\$120.00	Sep-17	Meeting Expenses-Facility Rent	2	
AGP	6849	\$675.00	Jan-17	Audio services	3	x
AGP	6912	\$775.00	Mar-17	Video/Audio	3	x
AGP	6981	\$775.00	May-17	Video/Audio	3	x
AGP	7022	\$800.00	Jun-17	Video/Audio	3	x
AGP	7046	\$725.00	Jul-17	Video/Audio	3	x
State Water Resources	RW-1008149	\$837.20	Jan-17	Creek Discharge	9	x
Cleath Harris Geologists	20170302	\$3,196.25	Mar-17	Semi-Annual Seawater Intrusion Monitoring	5	x
Cleath Harris Geologists	20170400	\$7,683.01	Apr-17	Semi-Annual Seawater Intrusion Monitoring	5	x
Cleath Harris Geologists	20170504	\$11,990.00	May-17	Annual Report Preparations	6	х
Cleath Harris Geologists	20170503	\$253.00	May-17	Semi-Annual Seawater Intrusion Monitoring	5	X
Cleath Harris Geologists	20170401	\$8,387.50	Apr-17	Annual Report Preparations	6	х
Cleath Harris Geologists	20170904	\$2,210.00	Sep-17	Semi-Annual Seawater Intrusion Monitoring	5	
Cleath Harris Geologists	20171002	\$11,274.40	Oct-17	Semi-Annual Seawater Intrusion Monitoring	5	
MKN	3548	\$10,197.00	Jul-17	Boundary-Creek Discharge Study	9	х
MKN	3652	\$1,487.50	Aug-17	Boundary-Creek Discharge Study	9	x
MKN	3707	\$7,171.38	Sep-17	Boundary-Creek Discharge Study	9	
Cleath Harris Geologists	20170303	\$5,212,50	Mar-17	Annual Report Preparations	6	v

Attachment 2: Invoice Register for Los Osos BMC for Calendar Year 2017 (through November 15, 2017)

	Cleath Harris Geologists	20170303	\$5,212.50	Mar-17	Annual Report Preparations	6	х
	WSC	2205	\$1,102.50	Apr-17	Grant Writing	8	х
	Total		\$109,741.46				
,		Not yet approved					

ATTACHMENT 3

Current Invoices Subject to Approval for Payment (Warrant List as of November 15, 2017):

Vendor	Invoice #	Date of Services	Amount of Invoice
Wallace Group	44161	Jun-17	\$4,415.88
Wallace Group	44325	Jul-17	\$3,729.18
Wallace Group	44756	Sep-17	\$3,914.91
Wallace Group		Oct-17	\$1,815.00
SBCC	110	Sep-17	\$120.00
Cleath Harris Geologists	20170904	Sep-17	\$2,210.00
Cleath Harris Geologists	20171002	Oct-17	\$11,274.40
MKN	3707	Sep-17	\$7,171.38

TO: Los Osos Basin Management Committee

FROM: Rob Miller, Interim Executive Director

DATE: November 15, 2017

SUBJECT: Item 6 – Executive Director's Report

Recommendations

Staff recommends that the Committee receive and file the report, and provide staff with any direction for future discussions.

Discussion

This report was prepared to summarize administrative matters not covered in other agenda items and also to provide a general update on staff activities.

Funding and Financing Programs to Support Basin Plan Implementation

As indicated in the September meeting the State Board confirmed that sea water intrusion mitigation projects under Program C are eligible for low interest loans, but are not currently eligible for grants under Proposition 1. New wells in the upper and lower aquifer are viewed as aquifer management, not aquifer clean-up as defined by the State, therefore we will need to look for future funding rounds and other opportunities. Staff has engaged in the IRWM process with SLO County for the Los Osos Creek Replenishment and Recharge Project (IRWM Project ID 2017 NT-07).

Status of Zone of Benefit Analysis

Similar to previous updates, no special tax measure is being pursued by staff to fund BMC administrative or capital costs, though some funding has been set aside in the 2017 BMC budget to advance a funding measure if needed. This funding has been allocated to the construction of a Cuesta by the Sea monitoring well for calendar year 2017 as approved in the July 2017 BMC meeting. Staff's current approach to capital projects under the Basin Plan Infrastructure Program is to advance the needed projects through the property acquisition, environmental review, and Coastal Development Permit phases.

<u>Sustainable Groundwater Management Act (SGMA) Compliance and Pending Deadlines</u> As indicated in the July 2017 update, the Plan Area defined in the Los Osos Basin Plan and adopted by the Court is not subject to the requirements of SGMA. However, SGMA is required on the areas outside of the Plan Area, but within the State's designated basin boundary (i.e., "fringe areas"). On April 4, 2017, the County of San Luis Obispo (County) Board of Supervisors became the Groundwater Sustainability Agency (GSA) for the Los Osos Basin "Fringe Areas".

The County is continuing efforts on the basin characterization study of the basin "fringe areas" through its consultant Cleath-Harris Geologists, in preparation for submitting a basin boundary

modification application to the Department of Water Resources in early 2018. Pending County Board action to initiate the basin boundary modification process in early 2018, the County would engage basin users and water purveyors through a community meeting, and seek documentation of support from water purveyors.

Los Osos Wastewater Project Flow and Connection Update

Staff plans to provide periodic updates on the status of connections and flows from the LOWWP. The following is an update on the status:

- As of 11/1/17, 94.5% of the lateral connections have been completed, an increase of 16 connections since last month.
- Of the 237 unconnected properties, 79 are waiting for the County/USDA/LOCSD lowincome grant program to pay for their connection leaving 158 properties that may require enforcement.
- Of the 158 properties, 55 are in the process of connecting (ie: obtained a building permit), 26 have responded to the County's survey giving reasons why they are not connected yet. This leaves 77 properties (1.8% of 4,200 connections) that are the focus of the Code enforcement process. Please see the County staff report regarding enforcement program scheduled for November 7, 2017.
- Influent flows into the treatment facility are peaking at 0.48 mgd.
- Effluent is being discharged to both Broderson and Bayridge leach fields. October's effluent disposal total was 43 AF.
- No recycled water has been delivered to irrigation customers to date, but final negotiations are ongoing.

Monitoring Well Project Update

The Committee approved Cleath-Harris' contract at the September 20, 2017 BMC meeting. Staff is currently working on fine tuning the monitoring well location.

Option to Bring Morro Bay Wastewater to Los Osos WWRF

As directed by the Committee at the previous meeting, an initial discussion was held with the City of Morro Bay's wastewater treatment plan consultant. It was determined that both summer and winter peak day flows at the City of Morro Bay are expected to exceed the available capacity in the Los Osos Wastewater Reclamation Facility, and therefore an expansion would be required to accommodate the higher flows. A number of peak day flows of over 3 mgd have been observed at the existing Morro Bay facility. Additional information on the Morro Bay project can be found here: http://morrobaywrf.com/.

TO: Los Osos Basin Management Committee

FROM: Rob Miller, Interim Executive Director

DATE: November 15, 2017

SUBJECT: Item 7A. – Update on Status of Basin Plan Infrastructure Projects

Recommendations

Receive report and provide input to staff for future action.

Discussion

The Basin Management Plan for the Los Osos Groundwater Basin (Plan) was approved by the Court in October, 2015. The Plan provided a list of projects that comprise the Basin Infrastructure Program (Program) that were put forth to address the following immediate and continuing goals:

Immediate Goals

- 1. Halt or, to the extent possible, reverse seawater intrusion into the Basin.
- 2. Provide sustainable water supplies for existing residential, commercial, community and agricultural development overlying the Basin.

Continuing Goals

- 1. Establish a strategy for maximizing the reasonable and beneficial use of Basin water resources.
- 2. Provide sustainable water supplies for future development within Los Osos, consistent with local land use planning policies.
- 3. Allocate costs equitably among all parties who benefit from the Basin's water resources, assessing special and general benefits.

The Program is divided into four parts, designated Programs A through D. Programs A and B shift groundwater production from the Lower Aquifer to the Upper Aquifer, and Programs C and D shift production within the Lower Aquifer from the Western Area to the Central and Eastern Areas, respectively. Program M was also established in the Basin Management Plan for the development of a Groundwater Monitoring Program (See Chapter 7 of the BMP), and a new lower aquifer monitoring well in the Cuesta by the Sea area was recommended in the 2015 Annual Report. The following Table provides an overview of status of the Projects that are currently moving forward or have been completed.

As indicated in the July 2017 BMC meeting, the LOCSD has implemented new water rates intended to provide net revenue for capital funding over the next three fiscal years as follows:

- FY 17/18: \$500,000
- FY 18/19: \$700,000

• FY 19/20: \$900,000

These rates will be sufficient to fully fund the District's portion of all Program A and C projects, either using debt service or pay-as-you-go. Additional cooperative funding approaches with other BMC members could also be considered for Expansion Well No. 3 or other program elements.

Project Name	Parties	Funding	Capital	Status
	Involved	Status	Cost	
		Progr	1	
Water Systems Interconnection	LOCSD/ GSWC	Fully Funded	Construction Value: \$103,550	Project completed February 2017, with final approval in March 2017
Upper Aquifer Well (8 th Street)	LOCSD	Fully Funded	\$250,000	Well was drilled and cased in December 2016. Budget remaining \$250,000 to equip the well. Design RFP was issued in April, and a consultant was retained in June 2017. Amended design contract to go to LOCSD Board in December. Project to be completed by Summer 2018 or earlier if possible.
South Bay Well Nitrate Removal	LOCSD			Completed
Palisades Well Modifications	LOCSD			Completed
Blending Project (Skyline Well)	GSWC	Fully Funded	Previously funded through rate case	The Rosina Nitrate Unit was brought on-line on October 9, 2017, and it is producing 160 gallons per minute of treated water.
Water Meters	S&T			Completed
		Progr		
LOCSD Wells	LOCSD	Not Funded	BMP: \$2.7 mil	Project not initiated
GSWC Wells	GSWC	Not Funded	BMP: \$3.2 mil	Project not initiated
Community Nitrate Removal Facility	LOCSD/GSWC	Partial	First phase combined with GSWC Program A	GSWC's Program A Blending Project allows for incremental expansion of the nitrate facility and can be considered a first phase in Program B.
		Progr		
Expansion Well No. 1 (Los Olivos)	GSWC	Fully Funded	Previously funded through rate case	Well is now fully operational as of the end of June 2017.

Project Name	Parties	Funding	Capital	Status
	Involved	Status	Cost	
Expansion Well No. 2	GSWC/LOCSD	Cooperative Funding	BMP: \$2.0 mil	Property acquisition phase is on-going through efforts of LOCSD. Three sites are currently being reviewed, and all appear to be viable for new east side lower aquifer wells, Environmental studies were initiated in December 2016 for expansion well #2.
Expansion Well 3 and LOVR	GSWC/LOCSD	Cooperative	BMP:	Property acquisition phase is on-going through
Water Main Upgrade		Funding	\$1.6 mil	efforts of LOCSD.
LOVR Water Main Upgrade	GSWC	May be	BMP:	Project may not be required, depending on the
		deferred	\$1.53 mil	pumping capacity of the drilled Program C wells. It may be deferred to Program D.
S&T/GSWC Interconnection	S&T/	Pending	BMP:	Conceptual design
	GSWC		\$30,000	
		Progr	am M	
New Zone D/E lower aquifer monitoring well in Cuesta by the Sea	All Parties	Funded through BMC Budget	\$100,000	Cleath-Harris scope was approved in September 2017 meeting, and site selection is underway. Bidding for well construction is anticipated in Q1, 2018.

TO:	Los Osos Basin Management Committee
FROM:	Rob Miller, Interim Executive Director
DATE:	November 15, 2017

SUBJECT: Item 7b – Water Conservation Program Update

Recommendations

Received update and provide input to staff for future action.

Discussion

In November 2016, the BMC reviewed and endorsed an Addendum to the Water Conservation Implementation Plan for the Los Osos Wastewater Project. The document can be found at the following web address:

http://slocountywater.org/site/Water%20Resources/LosOsos/pdf/WCIP_Addendum%201_rev.pdf

In June 2017, the County approved a subset of the BMC rebate programs intended for properties connect to the Los Osos Wastewater Project as shown on the attached summary (Exhibit A). Two of the BMC's recommended measures are not included in the staff recommendation. These are the septic tank repurposing program (BMC Outdoor 1) and the Low Impact Development Landscape measure (BMC Outdoor 4). While both measures are reasonable elements of a community water conservation program, they are not recommended for inclusion in the County's efforts because there is no clear nexus between the wastewater project and the reduction of outdoor irrigation using potable water supplies. On June 20, 2017, the County submitted the measures in Exhibit A to the Executive Director of the California Coastal Commission. In August 2017, the Coastal Commission requested clarification, and the County is responding by submitting an updated Recycled Water Management Plan, which staff believes will be submitted prior to the November BMC meeting. County staff anticipates that it will receive notification that the Coastal Commission agrees that the rebate changes are consistent with the requirements of the Coastal Development Permit. The County will begin implementing the rebate changes upon receipt of said notification.

Conservation Outreach

In July 2017, the BMC discussed a number of alternatives for the formation of a subcommittee to discuss outreach efforts for water conservation. A copy of the July staff note is attached for reference. As indicated at the September meeting, staff estimates the cost to be in the range of \$1,400 to \$1,800 per meeting for a Brown Act subcommittee, assuming that the meeting would not be televised and would be held in the LOCSD Board chambers. The BMC currently has an annual budget of \$10,000 per year for water conservation activities. As an alternative, an evening meeting could be scheduled and advertised to gather community input on the public outreach process in a more open format.

Title 19 Status

As described in the March 2017 BMC meeting, Title 19 retrofits are pursued by private parties in order to facilitate development within the community. In recent years, the County has found that minimal retrofit opportunities are available through pre-approved measures with published values for water savings. This situation primarily impacts new development that is either outside of the prohibition zone, or not subject to Special Condition 6 of the Los Osos Wastewater Project's Coast Development Permit. The County currently considers retrofits on a case by case basis, including the installation of high-efficiency clothes washers. Since such retrofits are expected to continue irrespective of rebate funding, the BMC asked staff to continue to communicate with County Planning regarding the inclusion of measures from the Addendum to the Water Conservation Implementation Plan within an updated version of Title 19.

EXHIBIT A

Water Conservatior	Implementation Plan, Los Proposed Rebate Progr changes in italics	-	ject					
Measures Rec	quired for Connection to the	e Wastewater System						
Fixture or Appliance	Existing Fixture Flow Rate	New Fixture Flow Rate Eligible for Rebate	Rebates					
Toilets Residential & Commercial	Greater than 1.6 gpf	1.28 gpf or less	\$250					
Showerheads Residential & Commercial	Greater than 2.0 gpm	\$40						
Faucet Aerators Residential	Greater than 1.5 gpm	1.5 gpm or less	\$5					
Faucet Aerators Commercial	Greater than 0.5 gpm	0.5 gpm	\$5					
Urinals Commercial	Greater than 1.0 gpf	0.5 gpf or less	\$500					
Pre-rinse Spray Valves CommercialGreater than 1.15 gpm1.15 gpm or lessN/								
	ptional Measures Eligible for ne Wastewater System and C		leasures)					
Toilets Residential & Commercial	Equal to 1.6 gpf	1.0 1.28 gpf or less	\$250					
Washers Residential & Commercial	Less than Tier 3, Water Factor 4	Tier 3, Water Factor 4 or Less	\$150 \$450 (1)					
Hot Water Recirc System Residential & Commercial	N/A	N/A	\$350					
Showerheads Residential & Commercial	1.5 gpm or more	Less than 1.5 gpm	\$40					
Complete Gray Water System	N/A	N/A	\$500					
Laundry only Gray Water System	N/A	N/A	\$50					
Recycled Water Irrigation Commercial & Institutional	N/A	N/A	negotiated					
Alternative Measures	1.28 gpf toilet 1.5 gpm showerhead 1.5 gpm faucet aerators	Needs prior approval	\$300					

gpf = gallons per flush gpm = gallons per minute

NOTES: (1) Rebate not retroactive to prior

TO:	Los Osos Basin Management Committee
FROM:	Rob Miller, Interim Executive Director
DATE:	July 14, 2017
SUBJECT:	Item 7b – Options for Formation of a Conservation Subcommittee for Public Outreach

Recommendation:

It is recommended that the Basin Management Committee (Committee) review and consider options for the formation of a Conservation Subcommittee and direct staff to return with a resolution forming an *ad hoc* advisory subcommittee of the Committee composed of two (2) directors whose combined voting percentages total less than fifty percent (50%).

Discussion:

Your Committee has discussed the potential formation of a subcommittee in connection with water conservation efforts within the Los Osos Basin (Basin) (Conservation Subcommittee) on a number of occasions. The purpose of the Conservation Subcommittee would be to advise the Committee on the development of a public outreach plan to increase public awareness of the various existing and proposed conservation programs within the Basin (*e.g.* the water conservation program connected to the Los Osos Wastewater Project and the water conservation program contained within Title 19 of the San Luis Obispo County Code of Ordinances). On June 20, the Board of Supervisors authorized a number of new rebates as a result of previous BMC discussions. A copy of the draft resolution and amended rebate list is attached. At its meeting on March 15, 2017, the Committee requested that legal counsel determine its authority to form a Conservation Subcommittee. Legal counsel for both the County and Golden State Water Company assisted in the preparation of this report.

Authority to Form Subcommittees:

Both the Stipulated Judgment (Section 5.9.8) and the Committee Bylaws (Article 9) permit the Committee to form subcommittees by resolution:

From time to time, the Basin Management Committee may, by resolution, establish one or more subcommittees for such purposes as the Basin Management Committee may designate. Any such subcommittee shall have such scope of authority as the Basin Management Committee may designate in the subcommittee enabling resolution.

Brown Act:

Under the Brown Act (Government Code Section 54950 *et seq.*), a committee or other body of a local agency, whether permanent or temporary, decision making or advisory,

created by resolution or formal action of a legislative body is subject to the Brown Act with the exception of <u>advisory</u> committees (that do not constitute standing committees – *i.e.* committees with continuing subject matter jurisdiction or a meeting scheduled fixed by resolution or formal action of the legislative body) composed <u>solely of the members of</u> <u>the legislative body that are less than a quorum of the legislative body</u> (Government Code Section 54952(b)). In addition, a <u>private</u> committee that receives funds from a local agency and the membership of whose governing body includes a member of the legislative body of the local agency appointed to that governing body as a full voting member is also subject to the Brown Act (Government Code Section 54950(c)(1)(B)).

Formation Options:

Option 1: Ad Hoc Advisory Subcommittee Composed of Less a Quorum of Directors

By resolution, the Committee could form the Conservation Subcommittee as an *ad hoc* advisory committee composed of less than a quorum (*i.e.* two (2)) Directors). Pursuant to both the Stipulated Judgment (Section 5.11.1) and the Committee Bylaws (Article 7.3) a quorum of the Committee is three (3) Directors. Staff recommends this option because it would be the most flexible and efficient provided that the Conservation Committee is established as a temporary *ad hoc* advisory committee for the sole purpose of providing advice to the Committee regarding the public outreach plan. The Conservation Subcommittee would terminate upon the Committee's adoption of the plan.

It is anticipated that the two (2) Conservation Subcommitee members would work closely with staff, as necessary, and conduct one (1) or more public community outreach meetings to solicit and incorporate community member comments. If the Committee selects this option, staff recommends that the Conservation Subcommittee be composed of two (2) Directors whose voting percentages do not exceed 50 percent (50%) (*i.e.* that the Director representing S&T Mutual Water Company be one (1) of the Directors appointed to the Conservation Subcommittee).

Option 2: Brown Act Subcommitee

By resolution, the Committee could form the Conservation Subcommittee as a committee subject to the Brown Act. The advantage to such a Conservation Subcommittee is that the composition of the subcommittee would be less constrained. For example, members of the public could serve directly on the Conservation Subcommittee. Staff does not recommend this option given the Conservation Subcommittee's limited and defined role, the time and expense associated with managing a Brown Act committee and the fact that staff believes that community involvement can be adequately considered through the public community outreach meeting(s) discussed in Option 1 above.

Option 3: No Subcommittee – Direct Staff to Develop the Community Outreach Plan

The Committee could elect not to proceed with the formation of a separate Conservation Subcommittee and instead direct the Executive Director, in coordination with staff from the members, to develop the community outreach plan for consideration by the Committee. As in Option 1, under this option staff could also conduct one (1) or more community outreach meetings to solicit and incorporate community member comments. Although the Executive Director could undertake such a task, staff believes that an option that includes more direct Director involvement is preferable.

Option 4: No Subcommittee – Solicit Input from Existing Community Groups

The Committee could elect not to proceed with the formation of a separate Conservation Subcommittee and instead request that existing community groups provide focused input on the contents of the community outreach plan. For example, the Sierra Club previously provided helpful comments with respect to additional measures to be included with the Water Conservation Implementation Plan and would likely have valuable input with respect to the development of the community outreach plan. Under this option, the Committee would solicit additional focused input from members of the community during upcoming meetings.

Conclusion:

Both Options 1 and 2 require the preparation of a resolution which staff could bring back for your Committee's consideration at the next meeting. For the reasons indicated above, staff recommends Option 1 over Option 2. If your Committee prefers Option 3 or 4, your Committee could direct staff to commence development of the community outreach plan or to solicit input from certain community groups, respectively.

то:	Los Osos Basin Management Committee
FROM:	Rob Miller, Interim Executive Director
DATE:	November 15, 2017
SUBJECT:	Item 7c. Review and Discussion of Fall 2017 Monitoring Data

Recommendations

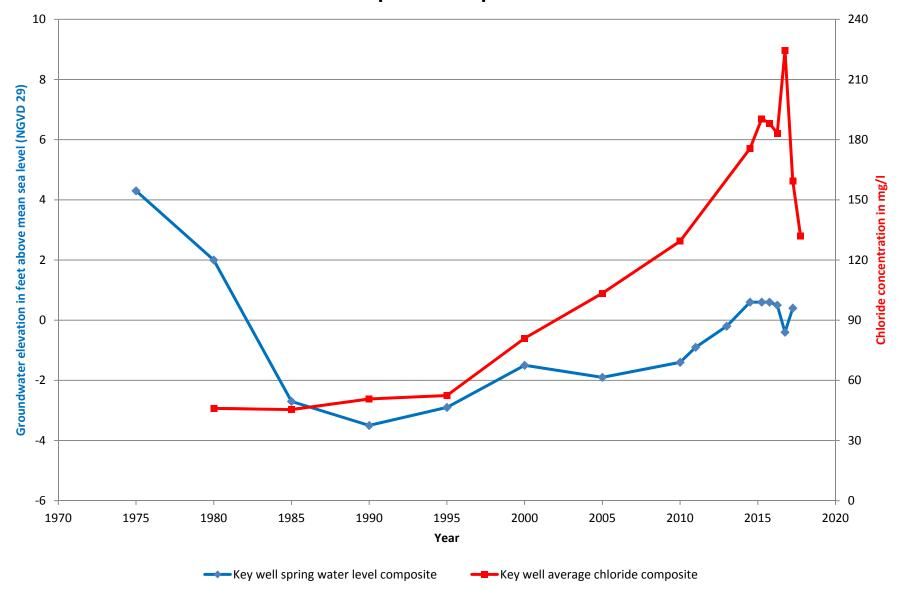
Receive report and provide input to staff for future action.

Discussion

The BMC monitors basin conditions within the lower aquifer in October and April of each year. Data regarding both water levels and water quality was collected in October 2017, and the results of the water quality analysis are attached. As of this writing, the water level data had not yet been compiled and transmitted from County Public Works. The positive data obtained in this sampling event followed an exceptional rainfall year, where approximately 27 inches of rainfall accumulated at the Los Osos landfill gauge, which is 50% more than the average amount. Staff would like to remind the Committee and public that conclusions on the status of seawater intrusion should not be drawn from a single year of monitoring.

DRAFT

Chloride and Water Level Metric Lower Aquifer Composite Values



Station ID	Well Name	Basin Plan	Aquifer	Date	НСОЗ	Total Hardness	Cond	рН	TDS	CI	NO3	SO4	Ca	Mg	К	Na
Station ID		Well ID	Zone		mg/l	mg/l	umhos/ cm		mg/l	mg/l	mg/l	mg/l	Ŭ	mg/l	mg/l	mg/l
30S/10E-11A2	Sand Spit #1	LA2	D	3/14/2005	180			7.3	8900	5400	ND	430		640		1300
	East	27.2		10/21/2015			17700	7.4	13100	6300	ND		1030	990		1560
				2/14/2005	350		1300	8.1	840	77	ND	190		58	6.1	110
				11/20/2009	300		1150	7.5	732	83	ND	190	51	58	4.4	95
				7/24/2014	360	489	1290	7.7	780	105	ND	212	69	77	5	
	MBO5 DWR		_	4/22/2015	360	475	1290	7.8	810	112	ND	189	65	76	5	
30S/10E-12J1	Obs.	LA11	E	10/1/2015			1280	7.3	840	117	ND	188	68	77	4	
	0.001			4/20/2016	330		1370	n/a	840	151	ND	193	73	40	5	
				10/10/2016	350		1370	7.1	930	173	ND	189	69	79	4	81
				4/11/2017	350	541	1380	7.5	880	167	ND	186	75	86	4	81
				10/4/2017	300	543	1370	7	850	162	ND	191	76	86	5	
				12/20/2004	72	230	720	7.1	410	150	7	14	38	33	1.4	29
				1/14/2010	35		778	6	435	200	7.1	13	41	38	1.5	
				7/24/2014	80		1200	7.3	910	303	7.6	16	67	61	2	39
	GSWC		D	4/22/2015			1230	7.1	750	331	8.3	20	69	63	2	39
30S/10E-13J1*	Rosina	LA10		10/5/2015			1280	7	950	329	7.3	19	74	67	2	41
				4/26/2016			1170	7.1	840	299	8	18	66	60	2	37
				10/12/2016			1430			389	8		82	74	2	
				4/10/2017	80		957	6.9	720	231	11.7	14.7	52	48	2	35
				10/12/2017	80		702	6.9	510	164	15	12.5	39	36	2	33
				11/22/2004	51	810	2900	7.3	1500	810	2.4	140	60	-	4.7	210
				12/9/2009	55		3740	7.1	2170	1100	2.2	220	160	160	4.8	
				8/4/2014	60		3340	7.1	2450	990	2.5	178		113	5	
				4/21/2015			3430	7.3	1930	950	2.5	178	117	113	5	
30S/10E-13M2	Howard East	t LA31	C,D	10/6/2015			3370	7.1	2140	960	2.4	185	115	114	5	-
				4/20/2016		726	3520	7.2	2190	941	3.1	179	113	108	5	
				10/19/2016		722	3420	7.4	2190	943	2.8	182	113	107	4	
				4/17/2017	60		3380	6.8	2060	907	2.6	178		109	4	413
				10/5/2017	60	738	3350	7.5	2190	960	3.1	160	116	109	5	411

Station ID	Well Name	Basin Plan	Aquifer	Date	HCO3	Total Hardness	Cond	pН	TDS	CI	NO3	SO4	Са	Mg	к	Na
Station ID	weil Name	Well ID	Zone	ione Date		mg/l	umhos/ cm		mg/l							
				11/23/2004	42	80				67	26	9.2	13			38
				11/19/2009	41	89	386	6.8	267	73	27	11	15	13	1.4	
				7/24/2014	50	100			270	76		10	17	14		
				4/21/2015		98	445	6.9	280	77	33.9	11	16			
30S/10E-13N	S&T #5	LA8	D	10/6/2015		98	422	7.2	310	75	30	10	16			38
				4/20/2016		97.5	446	7		76	32	12	16			
				10/13/2016		104	470			79		12	17	15		40
				4/11/2017	50	100	434	7.4	270		32.4	12.4	17	14		••
				10/2/2017	30	95	438		290	78	33.5	13.2	15			36
30S/10E-14B2**	Sand Spit #3	LA3	D	3/15/2005	100	3600					ND	960			1	
000/102 1102	Deep	2,10	D	10/21/2015	ND	7140		11			ND	530		20		
				12/20/2004	64	130	610			110	-	19	22	19	_	
				11/20/2009	60	150		7.1	347	130		22	23	22		
				7/24/2014	40	69	339	7.6		46	37	6		10		32
	GSWC		D	4/22/2015		117	530		320	95		16				
30S/10E-24C1	Cabrillo	LA9		10/5/2015		75	349		270	50	33.4	7	12	11		
	Oublind			4/26/2016		115	499	7	300	90	24.6	16	18			
				10/12/2016		111	506		320	93	24.4	15.1	18			
				4/10/2017	70	111	490			89	25.1	15.9	18			
				10/12/2017	70	117	484	7	270	89	26.7	16.3	19			
				11/18/2004	250	270	790	7.5	410		ND	39	44	40		
				11/19/2009	220	290	782	7.4	465	92	ND	46	46	42		
				7/23/2014	290	303	876	7.6	460	91	ND	43	49	44		
	LOCSD 8th		D	4/21/2015		305	897	7.7	500	101	ND	55	48	45		
30S/11E-7Q3	St.	LA12		10/6/2015	280	298	828	7.4	490	91	ND	46	47	44		
				4/20/2016	190	307	907	7.7	520	91	ND	49	49			
				10/11/2016	280	278	827	4.9	490	93	ND	46.2	44	41	2	
				4/10/2017	300	294	839	7.3	480	91	ND	49.5	47	43		
				10/4/2017	220	305	826	6.5	470	92	ND	45	48	45	2	56

Station ID	Well Name	Basin Plan	Aquifer	Date	нсоз	Total Hardness	Cond	рН	TDS	CI	NO3	SO4	Ca	Mg	к	Na
Station ID	Weil Name	Well ID	Zone	Dale	mg/l	mg/l	umhos/ cm		mg/l							
				1/14/2005	150	150	440	7.5	290	34	9.7	11	24	22	1.4	28
				11/20/2009	120	160		7.3	255	42	19	12	25	23	1.3	29
				7/23/2014	150	166	500	7.6	270	43	28	10	27	24	2	28
	So. Bay Obs.			4/21/2015	150	157	481	7.6	270	49	31.4	13	25	23	1	28
30S/11E-17E8	Middle	LA22	D	10/1/2015	120	164	475	7.4	290	44	29.2	10	26	24	1	28
	Midule			4/19/2016	150	164	476	6.9	290	45	30.5	12	26	24	1	29
				10/13/2016	140	161	521	7.3	290	46	30.6	11.9	25	24	1	29
				4/13/2017	150	164	466	7.3	300	46	29.7	13.2	26	24	1	29
				10/11/2017	150	168	476	7.7	260	47	32	14	26	25	1	29
				Jan 2003	250		510	7.1	290	37	ND	21	41	25	1.3	35
				11/20/2009	230	220	638	7.3	357	41	2.4	30	35	33	1.7	37
				7/24/2014	280	232	646	7.7	370	37	2.3	24	37	34	2	41
				4/22/2015	290	234	653	7.4	360	43	2.5	27	36	35	2	42
30S/11E-17N10	GSWC So.	LA20	C,D,E	10/5/2015	280	227	614	7.2	370	38	2.4	23	35	34	2	41
	Bay #1			4/26/2016	230	227	629	7.1	360	39	2.6	27	35	34	2	40
				10/12/2016	290	221	631	7	370	40	2.5	25.2	34	33	2	40
				4/10/2017	280	227	624	7.2	380	39	2.7	26.7	35	34	2	40
				10/12/2017	260	240	583	6.6	320	41	2.9	27.9	37	36	2	43
				1/19/2005	260	290	650	7.5	370	33	ND	38	62	33	2.5	28
				11/20/2009	230	220	620	7.5	378	32	ND	40	51	24	1.8	23
				7/24/2014	290	271	647	7.5	380	28	ND	34	56	32	2	27
				4/21/2015	290	265	634	7.7	400	33	ND	39	55	31	2	27
30S/11E-18K8 [10th St. Obs. East (Deep)		LA18	E	10/19/2015	230	256	621	7.3	370	29	ND	33	53	30	2	26
	East (Deep)			4/20/2016	190	265	700	7.5	390	31	ND	38	55	31	2	26
				10/18/2016	290	256	615	6.8	370	31	ND	35.9	53	30		26
				4/12/2017	290	274	616	7.5	450	31	ND	38	57	32	2	27
				10/9/2017	220	271	619		350	30	ND	35.5	56	32	2	27

Station ID	Well Name	Basin Plan Well ID	Aquifer Zone	Date	HCO3	Total Hardness	Cond	pН	TDS	CI	NO3	SO4	Ca	Mg	К	Na
					mg/l	mg/l	umhos/ cm		mg/l							
30S/11E-18K9	LOCSD 10th St.	LA32	C,D	May 2002	250		550	6.9	320	37	1	26	31	32		39
				11/20/2009	180	160	539	7.2	307	36	4.6	27	27	24	1.3	
				7/23/2014	220	190	546	7.7	300		4.3	20	30	28	1	35
				4/21/2015	190	108	504	7.6	270	38	7	20	17	16	1	27
				10/6/2015	50	62	248	7.2	190	31	26.2	3	10	9	ND	
				4/20/2016			382	7.5	220	32	14.6		19			27
				10/11/2016	200	168	511	6.6	270			21.5	26			34
				4/10/2017	190			7.3	270	35	8.4		24	23		31
				10/9/2017	200				270	36	6.3		26	25		33
30S/11E-18L2***	LOCSD Palisades	LA15	D,E	11/18/2004	220		880	7.3	420	120			54	48		
			D,E	11/19/2009	200			7.2	890	360			94	86		44
			D	7/23/2014	250	293	783	7.8	390	90	1.8	26	48	42	2	
			D	4/29/2015	80	78	348	7.4	230	43	22	10	13	11	ND	30
			D D	10/28/2015	230	288	782	7.4	420	104	2.8	29	46		ND	36
				4/27/2016	230	264	796	7.3	450	93	4.1	28	43	38	2	43
			D	10/11/2016			694	7	380	91	7.3	25.5	36			35
			D	10/5/2017	180	306	768	7.6	400	102	3.3	27	50	44	2	40

ND = Not Detected

Chloride Metric Wells in Green (13J1 weighted x2); current chloride concentrations in red

*Chloride concentrations at 13J1 have varied seasonally by 100+ mg/l, and are affected by well production, so fluctuations are expected.

***Water from 18L2 affected by borehole leakage/upper aquifer influence when inactive

Constituent	Description	Practical Quantitation Limit*					
HCO3	Bicarbonate Alkalinity in mg/L CaCO3	10.0					
Total Hardness	Total Hardness in mg/L CaCO3						
Cond	Electrical Conductance in µmhos/cm	1.0					
рН	pH in pH units						
TDS	Total Dissolved Solids in mg/L	20.0					
CI	Chloride concentration in mg/L	1.0					
NO3	Nitrate concentration in mg/L	0.5					
SO4	Sulfate concentration in mg/L	2.0					
Ca	Calcium concentration in mg/L	1.0					
Mg	Magnesium concentration in mg/L	1.0					
K	Potassium concentration in mg/L	1.0					
Na	Sodium concentration in mg/L	1.0					

Water Quality Table Legend and Detection Limits

*where dilution not required

TO: Los Osos Basin Management Committee

FROM: Rob Miller, Interim Executive Director

DATE: November 15, 2017

SUBJECT: Item 7d. Review and Discussion of Recycled Water Management

Recommendations

Receive report and provide input to staff for future action.

Discussion

In September 2017 the BMC received a draft report on the estimate cost and process for accomplishing the Los Osos Creek Replenishment and Recharge Project. The next step that was discussed is the prudent allocation of limited recycled water volumes to combat seawater intrusion. Staff will provide a brief presentation during the meeting to summarize historical information, and then receive Committee input to inform future budgets and strategy. The information below provides historical context on the topic of recycled water management, including the following:

- 2010 Coastal Development Permit for the Los Osos Wastewater Project, which set initial standard and expectations for recycled water volumes and management.
- 2012 Recycled Water Management Plan, which refined the volumes and informed the Basin Plan (Chapter 9)
- 2015 Creek Discharge Memo and subsequent studies
- 2017 Flow data from the Wastewater Reclamation Facility (WWRF).

Coastal Development Permit Requirements

The California Coastal Commission issued a Coastal Development Permit for the Los Osos Wastewater Project on September 7, 2010, to the County of San Luis Obispo. The Permit included the following requirements for Recycled Water Management:

- Prepare a Recycled Water Management Plan prior to construction
- Disposal shall be prioritized to reduce seawater intrusion and return/retain water to/in the Los Osos groundwater basin. Highest priority shall be given to replacing potable water uses with tertiary treated effluent consistent with Water Code Section 13550.
- Broderson leach field not to exceed 448 AFY on an an average annual basis
- Bayridge leach field to receive approximately 33 AFY or the amount shown to be necessary for maintaining Willow Creek and downstream resources. Condition 97 requires an environmental reservation of 10% of the total volume of treated effluent.
- Urban re-use within the urban reserve line shall be provided, including schools
- Agricultural re-use overlying the Los Osos Groundwater Basin shall not be less than 10% of the total treated effluent.

It should be noted that given the lower volumes currently reaching the WWRF, amendments to the CDP may be warranted to maximize basin benefits.

Recycled Water Management Plan

In May 2012, the County approved the Recycled Water Management Plan (RWMP). The RWMP was prepared in coordination with the overall Basin Plan and was a requirement of Special Condition No. 5 of the Coastal Development Permit (CDP). The purpose of the RWMP was to identify the quantity of recycled water available at start-up and at build-out. In addition, the RWMP outlined the intended uses.

Estimated quantities at the time of the development of the RWMP are as follows:

- With water conservation, the projected indoor water use was estimated to be <u>0.7 mgd</u> (748 AFY) with all developed properties connected.
- At full build-out, the indoor water use within the Service Area was estimated to be less than <u>1.0 mgd (1,120 AFY)</u>.

Disposal volumes included:

- Broderson up to 448 AFY
- Bayridge Estates Leach Fields up to 33 AFY
- Offset largest consumers of potable irrigation water (schools) up to 56 AFY (total for all 4 schools)
- Offset community park up to 2 AFY
- Sea Pines Golf Course up to 40 AFY
- Cemetery up to 50 AFY
- Agriculture Irrigation of remaining available effluent

Creek Discharge Memorandum

In May 2015, Cleath-Harris Geologists, Inc. prepared a technical memorandum, Recycled Water Discharges to the Los Osos Creek that characterized the interaction between the Los Osos Creek and the underlying groundwater basin. The memorandum evaluated the discharge to the Los Osos Creek versus Broderson discharge and agriculture reuse. The conclusions stated that the greatest potential benefit to purveyor wells would occur when moving water from new crop agricultural reuse to creek discharge.

Current Conditions

As of November 1, 2017, 94.5% of the lateral connections have been tied over to the wastewater project. Water conservation efforts and drought restrictions over the past five years have resulted in significantly lower flows than what was anticipated in 2012. The October 2017 flows to the wastewater treatment plant were 43 AF or 1.39 AF per day, which equates to 506 AFY. It is anticipated that wastewater flows will vary throughout the year and an additional 5% of the system still needs to connect to the wastewater treatment plant. Therefore, it is estimated that the average annual volume will be between 500 and 550 AFY.

Committee Discussion Topics

Staff recommends that the Committee engage in the following topics during the meeting:

- 1. Establish priority order for recycled water options.
- 2. Discuss status and timing of agricultural contracts that have been executed, given limited volumes of recycled water that are available.
- 3. Discuss the benefits of the Los Osos Creek Replenishment and Recharge Project, particularly during prolonged periods of drought. Clarify next steps.
- 4. Briefly discuss methods of enhancing recycled water volumes. Other communities have recaptured storm water where collection capacity exists.
- 5. Discuss metrics and monitoring for assessing the effectiveness of the Broderson disposal site.
- 6. Discuss the impact of the 10% CDP reservations for agriculture and environmental needs.